First published in the Government Gazette, Electronic Edition, on 30 January 2024 at 5 pm.

No. S 48

INFRASTRUCTURE PROTECTION ACT 2017

INFRASTRUCTURE PROTECTION (PROTECTED PLACES) (NO. 5) ORDER 2024

ARRANGEMENT OF PARAGRAPHS

Paragraph

- 1. Citation and commencement
- 2. Premises declared to be protected places
- 3. Revocations
 The Schedule

In exercise of the powers conferred by sections 14(1) and 19(1) of the Infrastructure Protection Act 2017, the Minister for Home Affairs makes the following Order:

Citation and commencement

1. This Order is the Infrastructure Protection (Protected Places) (No. 5) Order 2024 and comes into operation on 31 January 2024.

Premises declared to be protected places

2. The premises described in the second column of the Schedule are declared to be protected places for the purposes of the Act, and the person specified in the first column of that Schedule is designated as the authority of the corresponding protected place.

Revocations

- **3.**—(1) Revoke the Protected Places (No. 6) Order 2004 (G.N. No. S 468/2004).
- (2) In the Protected Places (No. 8) Order 2012 (G.N. No. S 453/2012), in the Schedule, delete item (12).
- (3) In the Protected Places (No. 5) Order 2013 (G.N. No. S 306/2013), in the Schedule, delete items (19) and (20).
- (4) In the Protected Places (No. 6) Order 2013 (G.N. No. S 307/2013), in the Schedule, delete items (16), (17) and (18).
- (5) In the Protected Places (No. 6) Order 2014 (G.N. No. S 532/2014), in the Schedule, delete items (2), (3) and (6).
- (6) In the Protected Places (No. 11) Order 2014 (G.N. No. S 636/2014), in the Schedule, delete item (2).

THE SCHEDULE

Paragraph 2

First column

Second column

The Authority

Protected Place

1. Chief Executive Officer, SP PowerGrid Ltd

TAMPINES AVENUE 10 SUBSTATION

All that area comprised in part of Lot 02367K in Mukim No. 29 occupied by "TAMPINES AVENUE 10 SUBSTATION" containing an area of about 3795.5 square metres and bounded approximately as follows:

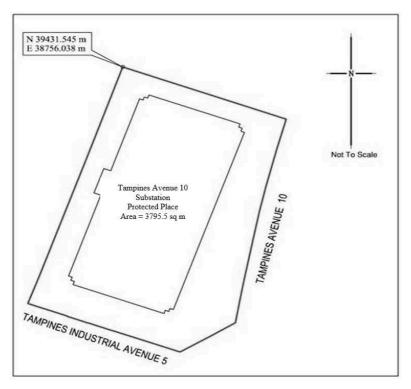
Commencing at a point 39431.545 metres North and 38756.038 metres East of the Singapore Land Authority SVY 21 Datum, the boundaries run along successive lines of coordinates approximately as follows:

Northing	Easting
39431.545	38756.038
39415.734	38800.156
39407.248	38797.771
39402.481	38796.517
39395.313	38794.683
39388.080	38792.986
39378.344	38791.032
39366.153	38788.619
39361.368	38787.726
39354.100	38786.443
39350.289	38780.132
39345.255	38771.538
39351.658	38753.443
39351.853	38752.775
39353.999	38746.865
39354.027	38746.788

THE SCHEDULE — continued

First column	Second column	
The Authority	Protecte	d Place
	39353.960	38746.764
	39356.027	38741.047
	39356.124	38741.081
	39356.137	38741.047
	39359.912	38730.437
	39368.390	38733.609
	39405.999	38747.059
	39431.545	38756.038

The boundaries of "TAMPINES AVENUE 10 SUBSTATION" are more particularly delineated in the Survey Plan set out below.



First column

Second column

The Authority

Protected Place

2. Chief Executive Officer, SP PowerGrid Ltd

TAMPINES LOGISPARK SUBSTATION

All that area comprised in Lot 00782W in Mukim No. 30 occupied by "TAMPINES LOGISPARK SUBSTATION" containing an area of about 2777.1 square metres and bounded approximately as follows:

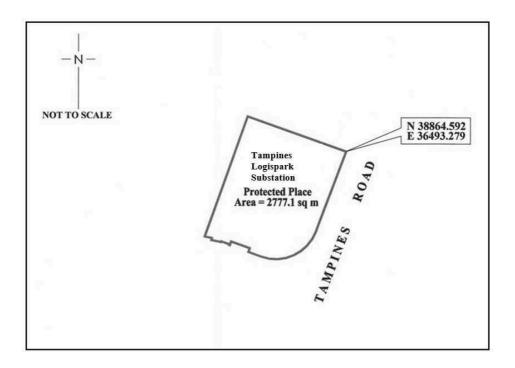
Commencing at a point 38864.592 metres North and 36493.279 metres East of the Singapore Land Authority SVY 21 Datum, the boundaries run along successive lines of coordinates approximately as follows:

Northing	Easting
38864.592	36493.279
38848.194	36487.121
38837.242	36482.983
38829.404	36480.074
38827.049	36479.184
38823.577	36477.472
38820.501	36475.124
38817.934	36472.226
38815.973	36468.889
38814.692	36465.236
38814.139	36461.405
38814.334	36457.539
38815.270	36453.783
38817.444	36447.762
38819.210	36448.364
38822.334	36439.608
38820.571	36439.003

THE SCHEDULE — continued

First column	Second column	
The Authority	Protecte	d Place
	38820.643	36438.783
	38821.008	36438.900
	38822.370	36435.125
	38822.045	36435.019
	38822.946	36430.419
	38823.979	36430.643
	38824.631	36427.349
	38880.942	36447.280

The boundaries of "TAMPINES LOGISPARK SUBSTATION" are more particularly delineated in the Survey Plan set out below.



First column

Second column

The Authority

Protected Place

3. Chief Executive Officer, SP PowerGrid Ltd

TAMPINES NEW TOWN SUBSTATION

All that area comprised in part of Lot 07019T in Mukim No. 28 occupied by "TAMPINES NEW TOWN SUBSTATION" containing an area of about 4707.1 square metres and bounded approximately as follows:

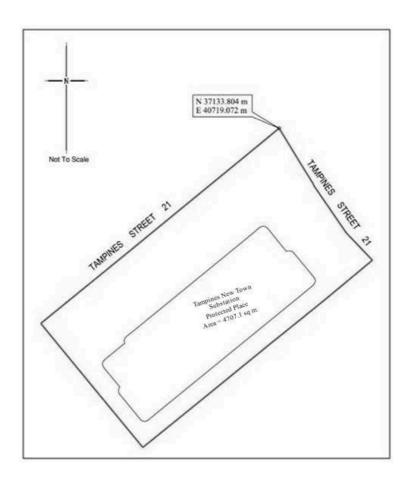
Commencing at a point 37133.804 metres North and 40719.072 metres East of the Singapore Land Authority SVY 21 Datum, the boundaries run along successive lines of coordinates approximately as follows:

Northing	Easting
37133.804	40719.072
37121.850	40726.333
37121.653	40726.451
37116.250	40729.825
37115.970	40729.845
37101.139	40739.986
37092.459	40748.223
37080.357	40733.728
37065.901	40715.853
37048.815	40694.983
37033.906	40676.622
37034.109	40676.283
37052.564	40661.084
37072.480	40644.802
37072.747	40644.763

THE SCHEDULE — continued

First column	Second column		
The Authority	Protected	Protected Place	
	37082.184	40656.276	
	37093.478	40670.114	
	37128.066	40712.157	

The boundaries of "TAMPINES NEW TOWN SUBSTATION" are more particularly delineated in the Survey Plan set out below.



First column

Second column

The Authority

Protected Place

4. Chief Executive Officer, SP PowerGrid Ltd

TAMPINES WAFER SUBSTATION

All that area comprised in part of Lot 01939T in Mukim No. 29 occupied by "TAMPINES WAFER SUBSTATION" containing an area of about 7681.3 square metres and bounded approximately as follows:

Commencing at a point 38,698.5 metres North and 38,428.5 metres East of the Singapore Land Authority origin of coordinates (30,000 metres North and 30,000 metres East), the boundaries run along successive lines of bearings and distances approximately as follows:

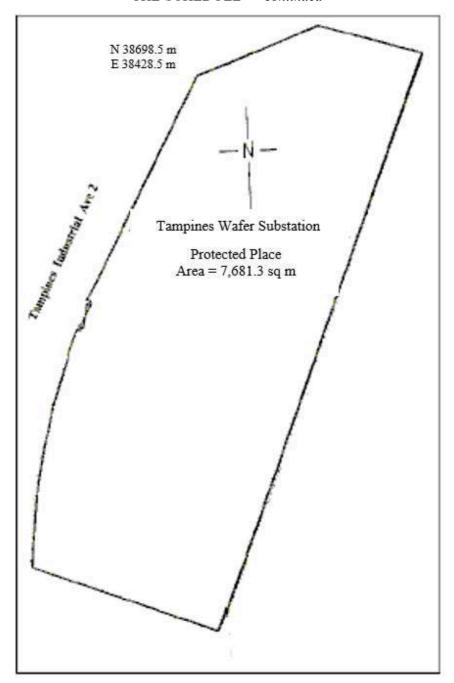
Bearing	Distance in metres
69° 49'	11.8 (along fence)
109° 53'	6.8
107° 11'	19.9
201° 55'	9.7
201° 54'	17.7
201° 51'	26.5
201° 58'	41.6
201° 55'	33.2
201° 47'	21.0
291° 58'	19.9
291° 54'	28.6
5° 33'	4.8
7° 08'	6.6
8° 50'	6.6
10° 51'	6.6

THE SCHEDULE — continued

First column	Second column		
The Authority	Protec	eted Place	
	12° 42'	6.6	
	15° 10'	6.5	
	17° 21'	6.6	
	19° 40'	8.9	
	291° 22'	0.1 (along wall)	
	22° 34'	5.5	
	110° 33'	0.8	
	21° 31'	7.9 (across gate)	
	291° 44'	0.9 (along wall)	
	29° 44'	5.4	
	28° 18'	26.6 (along fence)	
	28° 26'	28.8	

The boundaries of "TAMPINES WAFER SUBSTATION" are more particularly delineated in the Survey Plan set out below.

THE SCHEDULE — continued



First column

Second column

The Authority

Protected Place

5. Chief Executive Officer, SP PowerGrid Ltd

TANJONG RHU SUBSTATION

All that area comprised in part of Lot 05092C in Mukim No. 25 occupied by "TANJONG RHU SUBSTATION" containing an area of about 2672.9 square metres and bounded approximately as follows:

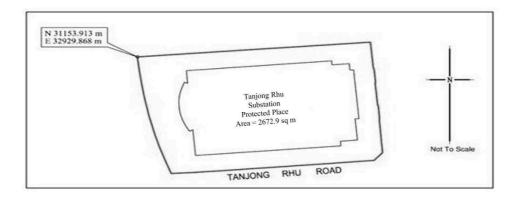
Commencing at a point 31153.913 metres North and 32929.868 metres East of the Singapore Land Authority SVY 21 Datum, the boundaries run along successive lines of coordinates approximately as follows:

Northing	Easting
31153.913	32929.868
31149.611	32930.328
31144.895	32930.976
31140.179	32931.698
31133.160	32933.081
31126.219	32934.796
31121.647	32936.150
31117.127	32937.676
31112.561	32939.331
31113.001	32946.645
31113.557	32953.744
31114.967	32970.288
31115.989	32982.124
31117.222	32996.202
31119.943	32998.560
31131.882	32997.620
31131.887	32997.766

THE SCHEDULE — continued

First column	Second column	
The Authority	Protecte	d Place
	31136.813	32997.366
	31136.831	32997.364
	31136.816	32997.189
	31144.799	32996.479
	31144.813	32996.636
	31149.830	32996.167
	31149.816	32996.003
	31149.825	32996.003
	31159.136	32995.174
	31157.844	32978.739
	31156.537	32961.966
	31155.178	32945.275

The boundaries of "TANJONG RHU SUBSTATION" are more particularly delineated in the Survey Plan set out below.



First column

Second column

The Authority

Protected Place

6. Chief Executive Officer, SP PowerGrid Ltd

TELOK BLANGAH SUBSTATION

All that area comprised in part of Lot 03014A in Mukim No. 1 occupied by "TELOK BLANGAH SUBSTATION" containing an area of about 2405.5 square metres and bounded approximately as follows:

Commencing at a point 28376.937 metres North and 24735.398 metres East of the Singapore Land Authority SVY 21 Datum, the boundaries run along successive lines of coordinates approximately as follows:

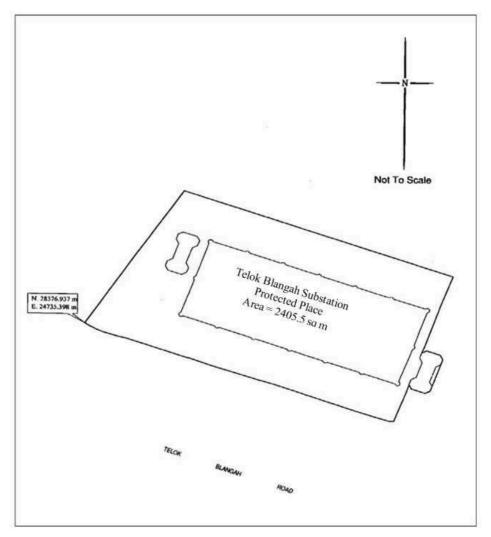
Northing	Easting
28376.937	24735.398
28393.449	24745.996
28408.371	24755.840
28408.353	24756.067
28388.892	24812.135
28388.233	24811.921
28382.192	24809.777
28377.930	24808.309
28372.037	24806.311
28370.824	24805.833
28371.307	24806.843
28370.286	24809.741
28369.254	24810.230
28361.751	24807.608
28361.269	24806.574
28362.277	24803.681
28363.203	24803.230

THE SCHEDULE — continued

First column	Second column	
The Authority	Protecte	d Place
	28361.236	24802.580
	28355.431	24800.456
	28354.504	24800.135
	28354.567	24798.979
	28356.945	24791.784
	28362.940	24775.112
	28364.238	24771.006
	28367.276	24762.039
	28369.018	24757.244

The boundaries of "TELOK BLANGAH SUBSTATION" are more particularly delineated in the Survey Plan set out below.

THE SCHEDULE — continued



First column

Second column

The Authority

Protected Place

7. Chief Executive Officer, SP PowerGrid Ltd

TEMBUSU CRESCENT SUBSTATION

All that area comprised in Lot 01114N in Mukim No. 34 occupied by "TEMBUSU CRESCENT SUBSTATION" containing an area of about 3081.2 square metres and bounded approximately as follows:

Commencing at a point 28811.185 metres North and 10603.320 metres East of the Singapore Land Authority SVY 21 Datum, the boundaries run along successive lines of coordinates approximately as follows:

Northing	Easting
28811.185	10603.320
28758.848	10641.015
28744.496	10621.087
28731.899	10603.641
28739.412	10598.204
28762.196	10578.147
28768.738	10573.391
28769.336	10574.239
28772.953	10571.644
28772.431	10570.911
28772.667	10570.752
28773.270	10571.600
28778.129	10568.086
28777.419	10567.145
28782.484	10563.472

to the point of commencement.

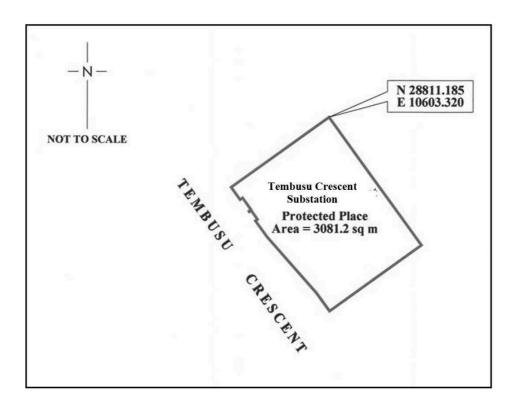
First column

Second column

The Authority

Protected Place

The boundaries of "TEMBUSU CRESCENT SUBSTATION" are more particularly delineated in the Survey Plan set out below.



First column

Second column

The Authority

Protected Place

8. Chief Executive Officer, SP PowerGrid Ltd

TEMBUSU SUBSTATION

All that area comprised in Lot 02878X in Mukim No. 34 occupied by "TEMBUSU SUBSTATION" containing an area of about 9983.1 square metres and bounded approximately as follows:

Commencing at a point 27254.317 metres North and 9944.893 metres East of the Singapore Land Authority SVY 21 Datum, the boundaries run along successive lines of coordinates approximately as follows:

Northing	Easting
27254.317	9944.893
27250.154	9947.889
27192.768	9988.915
27187.473	9981.571
27181.329	9972.946
27178.579	9969.153
27176.065	9965.660
27160.117	9943.622
27159.249	9942.401
27158.423	9941.251
27157.730	9940.127
27157.127	9939.298
27155.898	9937.627
27155.159	9936.581
27154.478	9935.634
27153.616	9934.452
27152.343	9932.698

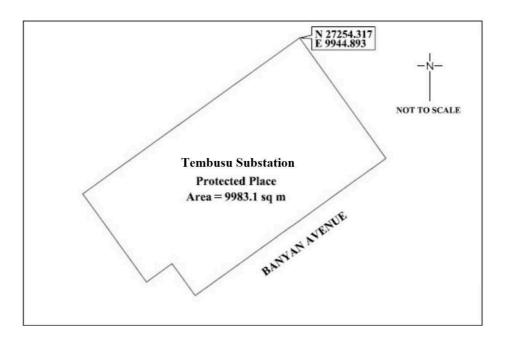
THE SCHEDULE — continued

First column	Second column	
The Authority	Protected Place	
	27150.800	9930.644
	27149.622	9928.967
	27148.389	9927.259
	27147.123	9925.472
	27146.597	9924.751
	27145.846	9923.699
	27144.990	9922.515
	27143.418	9920.355
	27140.743	9916.674
	27138.111	9913.019
	27137.424	9912.084
	27135.996	9910.083
	27134.805	9908.431
	27133.381	9906.459
	27131.866	9904.348
	27130.108	9901.854
	27128.433	9899.572
	27126.559	9896.996
	27124.390	9893.961
	27123.553	9892.779
	27122.721	9891.607
	27125.842	9889.352
	27131.137	9885.518
	27138.773	9879.995
	27139.001	9879.809
	27129.602	9866.726
	27134.007	9863.566

THE SCHEDULE — continued

First column	Second column	
The Authority	Protected Place	
	27136.751	9861.600
	27140.840	9858.654
	27149.984	9852.047
	27151.934	9850.651
	27153.904	9849.237
	27156.645	9847.265
	27174.668	9834.254
	27190.869	9856.735
	27209.827	9883.048
	27231.726	9913.456

The boundaries of "TEMBUSU SUBSTATION" are more particularly delineated in the Survey Plan set out below.



First column

Second column

The Authority

Protected Place

9. Chief Executive Officer, SP PowerGrid Ltd

TOH GUAN ROAD SUBSTATION

All that area comprised in Lots 08644V, 08645P pt and 08278K pt in Mukim No. 5 occupied by "TOH GUAN ROAD SUBSTATION" containing an area of about 3624.3 square metres and bounded approximately as follows:

Commencing at a point 35851.153 metres North and 18555.042 metres East of the Singapore Land Authority SVY 21 Datum, the boundaries run along successive lines of coordinates approximately as follows:

Northing	Easting
35851.153	18555.042
35848.214	18554.871
35843.249	18554.527
35834.998	18554.009
35826.808	18552.920
35820.542	18552.056
35815.337	18551.351
35809.704	18550.665
35802.445	18549.796
35797.552	18549.217
35794.670	18548.953
35790.849	18548.683
35787.764	18548.426
35783.765	18548.125
35780.816	18547.873
35778.403	18547.710
35774.830	18547.480

THE SCHEDULE — continued

First column	Second column	
The Authority	Protected Place	
	35771.189	18547.308
	35767.151	18547.132
	35764.033	18547.010
	35760.470	18546.861
	35756.845	18546.731
	35754.382	18546.746
	35750.002	18546.840
	35744.737	18546.987
	35738.692	18547.145
	35733.490	18547.257
	35727.662	18547.372
	35724.170	18547.542
	35724.860	18531.887
	35725.393	18520.327
	35726.000	18507.188
	35726.654	18493.724
	35728.874	18494.421
	35729.967	18494.758
	35736.056	18496.771
	35737.695	18497.354
	35742.328	18498.990
	35747.426	18500.827
	35752.989	18502.863
	35755.780	18503.972
	35759.815	18505.654
	35764.223	18507.560
	35768.409	18509.354

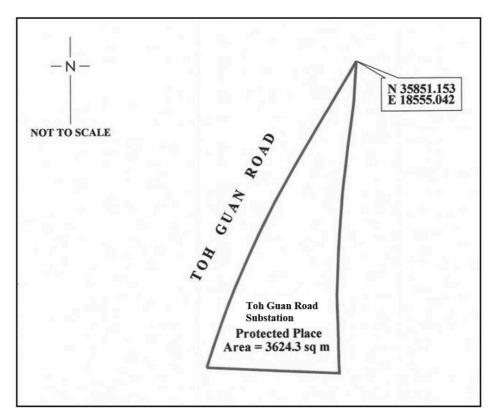
THE SCHEDULE — continued

First column	Second column		
The Authority	Protecte	Protected Place	
	35773.115	18511.477	
	35777.504	18513.529	
	35782.128	18515.697	
	35784.156	18516.728	
	35790.047	18519.693	
	35794.002	18521.727	
	35798.299	18524.106	
	35802.448	18526.400	
	35806.606	18528.722	
	35811.198	18531.358	
	35815.065	18533.594	
	35818.686	18535.698	
	35822.882	18538.193	
	35827.308	18540.829	
	35832.723	18544.101	
	35837.120	18546.745	
	35841.085	18549.135	
	35845.571	18551.827	

The boundaries of "TOH GUAN ROAD SUBSTATION" are more particularly delineated in the Survey Plan set out below.

S 48/2024

THE SCHEDULE — continued



First column

Second column

The Authority

Protected Place

10. Chief Executive Officer, SP PowerGrid Ltd

TUAS SOUTH AVENUE 3 SUBSTATION

All that area comprised in part of Lot 03108A in Mukim No. 7 occupied by "TUAS SOUTH AVENUE 3 SUBSTATION" containing an area of about 3979.9 square metres and bounded approximately as follows:

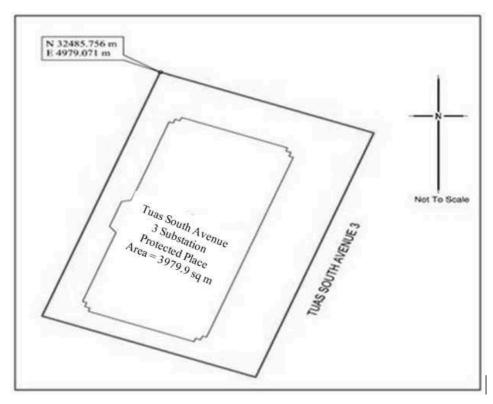
Commencing at a point 32485.756 metres North and 4979.071 metres East of the Singapore Land Authority SVY 21 Datum, the boundaries run along successive lines of coordinates approximately as follows:

Northing	Easting
32485.756	4979.071
32485.709	4979.197
32467.812	5027.599
32395.732	5000.759
32413.795	4952.194
32485.629	4979.023

to the point of commencement.

The boundaries of "TUAS SOUTH AVENUE 3 SUBSTATION" are more particularly delineated in the Survey Plan set out below.

THE SCHEDULE — continued



First column

Second column

The Authority

Protected Place

11. Chief Executive Officer, SP PowerGrid Ltd

TUAS SOUTH AVENUE 8 SUBSTATION

All that area comprised in part of Lot 03397K in Mukim No. 7 occupied by "TUAS SOUTH AVENUE 8 SUBSTATION" containing an area of about 3037.4 square metres and bounded approximately as follows:

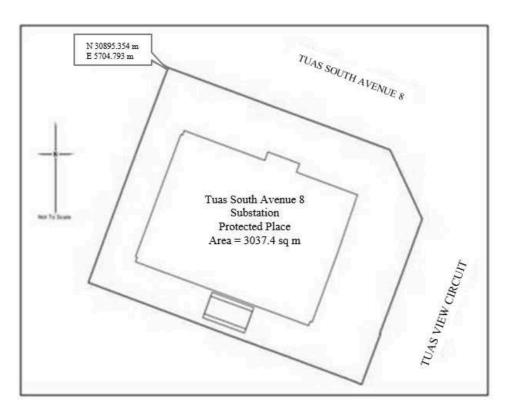
Commencing at a point 30895.354 metres North and 5704.793 metres East of the Singapore Land Authority SVY 21 Datum, the boundaries run along successive lines of coordinates approximately as follows:

Northing	Easting
30895.354	5704.793
30890.442	5718.029
30886.174	5729.560
30881.925	5741.084
30877.644	5752.603
30869.452	5756.433
30862.740	5759.510
30849.605	5754.697
30838.018	5750.368
30837.970	5750.508
30832.963	5748.664
30827.367	5746.585
30827.065	5746.467
30827.447	5745.484
30827.513	5745.510
30833.048	5730.660
30837.505	5718.376

THE SCHEDULE — continued

First column	Second column	
The Authority	Protected Place	
	30843.780	5701.634
	30849.035	5687.612
	30863.318	5692.832
	30879.501	5698.815

The boundaries of "TUAS SOUTH AVENUE 8 SUBSTATION" are more particularly delineated in the Survey Plan set out below.



Made on 22 January 2024.

PANG KIN KEONG Permanent Secretary, Ministry of Home Affairs, Singapore.

[SPF/CPS/C/09/02/03; AG/LEGIS/SL/137B/2020/2 Vol. 15]