First published in the Government Gazette, Electronic Edition, on 13th September 2012 at 5:00 pm.

No. S 453

PROTECTED AREAS AND PROTECTED PLACES ACT (CHAPTER 256)

PROTECTED PLACES (NO. 8) ORDER 2012

ARRANGEMENT OF PARAGRAPHS

Paragraph

- 1. Citation and commencement
- 2. Premises declared to be protected places The Schedule

In exercise of the powers conferred by section 5(1) of the Protected Areas and Protected Places Act, the Minister for Home Affairs hereby makes the following Order:

Citation and commencement

1. This Order may be cited as the Protected Places (No. 8) Order 2012 and shall come into operation on 13th Septmeber 2012.

Premises declared to be protected places

2. The premises described in the second column of the Schedule are hereby declared to be protected places for the purposes of the Act, and no person shall be in those premises unless he is in possession of a pass-card or permit issued by the authority specified in the first column of the Schedule or has received the permission of an authorised officer on duty at the premises to enter the premises.

THE SCHEDULE

(1) [Deleted by S 98/2023 wef 24/02/2023]

First column

Second column

The Authority

Protected Place

Managing Director, SP Powergrid Ltd

(2) Jurong Island 230kV Substation.

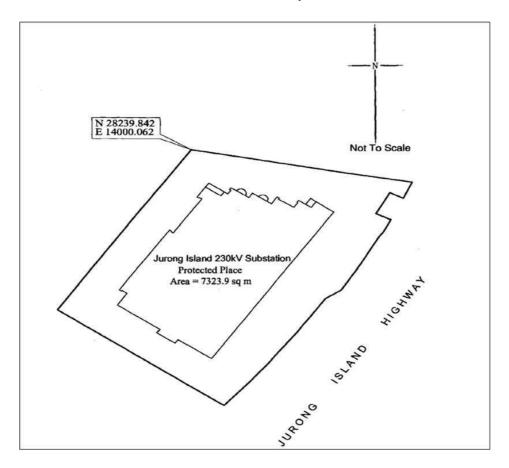
All that area comprised in part of Private Land Lot MK34-01255M, along Jurong Island Highway occupied by "Jurong Island 230kV Substation" containing an area of about 7323.9 square metres and bounded approximately as follows:

Commencing at the corner of the aforesaid "Jurong Island 230kV Substation" which point is 28239.842 metres North and 14000.062 metres East of the Singapore Land Authority SVY 21 Datum, the boundaries run along successive lines of co-ordinates approximately as follows:

Northing	Easting
28239.842	14000.062
28230.196	14053.173
28226.063	14077.220
28219.186	14074.122
28221.610	14069.473
28220.946	14069.110
28213.454	14064.974
28212.806	14064.614
28210.804	14068.382
28210.437	14069.118
28210.543	14069.295
28210.263	14069.852
28204.368	14066.800
28204.422	14066.700
28202.977	14065.670
28189.058	14057.846
28183.409	14054.347

THE SCHEDU	LE — continued	
	28180.281	14052.284
	28176.755	14046.814
	28162.353	14036.756
	28148.337	14025.887
	28141.637	14020.238
	28131.498	14011.127
	28171.973	13953.077
	28212.472	13980.852

The boundaries of "Jurong Island 230kV Substation" are more particularly delineated on the Survey Plan set out below.



First column

Second column

The Authority

Protected Place

Managing Director, SP Powergrid Ltd (3) Bukit Panjang 66kV Substation.

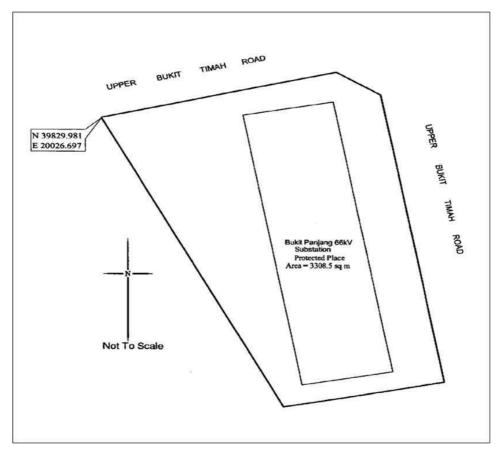
All that area comprised in part of Lot MK10-3233P, along Upper Bukit Timah Road occupied by "Bukit Panjang 66kV Substation" containing an area of about 3308.5 square metres and bounded approximately as follows:

Commencing at the corner of the aforesaid "Bukit Panjang 66kV Substation" which point is 39829.981 metres North and 20026.697 metres East of the Singapore Land Authority SVY 21 Datum, the boundaries run along successive lines of co-ordinates approximately as follows:

Northing	Easting
39830.075	20026.713
39834.781	20046.440
39836.244	20052.573
39840.940	20072.718
39835.552	20081.350
39835.482	20081.393
39812.748	20085.500
39789.201	20089.675
39766.301	20093.690
39762.493	20073.679
39760.411	20062.220
39779.810	20052.235

to the point of commencement.

The boundaries of "Bukit Panjang 66kV Substation" are more particularly delineated on the Survey Plan set out below.



First column

The Authority

Managing Director, SP Powergrid Ltd Second column

Protected Place

(4) Jalan Bahar 66kV Substation.

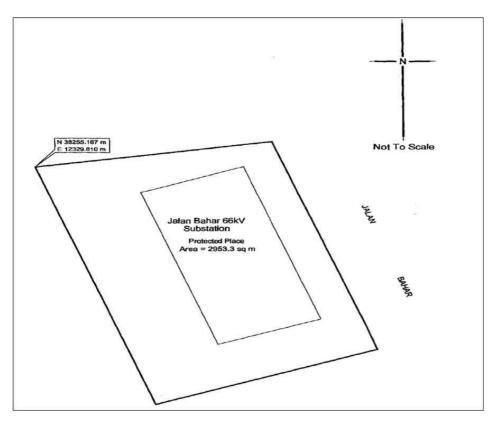
All that area comprised in part of Lot MK09-351V, along Jalan Bahar occupied by "Jalan Bahar 66kV Substation" containing an area of about 2953.3 square metres and bounded approximately as follows:

Commencing at the corner of the aforesaid "Jalan Bahar 66kV Substation" which point is 38255.167 metres North and 12329.810 metres East of the Singapore Land Authority SVY 21 Datum, the boundaries run along successive lines of co-ordinates approximately as follows:

THE SCHEDULE —	continued
----------------	-----------

Northing	Easting
38262.044	12375.434
38211.891	12393.097
38206.851	12394.763
38204.718	12395.514
38189.670	12352.718

The boundaries of "Jalan Bahar 66kV Substation" are more particularly delineated on the Survey Plan set out below.



First column

The Authority

Second column

Protected Place

Managing Director, SP Powergrid Ltd

(5) Jurong West 66kV Substation.

All that area comprised in part of Lot MK09-734W, along Jurong West Avenue 4 occupied by "Jurong West 66kV Substation" containing an area of about 3140.8 square metres and bounded approximately as follows:

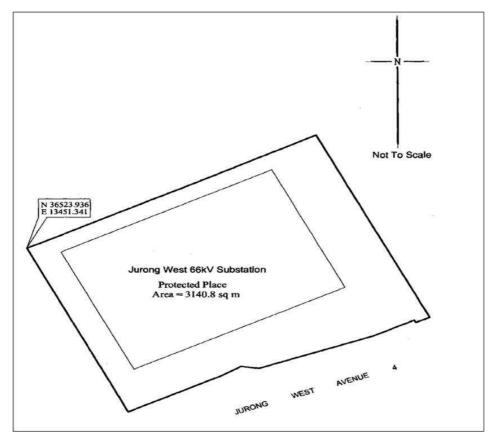
Commencing at the corner of the aforesaid "Jurong West 66kV Substation" which point is 36523.936 metres North and 13451.341 metres East of the Singapore Land Authority SVY 21 Datum, the boundaries run along successive lines of co-ordinates approximately as follows:

Northing	Easting
36525.153	13454.080
36552.444	13509.706
36507.126	13532.029
36506.247	13532.434
36504.948	13529.624
36505.555	13529.345
36501.712	13521.417
36501.195	13520.116
36493.304	13498.026
36493.799	13494.342
36491.483	13490.556
36482.362	13471.638
36486.189	13469.780

to the point of commencement.

The boundaries of "Jurong West 66kV Substation" are more particularly delineated on the Survey Plan set out below.

THE SCHEDULE — continued



First column

The Authority

Managing Director, SP Powergrid Ltd Second column

Protected Place

(6) Sembawang 66kV Substation.

All that area comprised in part of Lot MK19-2112V, along Sembawang Road occupied by "Sembawang 66kV Substation" containing an area of about 5822.6 square metres and bounded approximately as follows:

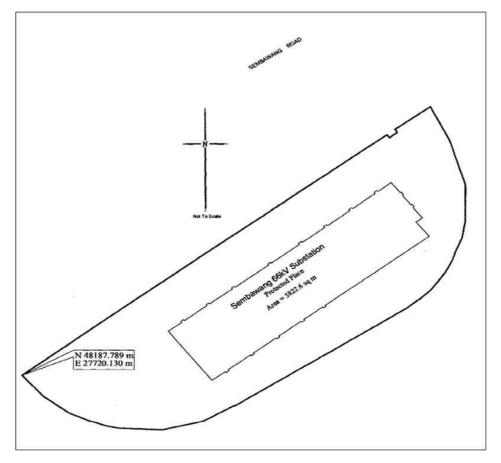
Commencing at the corner of the aforesaid "Sembawang 66kV Substation" which point is 48187.789 metres North and 27720.130 metres East of the Singapore Land Authority SVY 21 Datum, the boundaries run along

successive lines of co-ordinates approximately as follows:

1	J	
	Northing	Easting
	48224.579	27767.929
	48233.760	27779.989
	48251.776	27804.207
	48260.837	27816.439
	48264.493	27821.398
	48265.995	27823.400
	48264.995	27824.121
	48266.694	27826.296
	48267.691	27825.658
	48274.974	27835.621
	48264.169	27840.991
	48249.991	27845.451
	48238.087	27845.373
	48232.577	27844.447
	48227.557	27842.347
	48227.504	27842.473
	48225.327	27841.551
	48222.518	27840.264
	48221.546	27839.709
	48218.400	27837.575
	48216.135	27835.924
	48215.106	27835.020
	48212.587	27832.303
	48209.799	27828.887
	48203.331	27819.205
	48198.752	27812.189

THE SCHEDULE — continued			
48195.402	27807.090		
48177.798	27779.981		
48177.913	27779.907		
48172.934	27771.351		
48170.158	27759.650		
48170.705	27747.549		
48171.264	27744.580		
48173.160	27738.762		
48175.578	27733.327		
48181.000	27726.086		

The boundaries of "Sembawang 66kV Substation" are more particularly delineated on the Survey Plan set out below.



First column

The Authority

Managing Director, SP Powergrid Ltd Second column

Protected Place

(7) Ang Mo Kio 66kV Substation.

All that area comprised in part of Lot MK18-16904X, along Ang Mo Kio Avenue 10 occupied by "Ang Mo Kio 66kV Substation" containing an area of about 5333.6 square metres and bounded approximately as follows:

Commencing at the corner of the aforesaid "Ang Mo Kio 66kV Substation" which point is 39105.269 metres North and 30629.967 metres East of the Singapore Land Authority SVY 21 Datum, the

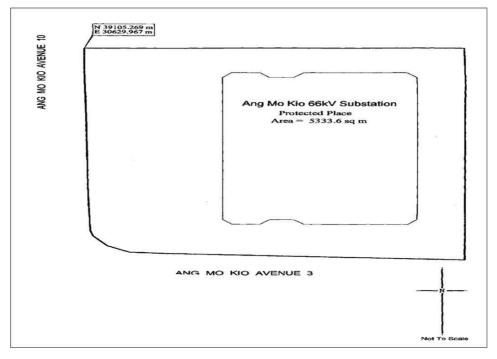
boundaries run along successive lines of co-ordinates approximately as follows:

Northing	Easting
39105.343	30642.710
39105.422	30667.773
39105.397	30680.469
39105.501	30693.152
39105.416	30700.700
39092.735	30700.933
39080.027	30700.810
39052.323	30700.774
39039.743	30700.773
39027.859	30700.710
39030.131	30645.325
39030.577	30638.370
39032.783	30634.355
39036.387	30631.598
39038.530	30631.030
39053.460	30630.581
39078.726	30630.286
39098.862	30629.954

to the point of commencement.

The boundaries of "Ang Mo Kio 66kV Substation" are more particularly delineated on the Survey Plan set out below.

THE SCHEDULE — continued



First column

The Authority

Managing Director, SP Powergrid Ltd Second column

Protected Place

(8) Bishan MRT 66kV Substation.

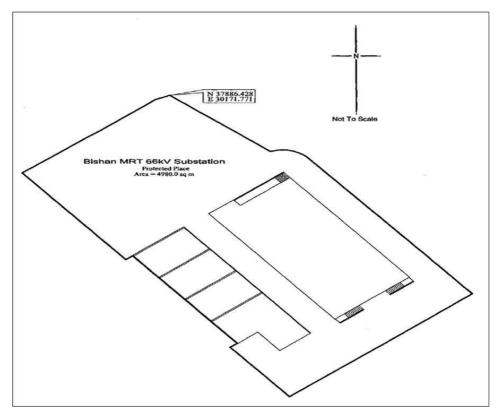
All that area comprised in part of Lot MK18-11830A and part of Lot MK18-17092K along Ang Mo Kio Avenue 1 occupied by "Bishan MRT 66kV Substation" containing an area of about 4980.0 square metres and bounded approximately as follows:

Commencing at the corner of the aforesaid "Bishan MRT 66kV Substation" which point is 37886.428 metres North and 30171.771 metres East of the Singapore Land Authority SVY 21 Datum, the boundaries run along successive lines of co-ordinates approximately as follows:

Northing	Easting
37867.511	30195.029
37867.902	30196.311

THE SCHEDULE — continued		
37868.063	30197.642	
37867.990	30198.981	
37867.686	30200.287	
37867.158	30201.520	
37866.424	30202.642	
37865.505	30203.618	
37819.229	30241.702	
37817.839	30240.020	
37815.252	30236.901	
37784.562	30199.183	
37801.325	30185.450	
37802.620	30187.085	
37832.110	30162.963	
37830.781	30161.377	
37860.299	30137.413	
37871.652	30151.799	
37874.671	30155.799	
37885.035	30168.540	

The boundaries of "Bishan MRT 66kV Substation" are more particularly delineated on the Survey Plan set out below.



First column

The Authority

Managing Director, SP Powergrid Ltd Second column

Protected Place

(9) Buona Vista MRT 66kV Substation.

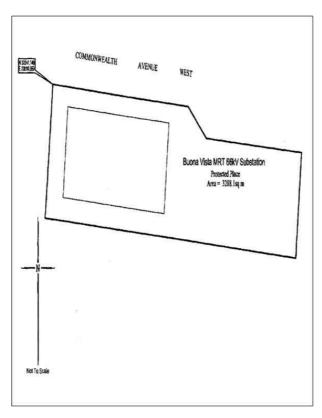
All that area comprised in part of Lot MK03-02357L, along Commonwealth Avenue West occupied by "Buona Vista MRT 66kV Substation" containing an area of about 3288.1 square metres and bounded approximately as follows:

Commencing at the corner of the aforesaid "Buona Vista MRT 66kV Substation" which point is 32241.146 metres North and 23010.959 metres East of the Singapore Land Authority SVY 21 Datum, the boundaries run along successive lines of co-ordinates approximately as follows:

THE SCHEDULE — continued

Northing	Easting
32235.707	23068.380
32227.668	23076.150
32224.071	23116.561
32197.456	23114.098
32201.096	23076.111
32207.454	23007.572
32212.287	23008.078

The boundaries of "Buona Vista MRT 66kV Substation" are more particularly delineated on the Survey Plan set out below.



First column

Second column

The Authority

Protected Place

Managing Director, SP Powergrid Ltd (10) Dunearn 66kV Substation.

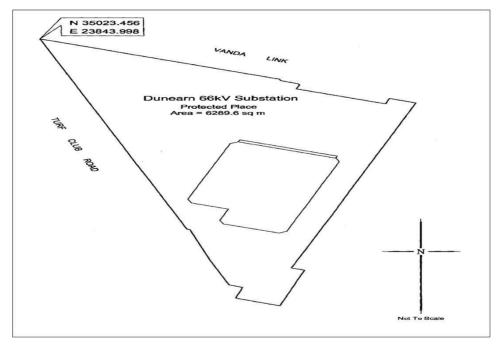
All that area comprised in part of Lot MK15-01701N, along Turf Club Road occupied by "Dunearn 66kV Substation" containing an area of about 6289.6 square metres and bounded approximately as follows:

Commencing at the corner of the aforesaid "Dunearn 66kV Substation" which point is 35023.456 metres North and 23843.998 metres East of the Singapore Land Authority SVY 21 Datum, the boundaries run along successive lines of co-ordinates approximately as follows:

Northing	Easting
35019.685	23854.403
35015.720	23865.479
35010.673	23879.561
35007.662	23887.927
35001.576	23904.978
35000.810	23905.297
34999.128	23909.851
34998.549	23910.189
34996.367	23909.395
34996.206	23909.836
34993.910	23916.363
34988.511	23931.518
34988.349	23932.121
34991.254	23933.099
34988.778	23939.800
34977.467	23935.838
34966.148	23931.825

THE SCHEDULE — continued	
34954.869	23927.863
34940.762	23922.862
34926.652	23917.909
34909.057	23911.605
34898.750	23907.878
34897.547	23911.232
34888.170	23908.170
34878.262	23904.854
34878.839	23903.123
34882.393	23893.533
34888.136	23895.402
34889.464	23891.883
34903.257	23886.945
34919.565	23882.018
34919.854	23881.159
34942.385	23873.111
34958.991	23867.097
34975.016	23861.390
34996.147	23853.818

The boundaries of "Dunearn 66kV Substation" are more particularly delineated on the Survey Plan set out below.



First column

The Authority

Managing Director, SP Powergrid Ltd Second column

Protected Place

(11) NUS 66kV Substation.

All that area comprised in part of Lot MK3-4343A, along Kent Ridge Crescent occupied by "NUS 66kV Substation" containing an area of about 3434.7 square metres and bounded approximately as follows:

Commencing at the corner of the aforesaid "NUS 66kV Substation" which point is 31563.200 metres North and 21480.897 metres East of the Singapore Land Authority SVY 21 Datum, the boundaries run along successive lines of co-ordinates approximately as follows:

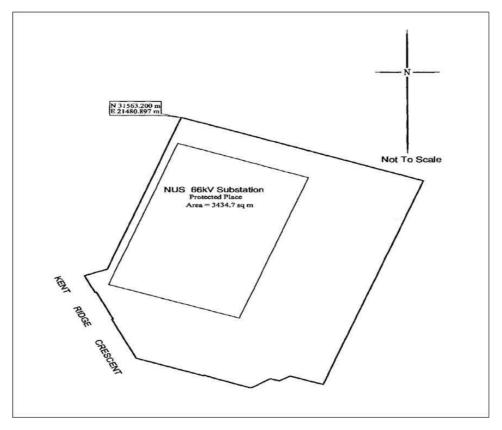
Northing	Easting
31550.978	21515.103
31545.287	21530.897

_	_
$^{\circ}$	Λ
	"
_	•

THE SCHEDULE — continued		
31487.285	21510.086	
31488.036	21507.738	
31489.634	21503.216	
31488.278	21500.977	
31488.881	21499.188	
31486.364	21495.362	
31486.319	21494.665	
31486.400	21494.694	
31488.953	21487.731	
31489.861	21485.347	
31489.740	21485.301	
31494.695	21471.415	
31505.706	21466.435	
31505.810	21466.687	
31513.434	21463.275	
31513.322	21463.024	
31518.197	21460.772	
31520.088	21465.525	

The boundaries of "NUS 66kV Substation" are more particularly delineated on the Survey Plan set out below.

THE SCHEDULE — continued



First column

The Authority

Managing Director, SP Powergrid Ltd Second column

Protected Place

(12) Telok Blangah 66kV Substation.

All that area comprised in part of Lot MK01-03014A, at Telok Blangah Road/Telok Blangah Street 31 occupied by "Telok Blangah 66kV Substation" containing an area of about 2405.5 square metres and bounded approximately as follows:

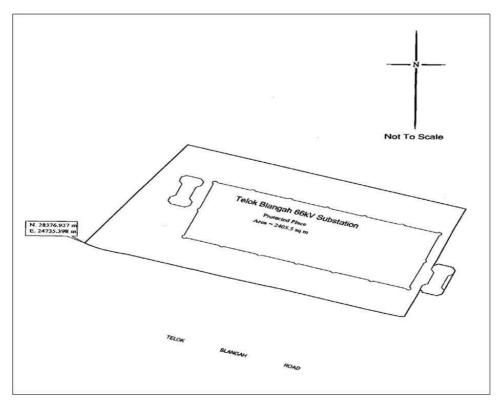
Commencing at the corner of the aforesaid "Telok Blangah 66kV Substation" which point is 28376.937 metres North and 24735.398 metres East of the Singapore Land Authority SVY 21 Datum, the boundaries run along

successive lines of co-ordinates approximately as follows:

Northing	Easting
28393.449	24745.996
28408.371	24755.840
28408.353	24756.067
28388.892	24812.135
28388.233	24811.921
28382.192	24809.777
28377.930	24808.309
28372.037	24806.311
28370.824	24805.833
28371.307	24806.843
28370.286	24809.741
28369.254	24810.230
28361.751	24807.608
28361.269	24806.574
28362.277	24803.681
28363.203	24803.230
28361.236	24802.580
28355.431	24800.456
28354.504	24800.135
28354.567	24798.979
28356.945	24791.784
28362.940	24775.112
28364.238	24771.006
28367.276	24762.039
28369.018	24757.244

to the point of commencement.

The boundaries of "Telok Blangah 66kV Substation" are more particularly delineated on the Survey Plan set out below.



First column

The Authority

Managing Director,

SP Powergrid Ltd

Second column

Protected Place

(13) Toa Payoh 66kV & 22kV Substation.

All that area comprised in part of Lot MK17-9030W, along Lorong 1 Toa Payoh/ Toa Payoh North occupied by "Toa Payoh 66kV & 22kV Substation" containing an area of about 4603.2 square metres and bounded approximately as follows:

Commencing at the corner of the aforesaid "Toa Payoh 66kV & 22kV Substation" which point is 35973.127 metres North and

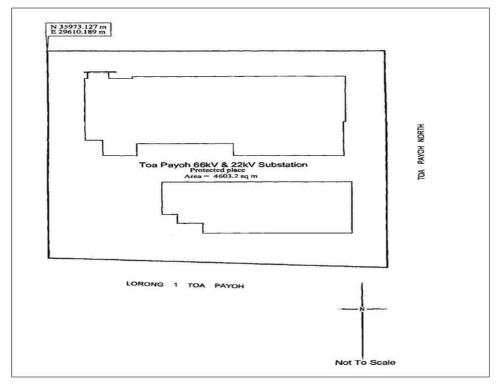
29610.189 metres East of the Singapore Land Authority SVY 21 Datum, the boundaries run along successive lines of co-ordinates approximately as follows:

Northing	Easting
35973.105	29616.887
35972.952	29654.403
35973.014	29676.236
35970.670	29676.236
35964.670	29676.196
35950.618	29676.387
35925.986	29676.344
35910.398	29676.273
35901.809	29676.343
35903.074	29651.379
35903.959	29635.333
35904.222	29628.742
35904.615	29621.566
35905.141	29610.042
35915.424	29610.030
35933.237	29610.006
35951.039	29610.204
35962.079	29610.195

to the point of commencement.

The boundaries of "Toa Payoh 66kV & 22kV Substation" are more particularly delineated on the Survey Plan set out below.

THE SCHEDULE — continued



First column

The Authority

Managing Director,

SP Powergrid Ltd

Second column

Protected Place

(14) Upper Thomson 66kV Substation.

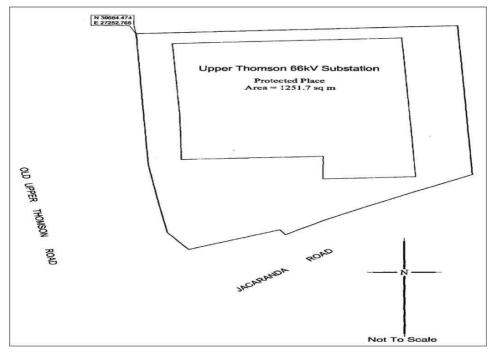
All that area comprised in part of Lot MK18-00589A, along Jacaranda Road occupied by "Upper Thomson 66kV Substation" containing an area of about 1251.7 square metres and bounded approximately as follows:

Commencing at the corner of the aforesaid "Upper Thomson 66kV Substation" which point is 39684.474 metres North and 27252.768 metres East of the Singapore Land Authority SVY 21 Datum, the boundaries run along successive lines of co-ordinates approximately as follows:

Northing	Easting
39684.474	27252.768
39686.120	27285.750
39670.478	27286.523
39656.022	27287.188
39652.574	27281.334
39649.716	27276.712
39646.946	27272.317
39645.559	27270.406
39643.762	27267.998
39644.759	27267.439
39640.760	27258.067
39644.190	27255.886
39650.048	27255.027
39658.136	27253.973
39672.706	27253.307

to the point of commencement.

The boundaries of "Upper Thomson 66kV Substation" are more particularly delineated on the Survey Plan set out below.



First column

The Authority

Managing Director, SP Powergrid Ltd Second column

Protected Place

(15) Ann Siang Hill 66kV Substation.

All that area comprised in part of Lots TS03-406V and 641X, at Ann Siang Road occupied by "Ann Siang Hill 66kV Substation" containing an area of about 1353.9 square metres and bounded approximately as follows:

Commencing at the corner of the aforesaid "Ann Siang Hill 66kV Substation" which point is 29228.633 metres North and 29407.068 metres East of the Singapore Land Authority SVY 21 Datum, the boundaries run along successive lines of co-ordinates approximately as follows:

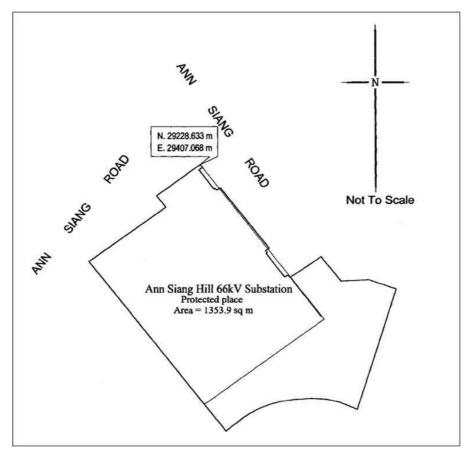
Northing	Easting
29228.101	29407.488
29227.655	29406.888

THE SCHEDULE — continued	
29224.124	29409.470
29224.271	29409.675
29223.919	29409.949
29224.388	29410.579
29213.031	29419.147
29212.548	29418.511
29212.169	29418.762
29212.047	29418.599
29207.567	29421.908
29207.971	29422.480
29207.510	29422.836
29207.990	29423.540
29208.066	29423.660
29211.003	29427.693
29211.090	29427.813
29211.451	29428.312
29211.045	29428.576
29206.815	29431.788
29207.081	29436.631
29205.333	29441.518
29193.956	29438.053
29191.272	29437.227
29182.891	29434.603
29182.981	29434.419
29184.185	29431.640
29184.739	29429.413
29184.923	29426.546
29184.759	29424.214
29184.669	29423.263

THE SCHEDULE — continued		
29184.544	29422.348	
29184.316	29421.123	
29183.995	29419.873	
29183.675	29418.880	
29183.112	29417.531	
29182.562	29416.455	
29181.944	29415.486	
29181.078	29414.271	
29178.849	29411.527	
29183.801	29407.746	
29209.043	29388.563	
29210.483	29387.491	
29220.730	29401.015	
29222.891	29399.388	

The boundaries of "Ann Siang Hill 66kV Substation" are more particularly delineated on the Survey Plan set out below.

THE SCHEDULE — continued



First column

The Authority

Managing Director, SP Powergrid Ltd Second column

Protected Place

(16) Chander 66kV Substation.

All that area comprised in part of Lot TS18-1572K, along Chander Road occupied by "Chander 66kV Substation" containing an area of about 1571.2 square metres and bounded approximately as follows:

Commencing at the corner of the aforesaid "Chander 66kV Substation" which point is 32246.192 metres North and 29996.719 metres East of the Singapore Land Authority SVY 21 Datum, the boundaries run along

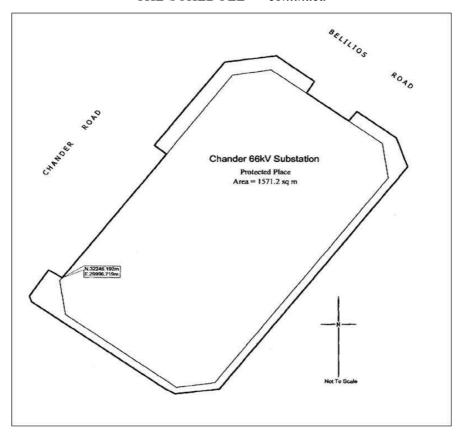
successive lines of co-ordinates approximately as follows:

Northing	Easting
32266.565	30011.894
32267.983	30010.140
32281.514	30020.361
32282.534	30027.848
32278.367	30033.333
32277.356	30032.748
32276.492	30032.164
32271.937	30038.280
32272.773	30038.905
32273.460	30039.463
32269.149	30045.182
32264.491	30046.815
32242.643	30030.507
32227.877	30019.449
32227.139	30013.061
32227.910	30011.603
32242.234	29992.293
32243.160	29991.983
32247.494	29994.776
32246.867	29995.811

to the point of commencement.

The boundaries of "Chander 66kV Substation" are more particularly delineated on the Survey Plan set out below.

THE SCHEDULE — continued



First column

The Authority

Managing Director,

SP Powergrid Ltd

Second column

Protected Place

(17) George Street 66kV Substation.

All that area comprised in part of Lots TS04-199W and TS04-611C, along George Street occupied by "George Street 66kV Substation" containing an area of about 853.1 square metres and bounded approximately as follows:

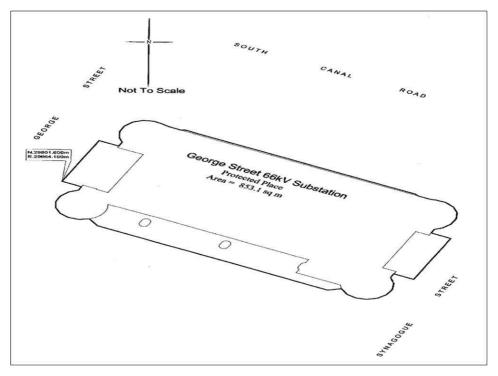
Commencing at the corner of the aforesaid "George Street 66kV Substation" which point is 29801.609 metres North and 29664.100 metres East of the Singapore Land Authority SVY 21 Datum, the

boundaries run along successive lines of co-ordinates approximately as follows:

Northing	Easting
29809.708	29668.052
29808.676	29670.173
29809.430	29670.536
29810.292	29670.219
29811.483	29670.241
29812.562	29670.744
29813.344	29671.643
29813.693	29672.782
29813.549	29673.965
29813.042	29674.871
29812.554	29675.546
29811.890	29676.899
29811.935	29677.320
29799.646	29702.348
29799.267	29702.677
29798.625	29703.990
29798.456	29704.626
29798.012	29705.697
29797.155	29706.525
29796.038	29706.939
29794.849	29706.867
29793.789	29706.322
29793.038	29705.397
29792.751	29704.504
29792.041	29704.170
29790.972	29706.318

THE SCHEDULE — continued		
29782.902	29702.362	
29783.967	29700.214	
29783.254	29699.859	
29782.066	29700.217	
29780.884	29700.072	
29779.860	29699.462	
29779.170	29698.492	
29778.929	29697.325	
29779.180	29696.160	
29779.879	29695.195	
29780.976	29694.563	
29780.696	29693.055	
29792.955	29668.026	
29794.266	29667.155	
29794.154	29665.964	
29794.531	29664.834	
29795.333	29663.952	
29796.422	29663.470	
29797.614	29663.469	
29798.704	29663.949	
29799.507	29664.829	
29799.878	29665.904	
29800.576	29666.222	

The boundaries of "George Street 66kV Substation" are more particularly delineated on the Survey Plan set out below.



First column

The Authority

Managing Director,

SP Powergrid Ltd

Second column

Protected Place

(18) Grange Road 66kV Substation.

All that area comprised in part of Lot TS21-00854A, along Grange Road occupied by "Grange Road 66kV Substation" containing an area of about 1762.3 square metres and bounded approximately as follows:

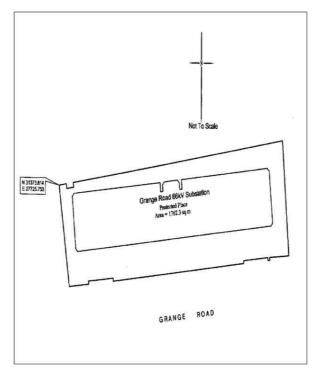
Commencing at the corner of the aforesaid "Grange Road 66kV Substation" which point is 31373.814 metres North and 27725.753 metres East of the Singapore Land Authority SVY 21 Datum, the boundaries run along successive lines of co-ordinates approximately as follows:

Northing	Easting
31374.186	27730.298

THE SCHEDULE — continued	
31373.076	27762.505
31373.390	27798.012
31374.492	27799.321
31379.263	27800.289
31384.604	27794.051
31369.453	27794.151
31358.775	27793.552
31358.355	27793.449
31357.759	27785.622
31357.700	27785.683
31358.314	27785.065
31357.552	27765.653
31356.911	27744.088
31356.852	27743.470
31354.817	27743.403
31352.603	27735.401
31352.545	27735.533
31353.190	27734.851
31352.439	27729.200
31351.770	27727.003
31351.685	27730.298
31351.169	27762.505
31365.579	27798.012

The boundaries of "Grange Road 66kV Substation" are more particularly delineated on the Survey Plan set out below.

THE SCHEDULE — continued



First column

The Authority

Managing Director, SP Powergrid Ltd Second column

Protected Place

(19) Kampong Bahru 66kV Substation.

All that area comprised in part of Lot MK01-02422M, along Kampong Bahru Road/Bukit Merah Road (RN-South) occupied by "Kampong Bahru 66kV Substation" containing an area of about 2972.6 square metres and bounded approximately as follows:

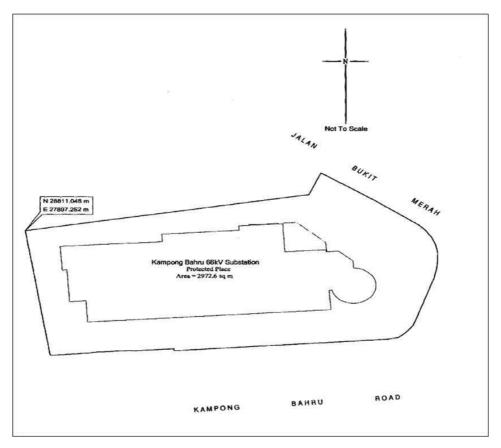
Commencing at the corner of the aforesaid "Kampong Bahru 66kV Substation" which point is 28811.048 metres North and 27897.252 metres East of the Singapore Land Authority SVY 21 Datum, the boundaries run along successive lines of coordinates approximately as follows:

Northing

Easting

THE SCHEDULE — continued		
28820.744	27956.151	
28820.688	27956.197	
28826.418	27958.697	
28826.058	27959.264	
28821.674	27966.149	
28819.206	27969.828	
28812.780	27978.837	
28811.219	27980.386	
28809.400	27981.636	
28807.352	27982.496	
28805.174	27982.893	
28803.028	27982.849	
28800.766	27982.636	
28799.715	27982.387	
28798.607	27982.126	
28786.069	27977.799	
28784.341	27976.418	
28782.912	27974.718	
28782.418	27972.622	
28779.319	27928.132	
28779.846	27928.087	
28779.244	27919.352	
28779.385	27919.339	
28778.862	27911.219	
28778.722	27911.228	
28778.052	27902.468	

The boundaries of "Kampong Bahru 66kV Substation" are more particularly delineated on the Survey Plan set out below.



First column

The Authority

Managing Director,

SP Powergrid Ltd

Second column

Protected Place

(20) New Armenian St 66kV Substation.

All that area comprised in part of Lot TS10-0156V, along Stamford Road occupied by "New Armenian St 66kV Substation" containing an area of about 722.8 square metres and bounded approximately as follows:

Commencing at the corner of the aforesaid "New Armenian St 66kV Substation" which

40

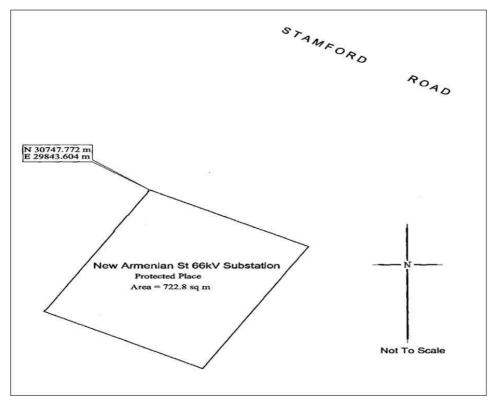
point is 30747.772 metres North and 29843.604 metres East of the Singapore Land Authority SVY 21 Datum, the boundaries run along successive lines of co-ordinates approximately as follows:

Northing	Easting
30735.876	29865.316
30710.388	29850.770
30722.326	29829.113
30722.607	29829.258
30722.561	29829.347
30739.137	29838.820
30739.192	29838.732
30742.428	29840.580
30742.401	29840.636
30747.439	29843.503
30747.477	29843.438

to the point of commencement.

The boundaries of "New Armenian St 66kV Substation" are more particularly delineated on the Survey Plan set out below.

THE SCHEDULE — continued



(21) [Deleted by S 97/2023 wef 24/02/2023]

First column

The Authority

Managing Director,

SP Powergrid Ltd

Second column Protected Place

(22) Somerset 66kV Substation.

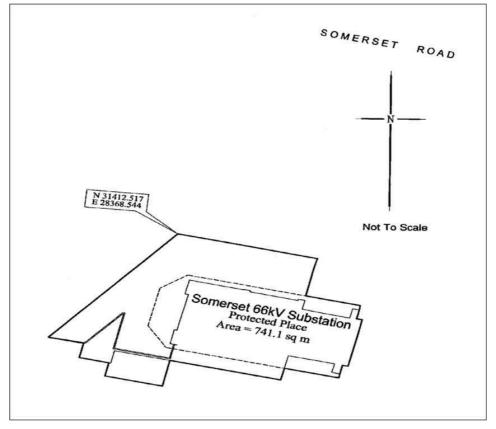
All that area comprised in part of Lot TS21-00678N, along Somerset Road occupied by "Somerset 66kV Substation" containing an area of about 741.1 square metres and bounded approximately as follows:

Commencing at the corner of the aforesaid "Somerset 66kV Substation" which point is 31412.517 metres North and 28368.544 metres East of the Singapore Land Authority SVY 21 Datum, the boundaries run along successive lines of co-ordinates approximately as follows:

THE	SCHEDULE —	continued

Northing	Easting
31412.517	28368.544
31408.363	28387.624
31407.095	28387.270
31406.038	28387.039
31401.609	28386.115
31399.984	28393.553
31399.179	28393.452
31397.588	28393.109
31397.426	28393.859
31389.045	28392.055
31389.201	28391.286
31387.633	28390.932
31386.923	28390.800
31388.544	28383.344
31386.432	28382.875
31389.744	28367.719
31385.089	28366.736
31386.788	28358.883
31389.163	28359.383
31390.036	28355.355
31392.622	28355.901
31393.636	28351.079

The boundaries of "Somerset 66kV Substation" are more particularly delineated on the Survey Plan set out below.



First column

The Authority

Managing Director,

SP Powergrid Ltd

Second column

Protected Place

(23) Stamford Road 66kV Substation.

All that area comprised in part of Lot TS11-0371K, along Victoria Street occupied by "Stamford Road 66kV Substation" containing an Area (A) of about 178.8 square metres and Area (B) of about 40.7 square metres.

Area (A) is bounded approximately as follows:

Commencing at the corner of the aforesaid "Stamford Road 66kV Substation" which point is 30806.663 metres North and 30014.103 metres East of the Singapore Land Authority SVY 21 Datum, the boundaries run along

successive lines of co-ordinates approximately as follows:

Northing	Easting
30802.470	30021.453
30802.742	30021.606
30802.278	30022.430
30802.055	30022.304
30798.035	30029.294
30798.315	30029.451
30798.078	30029.864
30789.179	30024.847
30798.007	30009.187

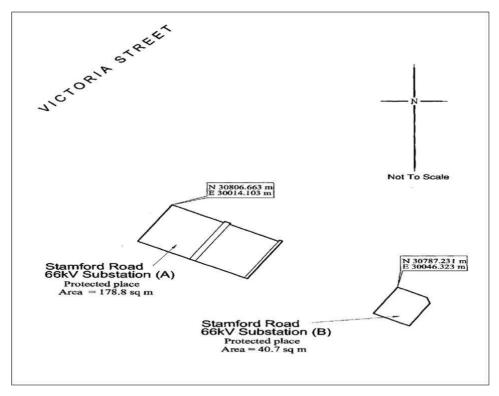
Area (B) is bounded approximately as follows:

Commencing at the corner of the aforesaid "Stamford Road 66kV Substation" which point is 30787.231 metres North and 30046.323 metres East of the Singapore Land Authority SVY 21 Datum, the boundaries run along successive lines of co-ordinates approximately as follows:

Northing	Easting
30784.806	30050.538
30783.439	30050.935
30778.214	30047.979
30781.113	30042.853
30781.935	30043.331
30784.223	30044.615
30784.989	30045.049

to the point of commencement.

The boundaries of "Stamford Road 66kV Substation" are more particularly delineated on the Survey Plan set out below.



First column

The Authority

Managing Director,

SP Powergrid Ltd

Second column

Protected Place

(24) RSAF Changi 66kV Substation.

All that area comprised in part of Lot MK31-01313X, along Upper Changi Road North/Calshot Road (RN-East) occupied by "RSAF Changi 66kV Substation" containing an area of about 3618.9 square metres and bounded approximately as follows:

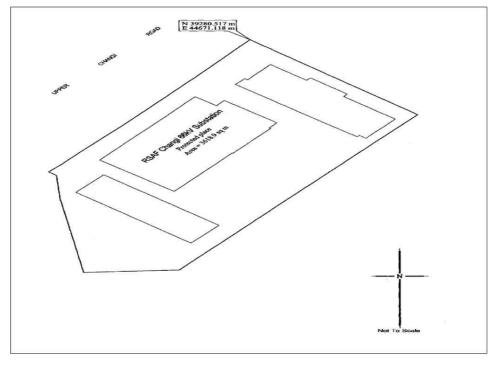
Commencing at the corner of the aforesaid "RSAF Changi 66kV Substation" which point is 39280.517 metres North and 44671.118 metres East of the Singapore Land Authority SVY 21 Datum, the boundaries run along successive lines of co-ordinates approximately as follows:

Northing

Easting

THE SCHEDULE — continued		
39251.631	44705.681	
39190.750	44656.269	
39189.757	44636.462	
39208.507	44633.379	
39218.640	44631.685	
39227.651	44630.989	
39229.120	44629.348	
39232.091	44632.023	
39236.042	44635.251	
39248.627	44645.736	
39262.274	44656.701	
39266.180	44659.882	

The boundaries of "RSAF Changi 66kV Substation" are more particularly delineated on the Survey Plan set out below.



First column
The Authority
Managing Director,
SP Powergrid Ltd

Second column
Protected Place

(25) Yasin 66kV Substation.

All that area comprised in part of Lot MK23-03864V, along Sims Avenue East (RN-East) occupied by "Yasin 66kV Substation" containing an area of about 3449.9 square metres and bounded approximately as follows:

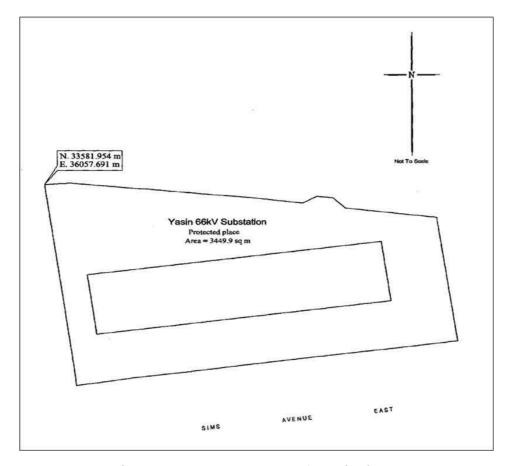
Commencing at the corner of the aforesaid "Yasin 66kV Substation" which point is 33581.954 metres North and 36057.691 metres East of the Singapore Land Authority SVY 21 Datum, the boundaries run along successive lines of co-ordinates approximately as follows:

Northing

Easting

THE SCHEDULE — continued		
33582.306	36063.202	
33580.972	36076.630	
33580.778	36079.449	
33579.552	36091.341	
33578.734	36100.212	
33577.211	36112.440	
33578.935	36115.567	
33578.540	36118.874	
33575.971	36121.547	
33573.525	36140.894	
33564.872	36142.087	
33553.805	36143.711	
33542.156	36145.318	
33541.893	36143.274	
33541.031	36137.128	
33540.240	36131.375	
33539.581	36125.846	
33538.418	36117.337	
33538.069	36114.540	
33537.312	36108.878	
33536.092	36099.976	
33534.390	36088.014	
33532.883	36076.674	
33531.835	36070.393	
33530.891	36064.375	
33534.157	36064.055	

The boundaries of "Yasin 66kV Substation" are more particularly delineated on the Survey Plan set out below.



First column

The Authority

Managing Director,

SP Powergrid Ltd

Second column

Protected Place

(26) Jurong Lake Canal 400kV Cable Bridge.

All that area comprised in part of Lot MK06-03949L-pt, at Boon Lay Way occupied by "Jurong Lake Canal 400kV Cable Bridge" containing an area of about 466.8 square metres and bounded approximately as follows:

Commencing at the corner of the aforesaid "Jurong Lake Canal 400kV Cable Bridge" which point is 36307.704 metres North and 16272.970 metres East of the Singapore Land Authority SVY 21 Datum, the boundaries run along successive lines of co-ordinates approximately as follows:

Northing	Easting
36307.950	16316.548
36305.814	16316.563
36305.814	16316.699
36303.931	16316.702
36303.931	16316.573
36297.253	16316.565
36297.002	16273.008
36303.842	16272.974
36303.839	16272.843
36305.707	16272.834
36305.715	16272.969

to the point of commencement.

The boundaries of "Jurong Lake Canal 400kV Cable Bridge" are more particularly delineated on the Survey Plan set out below.

THE SCHEDULE — continued



First column

The Authority

Managing Director,

SP Powergrid Ltd

Second column

Protected Place

(27) Sungei Pandan 400kV Cable Bridge.

All that area comprised in part of Lots MK05-7976N, 5104K, 5206A, 6022X and 8007K, along Boon Lay Way occupied by "Sungei Pandan 400kV Cable Bridge" containing an area of about 577.5 square metres and bounded approximately as follows:

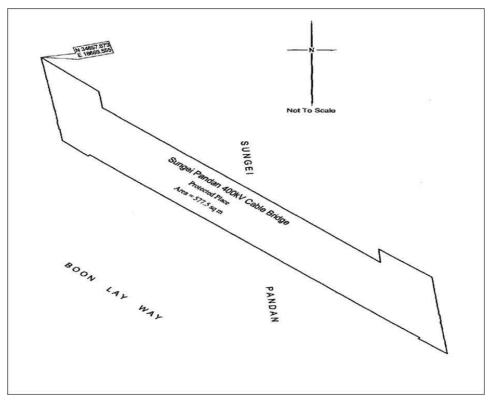
Commencing at the corner of the aforesaid "Sungei Pandan 400kV Cable Bridge" which point is 34657.873 metres North and

18669.555 metres East of the Singapore Land Authority SVY 21 Datum, the boundaries run along successive lines of co-ordinates approximately as follows:

Easting
18677.047
18677.509
18713.466
18713.234
18720.136
18721.023
18720.972
18720.991
18721.085
18721.302
18721.208
18721.224
18721.261
18722.089
18718.367
18718.537
18714.884
18680.609
18675.836
18675.623
18672.312
18671.952
18671.996
18671.965
18671.869

THE SCHE	EDULE — continued	
	34645.354	18671.609
	34645.368	18671.690
	34645.505	18671.668
	34645.501	18671.644

The boundaries of "Sungei Pandan 400kV Cable Bridge" are more particularly delineated on the Survey Plan set out below.



First column
The Authority
Protected Place
Managing Director,
(28) Sungei Ulu Pandan 400kV Cable Bridge.
SP Powergrid Ltd

All that area comprised in part of Lots MK5-4067W, MK5-7731V, MK5-7800C, MK5-

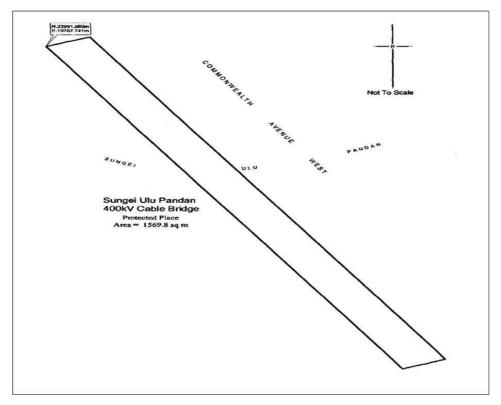
7728V, MK5-7725C, MK5-7722N and MK5-7719N, along Commonwealth Avenue West occupied by "Sungei Ulu Pandan 400kV Cable Bridge" containing an area of about 1569.8 square metres and bounded approximately as follows:

Commencing at the corner of the aforesaid "Sungei Ulu Pandan 400kV Cable Bridge" which point is 33991.989 metres North and 19787.741 metres East of the Singapore Land Authority SVY 21 Datum, the boundaries run along successive lines of co-ordinates approximately as follows:

Northing	Easting
33993.298	19791.777
33993.535	19792.284
33994.002	19793.730
33994.046	19794.057
33995.524	19798.387
33991.830	19800.967
33880.793	19879.929
33874.875	19883.971
33873.609	19880.389
33873.455	19880.069
33872.979	19878.652
33872.884	19878.164
33871.319	19873.590
33874.828	19871.192
33986.913	19791.418

to the point of commencement.

The boundaries of "Sungei Ulu Pandan 400kV Cable Bridge" are more particularly delineated on the Survey Plan set out below.



Made this 6th day of September 2012.

TAN TEE HOW
Permanent Secretary,
Ministry of Home Affairs,
Singapore.

[MHA (PS) 12/2/02 TF 1; AG/LLRD/SL/256/2010/1 Vol. 3]