First published in the Government Gazette, Electronic Edition, on at

No. S 278

AIR NAVIGATION ACT (CHAPTER 6)

AIR NAVIGATION (AMENDMENT) ORDER 2010

In exercise of the powers conferred by section 3 of the Air Navigation Act, the Minister for Transport hereby makes the following Order:

Citation and commencement

1. This Order may be cited as the Air Navigation (Amendment) Order 2010 and shall come into operation on 15th May 2010.

- **2.** Paragraph 2 of the Air Navigation Order (O 2) (referred to in this Order as the principal Order) is amended
 - (a) by deleting the definition of "aerial work" in sub-paragraph (1) and substituting the following definition:
 - ""aerial work" means an aircraft operation in which an aircraft is used for specialised services such as agriculture, construction, photography, surveying, observation and patrol, search and rescue, and aerial advertisement;";
 - (b) by inserting, immediately after the definition of "aircraft material" in sub-paragraph (1), the following definitions:
 - ""aircraft type" means all aircraft of the same basic design including all modifications thereto except those modifications which result in a change in handling or flight characteristics;
 - "Airworthiness Notice" means an Airworthiness Notice issued under paragraph 7(12);";

- (c) by deleting the definition of "Air Operator Certificate Requirements (AOCR)" in sub-paragraph (1) and substituting the following definition:
 - ""Air Operator Certificate Requirements (AOCR)" means the Air Operator Certificate Requirements issued under paragraph 87(5);";
- (d) by inserting, immediately after the definition of "authorised person" in sub-paragraph (1), the following definition:
 - ""basic instrument flight trainer" means a type of apparatus which is equipped with the appropriate instruments and which simulates the flight deck environment of an aircraft in flight in instrument flight conditions;";
- (e) by inserting, immediately after the definition of "certificate of release to service" in sub-paragraph (1), the following definition:
 - ""certificated for single pilot operation", when used in relation to an aircraft, means that the aircraft is a type of aircraft which the Chief Executive has determined as being capable of being operated safely with a minimum crew of one pilot;";
- (f) by deleting the definition of "chief executive officer" in sub-paragraph (1) and substituting the following definition:
 - ""Chief Executive" means the Chief Executive of the Authority appointed under section 11 of the Civil Aviation Authority of Singapore Act 2009 (Act 17 of 2009), and includes any person authorised by him to act on his behalf and any person acting in that capacity;";
- (g) by deleting the definition of "co-pilot" in sub-paragraph (1) and substituting the following definition:
 - ""co-pilot" means a pilot serving in any piloting capacity other than as pilot-in-command, but

does not include a pilot who is on board an aircraft for the sole purpose of receiving flight instruction;";

- (h) by deleting the definition of "flight crew" in sub-paragraph (1) and substituting the following definition:
 - ""flight crew" means a crew member, including the pilot, flight engineer, flight navigator and flight radio operator, who is charged with duties essential to the operation of an aircraft during a flight duty period;";
- (i) by inserting, immediately after the definition of "flight plan" in sub-paragraph (1), the following definition:
 - ""flight procedures trainer" means a type of apparatus which provides a realistic flight deck environment and which simulates instrument responses, simple control functions of the mechanical, electrical, electronic and other aircraft systems and the performance and flight characteristics of aircraft of a particular class;";
- (*j*) by deleting the definition of "flight simulator" in sub-paragraph (1) and substituting the following definitions:
 - ""flight simulation training device" means an apparatus in which flight conditions are simulated on the ground and includes a flight simulator, a flight procedures trainer and a basic instrument flight trainer;
 - "flight simulator" means a type of apparatus that provides an accurate representation of a flight deck of a particular aircraft type to the extent that the mechanical, electrical, electronic and other aircraft systems control functions, the normal environment of flight crew members, and the performance and flight characteristics

- of that aircraft type are realistically simulated;";
- (k) by inserting, immediately after the definition of "flight visibility" in sub-paragraph (1), the following definitions:
 - ""glider" means a non-power-driven heavier-thanair aircraft, deriving its lift in flight chiefly from aerodynamic reactions on surfaces which remain fixed under given conditions of flight;
 - "helicopter" means a heavier-than-air aircraft supported in flight chiefly by the reactions of the air on one or more power driven rotors on substantially vertical axes;
 - "human performance" means human capabilities and limitations which have an impact on the safety and efficiency of aeronautical operations;";
- (*l*) by deleting the words "Part VI" in the definition of "Instrument Flight Rules" in sub-paragraph (1) and substituting the words "Part I";
- (*m*) by deleting the definition of "maintenance" in sub-paragraph (1) and substituting the following definition:
 - ""maintenance" means the performance of tasks required to ensure the continued airworthiness of an aircraft, including any one, or combination, of the following:
 - (a) overhaul;
 - (b) inspection;
 - (c) replacement;
 - (d) defect rectification;
 - (e) the embodiment of a modification or repair;";
- (n) by deleting the words "Singapore Airworthiness Guide (SAG)," in the definition of "notified" in sub-paragraph (1);

- (o) by deleting the definition of "prescribed" in sub-paragraph (1);
- (p) by inserting, immediately after the definition of "public transport of passengers" in sub-paragraph (1), the following definition:
 - ""rating", in relation to a licence issued under paragraph 11, 20 or 62A, means an authorisation entered on or associated with a licence and forming part thereof, stating special conditions, privileges or limitations pertaining to such licence;";
- (q) by deleting the definition of "Rules of the Air and Air Traffic Control" in sub-paragraph (1) and substituting the following definition:
 - ""Rules of the Air" means the Rules of the Air contained in the Eleventh Schedule;";
- (r) by deleting the words "Part V" in the definition of "Visual Flight Rules" in sub-paragraph (1) and substituting the words "Part I"; and
- (s) by deleting sub-paragraph (2) and substituting the following sub-paragraph:
 - "(2) An aircraft shall be deemed to be in flight
 - (a) in the case of an aeroplane, a pilotless flying machine or glider (whether being towed or not), from the moment it first moves for the purpose of taking off until the moment when it finally comes to rest after landing at the end of the flight;
 - (b) in the case of a helicopter or gyroplane, from the moment its rotor blades start turning until the moment when it finally comes to rest after landing at the end of the flight, and the rotor blades are stopped;

(c) in the case of an airship or free balloon, from the moment when it first becomes detached from the surface until the moment when it next becomes attached thereto or comes to rest thereon,

and the expressions "a flight", "to fly" and "flight time" shall be construed accordingly.".

- 3. Paragraph 7 of the principal Order is amended
 - (a) by deleting the word "and" at the end of sub-paragraph (1)(a);
 - (b) by deleting the colon at the end of sub-paragraph (b) of sub-paragraph (1) and substituting the word "; and", and by inserting immediately thereafter the following sub-paragraph:
 - "(c) its compliance with the requirements contained in all Airworthiness Notices:";
 - (c) by deleting the word "or" at the end of sub-paragraph (9)(b);
 - (d) by deleting the full-stop at the end of sub-paragraph (c) of sub-paragraph (9) and substituting the word "; or", and by inserting immediately thereafter the following sub-paragraph:
 - "(d) if the aircraft, or such of its equipment as is necessary for the airworthiness of the aircraft, is not in compliance with the requirements contained in all Airworthiness Notices."; and
 - (e) by inserting, immediately after sub-paragraph (11), the following sub-paragraphs:
 - "(12) The Chief Executive may, from time to time, issue an Airworthiness Notice stipulating the

requirements that must be complied with in relation to the airworthiness of any aircraft or type of aircraft.

- (13) Subject to sub-paragraph (14), any applicant for and any holder of a Certificate of Airworthiness issued under this paragraph shall comply with any Airworthiness Notice issued by the Chief Executive under this paragraph.
- (14) The Chief Executive may, either generally or for such time as he may specify, waive the application of any Airworthiness Notice, or part thereof, issued under this paragraph, to any person referred to in sub-paragraph (13).".

New paragraph 8A

4. The principal Order is amended by inserting, immediately after paragraph 8, the following paragraph:

"Certificate or other approval for maintenance of aircraft or aircraft components

- **8A.**—(1) No person shall engage in the maintenance of
 - (a) a Singapore aircraft; or
 - (b) any aircraft component fitted or to be fitted to a Singapore aircraft,

unless he has obtained from the Chief Executive a certificate or other form of written approval in respect of the maintenance of the aircraft or aircraft component, or unless the Chief Executive has notified that no certificate or approval is required, either generally or in a particular case.

- (2) The Chief Executive may, subject to such conditions as he thinks fit, issue a certificate or other form of written approval under this paragraph to an applicant therefor who has
 - (a) made his application in such form and manner, and provided such information, as may be specified in the Singapore Airworthiness Requirements (SAR);

- (b) furnished with his application such other information as the Chief Executive may require; and
- (c) satisfied the Chief Executive that he is, or will be, able to carry out the maintenance to which the application relates in a satisfactory manner in accordance with the Singapore Airworthiness Requirements (SAR).
- (3) The Chief Executive may, at any time, for the purpose of ascertaining whether the maintenance of a Singapore aircraft or any aircraft component fitted or to be fitted thereto is being or will be carried out in a satisfactory manner
 - (a) inspect the aircraft or aircraft component that is being or that is to be maintained, or any other relevant aircraft material;
 - (b) inspect any process or system carried on by, any record maintained by or any document in the possession of, the person carrying out or who intends to carry out the maintenance of such Singapore aircraft or aircraft component; and
 - (c) require the applicant for or holder of the certificate or approval to furnish to the Chief Executive such evidence as he may require of
 - (i) the qualifications and competence of the applicant for or holder of the certificate or approval or of the employees of the applicant for or holder of the certificate or approval;
 - (ii) the facilities, including suppliers' or sub-contractors' facilities, at the disposal of the applicant for or holder of the certificate or approval; or
 - (iii) the maintenance data, documents or reports in connection with the activities to which the certificate or approval relates.

(4) The holder of a certificate or an approval issued under this paragraph shall, at all times, comply with the conditions contained in such certificate or approval.".

Amendment of paragraph 9

- **5.** Paragraph 9(3) of the principal Order is amended by deleting sub-paragraph (c) and substituting the following sub-paragraph:
 - "(c) the holder of an aircraft maintenance licence granted under the law of any country notified by the Chief Executive, in accordance with the privileges of the rating endorsed thereon and subject to any conditions that the Chief Executive may impose;".

Amendment of paragraph 10

- **6.** Paragraph 10(4) of the principal Order is amended by deleting sub-paragraphs (c) and (d) and substituting the following sub-paragraphs:
 - "(c) the holder of an aircraft maintenance licence granted under the law of any country notified by the Chief Executive, in accordance with the privileges of the rating endorsed thereon and subject to any conditions that he may impose;
 - (d) the holder of a certificate or a written approval issued by the Chief Executive in accordance with paragraph 8A;".

- 7. Paragraph 14(2) of the principal Order is amended by deleting sub-paragraph (*b*) and substituting the following sub-paragraph:
 - "(b) unless the particulars of any permission granted pursuant to sub-paragraph (1) are made available to the commander of the aircraft to enable him to determine whether he can comply with paragraph 31(b)(ii)."

Deletion and substitution of paragraph 17A

8. Paragraph 17A of the principal Order is deleted and the following paragraph substituted therefor:

"Compliance with Singapore Airworthiness Requirements (SAR)

- 17A.—(1) The Chief Executive may, from time to time, in such manner as he thinks fit, issue the Singapore Airworthiness Requirements (SAR) containing the requirements, as determined by the Chief Executive, that are to be complied with by any of the following persons in any particular circumstances, in addition to any other obligation that is imposed on such person under this Order:
 - (a) any applicant for, or holder of, a certificate of registration referred to in paragraph 4;
 - (b) any applicant for, or holder of, a Certificate of Airworthiness referred to in paragraph 7;
 - (c) any applicant for, or holder of, a certificate or other form of written approval referred to in paragraph 8 or 8A;
 - (d) any person who is approved or authorised to issue a certificate of maintenance review under paragraph 9 or a certificate of release to service under paragraph 10;
 - (e) any applicant for, or holder of, an aircraft maintenance licence referred to in paragraph 11;
 - (f) any person who is authorised to conduct any examination or test or who is approved to provide any course of training or instruction, under paragraph 11; and
 - (g) any applicant for, or holder of, an air operator certificate referred to in paragraph 87.
- (2) The Chief Executive may, either generally or for such time as he may specify, waive the application of any provision of the Singapore Airworthiness Requirements (SAR) issued under this

paragraph in respect of any person referred to in sub-paragraph (1).".

Amendment of paragraph 20

- 9. Paragraph 20 of the principal Order is amended
 - (a) by deleting the words "prescribed medication" in sub-paragraph (7)(d) and substituting the words "any medical prescription";
 - (b) by deleting the words "flight simulator" in sub-paragraph (12) and substituting the words "flight simulation training device";
 - (c) by deleting sub-paragraph (d) of sub-paragraph (13) and substituting the following sub-paragraph:
 - "(d) approve the use of a flight simulation training device by any person approved under sub-paragraph (c) to provide any course of flight training or instruction."; and
 - (d) by deleting sub-paragraph (14) and substituting the following sub-paragraph:
 - "(14) Any person, being an applicant for or the holder of any licence referred to in this paragraph and any person granted an approval under sub-paragraph (13)(c) or (d) shall comply with the relevant requirements contained in the Singapore Air Safety Publication (SASP) issued by the Chief Executive and any amendment thereto."

- **10.** Paragraph 25(2) of the principal Order is amended by deleting sub-paragraph (*b*) and substituting the following sub-paragraph:
 - "(b) Each operations manual shall contain all such information and instructions as may be necessary to enable the operating staff to perform their duties as such including, in particular, the information and

instructions necessary to comply with the requirements specified in the Air Operator Certificate Requirements (AOCR).".

Amendment of paragraph 29

- 11. Paragraph 29 of the principal Order is amended
 - (a) by deleting sub-paragraph (1) and substituting the following sub-paragraph:
 - "(1) No Singapore aircraft shall be flown for the purpose of public transport unless such requirements as are specified in the Fifth Schedule in respect of its weight and related performance have been complied with."; and
 - (b) by deleting the words "power units" in sub-paragraph (5) and substituting the word "engines".

New Part VA

12. The principal Order is amended by inserting, immediately after paragraph 50, the following Part:

"PART VA

GENERAL AVIATION OPERATIONS

General aviation operations

- **50A.**—(1) In this Part, unless the context otherwise requires
 - "general aviation operations" means the operation of an aircraft for any purpose other than for public transport or aerial work;
 - "Singapore General Aviation Requirements (SGAR)" means the requirements contained in the Singapore General Aviation Requirements issued under this Part.
- (2) The Chief Executive may, in such manner as he thinks fit, issue the Singapore General Aviation Requirements (SGAR) containing the requirements, as determined by the Chief Executive, that are to be complied with by the owner, operator or pilot-in-command of a Singapore aircraft used in any general

aviation operations in addition to any other obligation that is imposed on such person under this Order.

(3) The Chief Executive may, either generally or for such period as he may specify, waive the application of any provision of the Singapore General Aviation Requirements (SGAR) issued under this paragraph in respect of any person referred to in sub-paragraph (2).".

- 13. Paragraph 51 of the principal Order is amended
 - (a) by deleting the definition of "aircraft" in sub-paragraph (1) and substituting the following definition:
 - ""aircraft" means
 - (a) a subsonic jet aeroplane;
 - (b) a supersonic aeroplane;
 - (c) a propeller-driven aeroplane having a maximum total weight authorised of less than 8,618 kg, except that which is designed exclusively for agricultural, fire-fighting or aerobatic purposes;
 - (d) a propeller-driven aeroplane having a maximum total weight authorised of 8,618 kg or more; or
 - (e) a helicopter other than a helicopter that is designed exclusively for agricultural or fire-fighting purposes or for the purpose of carrying an external load;":
 - (b) by deleting the full-stop at the end of the definition of "noise certificate" in sub-paragraph (1) and substituting a semi-colon, and by inserting immediately thereafter the following definitions:

- ""State of Design" means the State having jurisdiction over the organisation responsible for the type design of an aircraft;
 - "Type Certificate" means a document issued by a State of Design to define the design of an aircraft type and to certify that the design complies with the appropriate airworthiness requirements of that State.";
- (c) by deleting sub-paragraph (i) of sub-paragraph (3)(a) and substituting the following sub-paragraph:
 - "(i) issued by the Chief Executive under sub-paragraph (4);"; and
- (*d*) by deleting sub-paragraphs (4) and (5) and substituting the following sub-paragraphs:
 - "(4) The Chief Executive may, subject to such conditions as he thinks fit, issue a noise certificate in respect of any Singapore aircraft if—
 - (a) the State of Design in respect of the aircraft type of that aircraft has included in the flight manual or the Type Certificate a statement that the aircraft type conforms with the relevant standards in respect of noise contained in the Annex;
 - (b) a noise certificate has been issued in respect of that aircraft by the State of Design; or
 - (c) the Chief Executive is satisfied, on the basis of any relevant documents, that the aircraft conforms with the relevant standards in respect of noise contained in the Annex.
 - (5) On or after 15th May 2010, any person who requires a noise certificate in respect of a Singapore aircraft shall make an application to the Chief Executive in writing and such application shall include or be accompanied by such particulars and

evidence relating to the aircraft, including any document specified in sub-paragraph (4), as the Chief Executive may require to enable him to properly determine whether a noise certificate may be issued in respect of that aircraft.".

Amendment of paragraph 52

- **14.** Paragraph 52 of the principal Order is amended by deleting sub-paragraph (3) and substituting the following sub-paragraph:
 - "(3) In this Part, unless the context otherwise requires
 - "day" means a continuous period of 24 hours beginning at midnight;
 - "fatigue" means a physiological state of reduced mental or physical performance resulting from sleep loss, extended wakefulness or physical activity that can impair a crew member's alertness and ability to safely operate an aircraft or perform safety related duties;
 - "flight time", in relation to any person, means all time spent by that person in an aircraft whether or not registered in Singapore (other than an aircraft of which the maximum total weight authorised does not exceed 1,600 kg and which is not flying for the purpose of public transport or aerial work) while it is in flight and he is carried therein as a member of the crew thereof."

- **15.** Paragraph 53(1) of the principal Order is amended
 - (a) by deleting sub-paragraphs (a) and (b) and substituting the following sub-paragraphs:
 - "(a) the operator has established a scheme for the management of fatigue for every person flying in that aircraft as a member of its crew;
 - (b) the scheme is approved by the Chief Executive;"; and

(b) by deleting the word "he" in sub-paragraph (d) and substituting the words "the operator".

Deletion and substitution of paragraph 62

16. Paragraph 62 of the principal Order is deleted and the following paragraph substituted therefor:

"Rules of the Air

- **62.**—(1) The Rules of the Air for the purposes of this paragraph shall consist of
 - (a) the provisions of the rules of the air in Annex 2 to the Chicago Convention as set out in Part I of the Eleventh Schedule (except 3.8.1 of Chapter 3 and 1.1, 1.2 and 1.3 of Appendix 2 thereof); and
 - (b) the provisions as set out in Part II of that Schedule.
- (2) Every person and every aircraft shall comply with the Rules of the Air as may be applicable to that person or aircraft in the circumstances of the case.
- (3) Subject to sub-paragraph (4), it shall be an offence to contravene, to permit the contravention of, or to fail to comply with, the Rules of the Air.
- (4) It shall be lawful for the Rules of the Air to be departed from
 - (a) in circumstances that render such departure absolutely necessary in the interests of safety; or
 - (b) to the extent necessary for complying with the law of any country other than Singapore within which the aircraft then is.
- (5) If any departure from the Rules of the Air is made in accordance with sub-paragraph (4), the pilot-in-command of the aircraft shall cause written particulars of the departure, and of the circumstances giving rise to it, to be given within 10 days thereafter to the competent authority of the country in whose territory the departure was made or if the departure was made over the high seas, to the Chief Executive.

- (6) Nothing in the Rules of the Air shall exonerate any person from the consequence of any neglect in the use of lights or signals or of the neglect of any precautions required by ordinary aviation practice or by the special circumstances of the case.
- (7) The Chief Executive may for the purpose of promoting the safety of the aircraft make regulations as to special signals and other communications to be made by or on an aircraft, as to the course on which and the height at which an aircraft shall fly and as to any other precautions to be observed in relation to the navigation and control of aircraft which the Chief Executive may consider expedient for the purpose aforesaid and no aircraft shall fly in contravention of any such regulations.".

Amendment of paragraph 62E

17. Paragraph 62E(1) of the principal Order is amended by deleting the words "prescribed medication" in sub-paragraph (d) and substituting the words "any medical prescription".

Amendment of paragraph 79

18. Paragraph 79 of the principal Order is amended by deleting the words "prescribing anything which under this Order is to be prescribed; and the expression "prescribe" shall be construed accordingly" and substituting the words "carrying out the purposes and provisions of this Order".

Amendment of paragraph 83

19. Paragraph 83(3) of the principal Order is amended by deleting the words "paragraph 62(1)" and substituting the words "paragraph 62(2)".

Amendment of paragraph 87

20. Paragraph 87(5) of the principal Order is amended by inserting, immediately after the words "Air Operator Certificate Requirements (AOCR)", the words "issued by the Chief Executive".

Amendment of paragraph 88

- **21.** Paragraph 88 of the principal Order is amended
 - (a) by deleting sub-paragraph (1) and substituting the following sub-paragraph:
 - "(1) Subject to this paragraph, any person who
 - (a) is the holder of an air operator certificate granted under paragraph 87;
 - (b) is the holder of any certificate or other form of written approval granted under paragraph 8;
 - (c) is the holder of any certificate or other form of written approval granted under paragraph 8A;
 - (d) may issue a certificate of maintenance review under paragraph 9 or a certificate of release to service under paragraph 10;
 - (e) is the owner, operator or pilot-in-command of a Singapore aircraft used in any general aviation operations; or
 - (f) is the holder of an aerodrome certificate granted under paragraph 67,

shall —

- (i) make a report to the Chief Executive of any reportable occurrence of which he knows and which is of such a description specified in the relevant document referred to in sub-paragraph (2A), within such time as is specified in that document for the making of such a report; and
- (ii) furnish to the Chief Executive such information which is in his possession or control and which relates to any reportable occurrence which has been reported by him

- or by another person, within such time and by such means as are specified in a notice in writing served upon him by the Chief Executive."; and
- (b) by inserting, immediately after sub-paragraph (2), the following sub-paragraph:
 - "(2A) The following documents are the relevant documents for the purposes of sub-paragraph (1)(i):
 - (a) in the case of a holder of an air operator certificate granted under paragraph 87, the Air Operator Certificate Requirements (AOCR);
 - (b) in the case of a person who is a holder of any certificate or other form of written approval granted under paragraph 8, that part of the Singapore Airworthiness Requirements (SAR) known as SAR 21 or SAR 145, as may be applicable in respect of that person;
 - (c) in the case of a person who is a holder of any certificate or other form of written approval granted under paragraph 8A or who may issue a certificate of release to service under paragraph 10, that part of the Singapore Airworthiness Requirements (SAR) known as SAR 145;
 - (d) in the case of a person who may issue a certificate of maintenance review under paragraph 9, the Singapore Airworthiness Requirements (SAR);
 - (e) in the case of a person who is the owner, operator or pilot-in-command of a Singapore aircraft used in any general aviation operations under paragraph 50A,

- the Singapore General Aviation Requirements (SGAR); and
- (f) in the case of a holder of an aerodrome certificate granted under paragraph 67, the Manual of Aerodrome Standards.".

New paragraphs 88A to 88D

22. The principal Order is amended by inserting, immediately after paragraph 88, the following paragraphs:

"Directives

- **88A.**—(1) The Chief Executive may, from time to time, issue a directive requiring any person, class of persons or all persons holding any certificate, licence, approval, permission, exemption, authorisation or other document granted or issued under this Order to do, or not to do, such things which are specified in the directive or which are of a description as specified therein.
- (2) A directive issued by the Chief Executive under sub-paragraph (1)
 - (a) shall take effect at such time, being the earliest practicable time, as is specified by or under that directive; and
 - (b) may, at any time, be revoked by the Chief Executive, whether in whole or in part, or whether in respect of any person, class of persons or all persons to whom the directive applies.
- (3) Any person to whom a directive is issued under sub-paragraph (1) shall comply with the directive.

Advisory circulars

88B.—(1) The Chief Executive may, from time to time, issue advisory circulars on any aspect of safety in civil aviation, including any aspect relating to —

- (a) the safety of any aircraft operation in Singapore and the operation of Singapore aircraft outside Singapore;
- (b) the inspection, overhaul, repair, replacement or modification of aircraft or aircraft components;
- (c) any matter relating to persons issued with any licence under this Order; or
- (d) the operation and management of an aerodrome.
- (2) The Chief Executive shall publish each advisory circular in any way the Chief Executive thinks fit, except that failure to comply with this paragraph in respect of any advisory circular shall not invalidate the advisory circular.

Units of Measurement

- **88C.**—(1) The Chief Executive may, in such manner as he thinks fit, publish a Manual of Standards Units of Measurement to be used in Air and Ground Operations containing such specifications on units of measurement in conformance with Annex 5 to the Chicago Convention.
- (2) Any person involved in any aspect of international civil aviation air and ground operations in Singapore shall comply with the applicable specifications contained in the Manual of Standards Units of Measurement to be used in Air and Ground Operations issued under sub-paragraph (1).

Exemption from Requirements and Manuals of Standards

- **88D.** The Chief Executive may, if the circumstances require, exempt from any of the provisions of the following Requirements or Manuals of Standards any aircraft or persons or classes of aircraft or persons, or any aerodrome, as the case may be, either absolutely or subject to such conditions as he thinks fit:
 - (a) the Singapore Airworthiness Requirements (SAR);
 - (b) the Singapore Air Safety Publication (SASP);
 - (c) the Air Operator Certificate Requirements (AOCR);

- (d) the Singapore General Aviation Requirements (SGAR);
- (e) the Manual of Standards Units of Measurement to be used in Air and Ground Operations.".

Amendment of Fifth Schedule

- 23. The Fifth Schedule to the principal Order is amended
 - (a) by deleting the words "and 12(2)" in the Schedule reference and substituting the words ", 12(2) and 29(1)";
 - (b) by deleting the words "power units inoperative and the remaining power unit or units" in item 2(e)(i) in paragraph 4 and substituting the words "engines inoperative and the remaining engine or engines";
 - (c) by deleting the words "Scale B(iv)" in paragraph (iii)(a) under Scale A in paragraph 5 and substituting the words "Scale B(xii)";
 - (d) by deleting the words "Scale B(vi)" in paragraph (iii)(b) under Scale A in paragraph 5 and substituting the words "Scale B(xiv)";
 - (e) by deleting paragraphs (i) to (vi) under Scale B in paragraph 5 and substituting the following paragraphs:
 - "(i) An aeroplane shall be equipped with accessible and adequate medical supplies including the following:
 - (a) one or more first aid kits;
 - (b) in the case of aeroplanes operating for the purpose of public transport and required to carry cabin crew as part of its operating crew, one universal precaution kit (or 2 universal precaution kits if the aircraft is authorised to carry more than 250 passengers) for the use of cabin crew members in managing incidents of ill health associated with a case of a suspected communicable disease, or in the case of illness involving contact with body fluids; and
 - (c) in the case of aeroplanes operating for the purpose of public transport of passengers with a maximum total weight authorised exceeding 5,700 kg, one medical kit

for the use of medical doctors or other qualified persons in treating in-flight medical emergencies.

- (ii) A helicopter shall be equipped with accessible and adequate medical supplies including the following:
 - (a) one first aid kit; and
 - (b) in the case of helicopters operating for the purpose of public transport and required to carry cabin crew as part of its operating crew, one universal precaution kit for the use of cabin crew members in managing incidents of ill health associated with a case of suspected communicable disease, or in the case of illness involving contact with body fluids.
- (iii) The number of first aid kits set out in the right column in the table below shall be carried in every aeroplane which is authorised to carry the number of passengers set out in the left column:

Passenger	First-aid kits
0 - 100	1
101 - 200	2
201 - 300	3
301 – 400	4
401 - 500	5
More than 500	6

- (iv) Where an aeroplane is required to carry more than one first aid kit and universal precaution kit, these shall be distributed as evenly as practicable throughout the passenger cabins and should be readily accessible to cabin crew members.
- (v) The medical kit, when carried, shall be stored in a secure manner and in an appropriate location.
- (vi) The first aid kit shall include the following:
 - (a) list of contents of the first aid kit;
 - (b) antiseptic swabs (10/pack);
 - (c) bandage with adhesive strips;
 - (d) bandage gauze measuring 7.5 cm by 4.5 m;

- (e) triangular bandage with safety pins;
- (f) dressing for burns measuring 10 cm by 10 cm;
- (g) sterile dressing for compress measuring 7.5 cm by 12 cm;
- (h) sterile dressing gauze measuring 10.4 cm by 10.4 cm;
- (i) adhesive tape measuring 2.5 cm in a roll;
- (j) sterile strips (or equivalent adhesive strip);
- (k) hand cleanser or cleansing towelettes;
- (l) pad, shield or tape for the eye;
- (m) a pair of scissors measuring 10 cm;
- (n) adhesive surgical tape measuring 1.2 cm by 4.6 m;
- (o) splinter tweezers;
- (p) multiple pairs of disposable gloves;
- (q) non-mercury thermometers;
- (r) mouth to mouth resuscitation mask with one-way valve;
- (s) mild to moderate analgesic;
- (t) antiemetic;
- (u) nasal decongestant;
- (v) antacid;
- (w) antihistamine;
- (x) incident record form; and
- (y) a current edition of a first-aid manual.
- (vii) In addition to the number of universal precaution kits that are required to be carried in accordance with paragraph (i)(b), the operator shall make available on an aeroplane such additional kits as may be necessary during a period of increased public health risk, such as during an outbreak of a serious communicable disease having pandemic potential for the purpose of cleaning up any potentially infectious body contents such as blood, urine, vomit and faeces and to protect operating crew members who are assisting in the care of passengers with potentially infectious cases of suspected communicable disease.

(viii) A universal precaution kit shall include the following:

25

- (a) dry powder that can convert small liquid spill into a sterile granulated gel;
- (b) germicidal disinfectant for surface cleaning;
- (c) skin wipes;
- (d) face/eye mask (separate or combined);
- (e) disposable gloves;
- (f) protective apron;
- (g) large absorbent towel;
- (h) pick-up scoop with scraper;
- (i) bio-hazard disposal waste bag; and
- (*j*) instructions.
- (ix) The medical kit required under paragraph (i)(c) shall include the following medical supplies:
 - (a) list of contents of the medical kit;
 - (b) stethoscope;
 - (c) sphygmomanometer (electronic preferred);
 - (d) 3 different sizes of oropharyngeal airways;
 - (e) syringes in the appropriate range of sizes;
 - (f) needles in the appropriate range of sizes;
 - (g) intravenous catheters in the appropriate range of sizes;
 - (h) antiseptic wipes;
 - (i) disposable gloves;
 - (j) needle disposal box;
 - (k) urinary catheter;
 - (1) system for delivering intravenous fluids;
 - (m) venous tourniquet;
 - (n) sponge gauze;
 - (o) adhesive tape;
 - (p) surgical mask;

- (q) emergency tracheal catheter or a large gauge intravenous cannula;
- (r) umbilical cord clamp;
- (s) non-mercury thermometers;
- (t) basic life support cards;
- (u) bag-valve mask;
- (v) flashlight and batteries; and
- (w) oral and injectable drugs as follows:
 - (A) Epinephrine 1:1000;
 - (B) Antihistamine injectable;
 - (C) Dextrose 50% (or equivalent) injectable: 50ml;
 - (D) Nitroglycerin tablets, or spray;
 - (E) Major analgesic;
 - (F) Sedative anticonvulsant injectable;
 - (G) Antiemetic injectable;
 - (H) Bronchial dilator inhaler;
 - (I) Atropine injectable;
 - (J) Adrenocortical steroid injectable;
 - (K) Diuretic injectable;
 - (L) Medication for postpartum bleeding;
 - (M) Sodium chloride 0.9% (minimum 250 ml);
 - (N) Acetyl salicylic acid (aspirin) for oral use; and
 - (O) Oral beta blocker.
- (x) If a cardiac monitor is available (with or without an AED), epinephrine 1:10000 (can be a dilution of epinephrine 1:1000) shall be added to the list of drugs set out in paragraph (ix)(w).
- (xi) In the case of a flying machine used for the public transport of passengers in which, while the flying machine is at rest on the ground, the sill of any external door intended for the disembarkation of passengers, whether normally or in an emergency —

- (a) is more than 1.82 metres from the ground when the under-carriage of the machine is in the normal position for taxiing; or
- (b) would be more than 1.82 metres from the ground if the under-carriage or any part thereof should collapse, break or fail to function,

the flying machine shall be equipped with an apparatus which is readily available for use at each such door consisting of a device or devices which will enable passengers to reach the ground safely in an emergency while the flying machine is on the ground, and which can be readily fixed in position for use.

- (xii) For all aircraft on all flights a safety harness shall be provided for each flight crew member seat in place of the safety belt referred to under Scale A. The safety harness shall incorporate a device which will automatically restrain the occupant's torso in the event of rapid deceleration or incapacitation of the occupant.
- *Note 1*: Depending on the design, the lock on an inertia reel device may suffice for this purpose.
- *Note 2*: Safety harness includes shoulder straps and seat belt which may be used independently.
- (xiii) If the commander cannot, from his own seat, see all the passengers' seats in the aircraft, the aircraft shall be equipped with a means of indicating to the passengers that seat belts or harnesses should be fastened.
- (xiv) A forward or rearward facing (within 15° of the longitudinal axis of the aircraft) seat, fitted with a safety harness shall be provided for the use of each cabin crew member specified in paragraph 18(8) of the Order, and shall be located near floor level and emergency exits."; and
- (f) by deleting paragraph (iii) under Part I of Scale K1 in paragraph 5 and substituting the following paragraph:
 - "(iii) The quantity of oxygen required for the purpose of complying with paragraphs (i) and (ii) of this Part of this Scale shall be computed in accordance with the information and instructions relating thereto as specified in the operations manual relating to the aircraft."

Amendment of Sixth Schedule

24. The Sixth Schedule to the principal Order is amended by deleting Scale B in paragraph 3 and substituting the following Scale:

"Scale B.

Such radio equipment capable of enabling the aircraft to be navigated on the intended route and approved by the Chief Executive under paragraph 13(5) of the Order.".

Amendment of Eighth Schedule

- **25.** The Eighth Schedule to the principal Order is amended
 - (a) by deleting sub-paragraph (a) under "Privileges" in item 1 (Student Pilots) in Part A and substituting the following sub-paragraph:
 - "(a) shall entitle the holder to fly as pilot-in-command of an aircraft for the purpose of becoming qualified for the grant or renewal of a pilot's licence provided that
 - (i) the holder is above the age of 16½ years; and
 - (ii) the holder does not fly the aircraft unless under the supervision of, or with the authority of, a person holding a pilot's licence granted under this Order, being a licence which includes a flying instructor's rating or an assistant flying instructor's rating entitling him to give instructions in flying the type of aircraft to be flown;";
 - (b) by inserting, immediately after sub-paragraph (c) under "Privileges" in item 1 (Student Pilots) in Part A, the following sub-paragraph:
 - "(ca) shall not entitle the holder to fly on a solo flight to a foreign Contracting State as pilot-in-command of an aircraft unless there is a special or general arrangement made between Singapore and that Contracting State;";
 - (c) by deleting the words "an instrument meteorological conditions rating (aeroplanes), and" under "Privileges" in item 2 (Aeroplane Pilots) in Part A relating to "Commercial Pilot's Licence (Aeroplanes)";

(d) by deleting the following words:

"Minimum age — 18 years.

Maximum period of validity — 24 months."

in item 6 (Other Flight Crew) in Part A relating to "Flight Radiotelephony Operator's Licence" and substituting the following words:

"Minimum age — 16 years.

Maximum period of validity — Where the holder of the licence is also the holder of a pilot's licence, the period of validity that is stipulated in the pilot's licence. In any other case, 24 months.";

- (e) by deleting the words "25 months" in the sub-paragraph relating to "Flying Instructor's Rating" in paragraph 1 of Part B and substituting the words "24 months"; and
- (f) by deleting the words "chief executive officer" in sub-paragraph (c) of sub-paragraph "Type ratings" relating to "Assistant Flying Instructor's Rating" in paragraph 1 of Part B and substituting the words "Chief Executive".

Amendment of Ninth Schedule

- **26.** The Ninth Schedule to the principal Order is amended
 - (a) by deleting Part A; and
 - (b) by deleting the words "flight simulator" in paragraph 1(2)(b) and (e)(i) and (ii) and (6) (definition of "approved") of Part B and substituting in each case the words "flight simulation training device".

Amendment of Tenth Schedule

- **27.** The Tenth Schedule to the principal Order is amended
 - (a) by deleting paragraphs 1 to 4A and substituting the following paragraphs:
 - "1. On a flight for the purpose of public transport —

Documents A, B, C, D, E, F, G, H, K and Q and, if the flight is international air navigation, Documents O and P.

- 2. On a flight for the purpose of aerial work
 - Documents A, B, C, D, E, F, G and Q and, if the flight is international air navigation, Documents I, O and P.
- 3. On a flight for a purpose other than public transport or aerial work
 - Documents A, B, C, G and Q and, if the flight is international air navigation, Documents I, O and P.
- 4. On a flight made in accordance with the terms of a permission granted to the operator pursuant to paragraph 14 of the Order, in addition to the documents specified in paragraph 1, 2 or 3, as the case may be, and in paragraph 4A, 4B or 4C, if applicable —

Document J.

4A. On a flight on an aircraft as defined in paragraph 51 of the Order, in addition to the documents specified in paragraph 1, 2 or 3, as the case may be, and in paragraph 4, 4B or 4C, if applicable —

Document L.

4B. On a flight by an aircraft operating under an agreement for a lease, charter or interchange or any similar arrangement referred to in paragraph 2(6)(b) of the Order, in addition to the documents specified in paragraph 1, 2 or 3, as the case may be, and in paragraph 4, 4A or 4C, if applicable —

Document M.

4C. On a flight by an aircraft where the State in which the aircraft is registered has, by agreement with the State of the operator, agreed to transfer to the State of the operator its functions and duties as State of registry in respect of the aircraft (referred to as the transfer agreement), in addition to the documents specified in paragraph 1, 2 or 3, as the case may be, and in paragraph 4, 4A or 4B, if applicable —

Document N.

4D. On a flight by a Singapore aircraft, where the responsibilities, functions and duties of the State of registry in respect of that aircraft have been transferred to another Contracting State under an agreement referred to in paragraph 2(6)(c) of the Order, if the aircraft is to enter the airspace of any other Contracting State which —

- (a) is not a party to the Protocol relating to an amendment to the Chicago Convention (in respect of Article 83bis) signed at Montreal on 6th October 1980; or
- (b) is a party to that Protocol but has not been duly informed of the agreement referred to in paragraph 2(6)(c) of the Order between Singapore and the first-mentioned Contracting State —

Documents A, B and C as issued or validated in accordance with this Order.";

- (b) by deleting the definitions of "J" and "K" in paragraph 5 and substituting the following definitions:
 - ""J" means the permission, if any, granted in respect of the aircraft pursuant to paragraph 14 of the Order except that, with the permission in writing of the Chief Executive, which may be granted subject to such conditions as he thinks fit, an aircraft to which paragraph 25 of the Order applies need not carry such permission if it carries an operations manual which includes the particulars specified in the Air Operator Certificate Requirements (AOCR);
 - "K" means a certified true copy of the air operator certificate issued under paragraph 87 of the Order and a copy of its associated operations specifications;";
- (c) by inserting, immediately after the definition of "L" in paragraph 5, the following definitions:
 - ""M" means a certified true copy of the agreement for the lease, charter or interchange or similar arrangement referred to in paragraph 2(6)(b) of the Order for an aircraft:
 - "N" means a certified true copy of the transfer agreement referred to in paragraph 2(6)(c) of the Order;
 - "O" means a list of passengers' names and their places of embarkation and destination;
 - "P" means a cargo manifest with detailed declarations of the cargo carried under the manifest;
 - "Q" means a journey log, or an equivalent document, setting out the following information, if not already recorded in Document F:

I — Aeroplane nationality and registration.

II — Date.

III — Names of crew members.

IV — Duty assignments of crew members.

V — Place of departure.

VI — Place of arrival.

VII — Time of departure.

VIII — Time of arrival.

IX — Hours of flight.

X — Nature of flight (private, aerial work, scheduled or non-scheduled).

XI — Incidents, observations, if any.

XII — Signature of person in charge;

": and

(d) by deleting the full-stop at the end of the definition of "International air navigation" in paragraph 5 and substituting a semi-colon, and by inserting immediately thereafter the following definition:

""operations specifications" means the authorisations, conditions and limitations associated with the air operator certificate and subject to the conditions in the operations manual."

Deletion and substitution of Eleventh Schedule

28. The Eleventh Schedule to the principal Order is deleted and the following Schedule substituted therefor:

"ELEVENTH SCHEDULE

Paragraph 62

PART I INTERNATIONAL STANDARDS

CHAPTER 1. DEFINITIONS

- When the following terms are used in the International Standards for Rules of the Air, they have the following meanings:
- **Acrobatic flight.** Manoeuvres intentionally performed by an aircraft involving an abrupt change in its attitude, an abnormal attitude, or an abnormal variation in speed.
- **ADS-C agreement.** A reporting plan which establishes the conditions of ADS-C data reporting (i.e. data required by the air traffic services unit and frequency of ADS-C reports which have to be agreed to prior to using ADS-C in the provision of air traffic services).
- **Advisory airspace.** An airspace of defined dimensions, or designated route, within which air traffic advisory service is available.
- Advisory route. A designated route along which air traffic advisory service is available.
- **Aerodrome.** A defined area on land or water (including any buildings, installations and equipment) intended to be used either wholly or in part for the arrival, departure and surface movement of aircraft.
- Aerodrome control service. Air traffic control service for aerodrome traffic.
- **Aerodrome control tower.** A unit established to provide air traffic control service to aerodrome traffic.
- **Aerodrome traffic.** All traffic on the manoeuvring area of an aerodrome and all aircraft flying in the vicinity of an aerodrome.
- **Aerodrome traffic zone.** An airspace of defined dimensions established around an aerodrome for the protection of aerodrome traffic.
- **Aeronautical Information Publication (AIP).** A publication issued by or with the authority of a State and containing aeronautical information of a lasting character essential to air navigation.
- Aeronautical station (RR S1.81). A land station in the aeronautical mobile service. In certain instances, an aeronautical station may be located, for example, on board a ship or on a platform at sea.

- **Aeroplane.** A power-driven heavier-than-air aircraft, deriving its lift in flight chiefly from aerodynamic reactions on surfaces which remain fixed under given conditions of flight.
- Airborne collision avoidance system (ACAS). An aircraft system based on secondary surveillance radar (SSR) transponder signals which operates independently of ground-based equipment to provide advice to the pilot on potential conflicting aircraft that are equipped with SSR transponders.
- *Aircraft.* Any machine that can derive support in the atmosphere from the reactions of the air other than the reactions of the air against the earth's surface.
- **Air-ground control radio station.** An aeronautical telecommunication station having primary responsibility for handling communications pertaining to the operation and control of aircraft in a given area.
- *Air-taxiing.* Movement of a helicopter/VTOL above the surface of an aerodrome, normally in ground effect and at a ground speed normally less than 37 km/h (20 kt).
- Air traffic. All aircraft in flight or operating on the manoeuvring area of an aerodrome.
- *Air traffic advisory service.* A service provided within advisory airspace to ensure separation, in so far as practical, between aircraft which are operating on IFR flight plans.
- Air traffic control clearance. Authorization for an aircraft to proceed under conditions specified by an air traffic control unit.
- Air traffic control service. A service provided for the purpose of:
 - (a) preventing collisions:
 - (1) between aircraft, and
 - (2) on the manoeuvring area between aircraft and obstructions, and
 - (b) expediting and maintaining an orderly flow of air traffic.
- *Air traffic control unit.* A generic term meaning variously, area control centre, approach control unit or aerodrome control tower.
- *Air traffic service.* A generic term meaning variously, flight information service, alerting service, air traffic advisory service, air traffic control service (area control service, approach control service or aerodrome control service).
- Air traffic services airspaces. Airspaces of defined dimensions, alphabetically designated, within which specific types of flights may operate and for which air traffic services and rules of operation are specified.

- *Air traffic services reporting office.* A unit established for the purpose of receiving reports concerning air traffic services and flight plans submitted before departure.
- *Air traffic services unit.* A generic term meaning variously, air traffic control unit, flight information centre or air traffic services reporting office.
- Airway. A control area or portion thereof established in the form of a corridor.
- **Alerting service.** A service provided to notify appropriate organizations regarding aircraft in need of search and rescue aid, and assist such organizations as required.
- **Alternate aerodrome.** An aerodrome to which an aircraft may proceed when it becomes either impossible or inadvisable to proceed to or to land at the aerodrome of intended landing. Alternate aerodromes include the following:
- *Take-off alternate*. An alternate aerodrome at which an aircraft can land should this become necessary shortly after take-off and it is not possible to use the aerodrome of departure.
- *En-route alternate.* An aerodrome at which an aircraft would be able to land after experiencing an abnormal or emergency condition while en route.
- ETOPS en-route alternate. A suitable and appropriate alternate aerodrome at which an aeroplane would be able to land after experiencing an engine shutdown or other abnormal or emergency condition while en route in an ETOPS operation.
- Destination alternate. An alternate aerodrome to which an aircraft may proceed should it become either impossible or inadvisable to land at the aerodrome of intended landing.
- *Altitude.* The vertical distance of a level, a point or an object considered as a point, measured from mean sea level (MSL).
- Approach control service. Air traffic control service for arriving or departing controlled flights.
- **Approach control unit.** A unit established to provide air traffic control service to controlled flights arriving at, or departing from, one or more aerodromes.
- Appropriate ATS authority. The relevant authority designated by the State responsible for providing air traffic services in the airspace concerned.

Appropriate authority.

- Regarding flight over the high seas: The relevant authority of the State of Registry.
- Regarding flight other than over the high seas: The relevant authority of the State having sovereignty over the territory being overflown.

- **Apron.** A defined area, on a land aerodrome, intended to accommodate aircraft for purposes of loading or unloading passengers, mail or cargo, fuelling, parking or maintenance.
- *Area control centre.* A unit established to provide air traffic control service to controlled flights in control areas under its jurisdiction.
- Area control service. Air traffic control service for controlled flights in control areas.
- **Area navigation** (RNAV). A method of navigation which permits aircraft operation on any desired flight path within the coverage of ground- or space-based navigation aids or within the limits of the capability of self-contained aids, or a combination of these.
- **ATS route.** A specified route designed for channelling the flow of traffic as necessary for the provision of air traffic services.
- Automatic dependent surveillance broadcast (ADS-B). A means by which aircraft, aerodrome vehicles and other objects can automatically transmit and/or receive data such as identification, position and additional data, as appropriate, in a broadcast mode via a data link.
- Automatic dependent surveillance contract (ADS-C). A means by which the terms of an ADS-C agreement will be exchanged between the ground system and the aircraft, via a data link, specifying under what conditions ADS-C reports would be initiated, and what data would be contained in the reports.
- *Ceiling.* The height above the ground or water of the base of the lowest layer of cloud below 6 000 metres (20 000 feet) covering more than half the sky.
- **Changeover point.** The point at which an aircraft navigating on an ATS route segment defined by reference to very high frequency omnidirectional radio ranges is expected to transfer its primary navigational reference from the facility behind the aircraft to the next facility ahead of the aircraft.
- Clearance limit. The point to which an aircraft is granted an air traffic control clearance.
- **Control area.** A controlled airspace extending upwards from a specified limit above the earth.
- **Controlled aerodrome.** An aerodrome at which air traffic control service is provided to aerodrome traffic.
- **Controlled airspace.** An airspace of defined dimensions within which air traffic control service is provided in accordance with the airspace classification.
- Controlled flight. Any flight which is subject to an air traffic control clearance.

- Controller-pilot data link communications (CPDLC). A means of communication between controller and pilot, using data link for ATC communications.
- **Control zone.** A controlled airspace extending upwards from the surface of the earth to a specified upper limit.
- *Cruise climb.* An aeroplane cruising technique resulting in a net increase in altitude as the aeroplane mass decreases.
- Cruising level. A level maintained during a significant portion of a flight.
- *Current flight plan.* The flight plan, including changes, if any, brought about by subsequent clearances.
- **Danger area.** An airspace of defined dimensions within which activities dangerous to the flight of aircraft may exist at specified times.
- **Data link communications.** A form of communication intended for the exchange of messages via a data link.
- *Estimated off-block time.* The estimated time at which the aircraft will commence movement associated with departure.
- **Estimated time of arrival.** For IFR flights, the time at which it is estimated that the aircraft will arrive over that designated point, defined by reference to navigation aids, from which it is intended that an instrument approach procedure will be commenced, or, if no navigation aid is associated with the aerodrome, the time at which the aircraft will arrive over the aerodrome. For VFR flights, the time at which it is estimated that the aircraft will arrive over the aerodrome.
- **Expected approach time.** The time at which ATC expects that an arriving aircraft, following a delay, will leave the holding fix to complete its approach for a landing.
- *Filed flight plan.* The flight plan as filed with an ATS unit by the pilot or a designated representative, without any subsequent changes.
- *Flight crew member.* A licensed crew member charged with duties essential to the operation of an aircraft during a flight duty period.
- *Flight information centre.* A unit established to provide flight information service and alerting service.
- *Flight information region.* An airspace of defined dimensions within which flight information service and alerting service are provided.
- *Flight information service.* A service provided for the purpose of giving advice and information useful for the safe and efficient conduct of flights.

- *Flight level.* A surface of constant atmospheric pressure which is related to a specific pressure datum, 1 013.2 hectopascals (hPa), and is separated from other such surfaces by specific pressure intervals.
- *Flight plan.* Specified information provided to air traffic services units, relative to an intended flight or portion of a flight of an aircraft.
- Flight visibility. The visibility forward from the cockpit of an aircraft in flight.
- *Ground visibility*. The visibility at an aerodrome as reported by an accredited observer or by automatic systems.
- *Heading.* The direction in which the longitudinal axis of an aircraft is pointed, usually expressed in degrees from North (true, magnetic, compass or grid).
- *Height.* The vertical distance of a level, a point or an object considered as a point, measured from a specified datum.
- *IFR.* The symbol used to designate the instrument flight rules.
- IFR flight. A flight conducted in accordance with the instrument flight rules.
- *IMC*. The symbol used to designate instrument meteorological conditions.
- Instrument approach procedure. A series of predetermined manoeuvres by reference to flight instruments with specified protection from obstacles from the initial approach fix, or where applicable, from the beginning of a defined arrival route to a point from which a landing can be completed and thereafter, if a landing is not completed, to a position at which holding or en-route obstacle clearance criteria apply. Instrument approach procedures are classified as follows:
 - *Non-precision approach (NPA) procedure.* An instrument approach procedure which utilizes lateral guidance but does not utilize vertical guidance.
 - Approach procedure with vertical guidance (APV). An instrument approach procedure which utilizes lateral and vertical guidance but does not meet the requirements established for precision approach and landing operations.
 - Precision approach (PA) procedure. An instrument approach procedure using precision lateral and vertical guidance with minima as determined by the category of operation.
- *Instrument meteorological conditions.* Meteorological conditions expressed in terms of visibility, distance from cloud, and ceiling, less than the minima specified for visual meteorological conditions.
- **Landing area.** That part of a movement area intended for the landing or take-off of aircraft.
- **Level.** A generic term relating to the vertical position of an aircraft in flight and meaning variously, height, altitude or flight level.

- *Manoeuvring area.* That part of an aerodrome to be used for the take-off, landing and taxiing of aircraft, excluding aprons.
- *Movement area.* That part of an aerodrome to be used for the take-off, landing and taxiing of aircraft, consisting of the manoeuvring area and the apron(s).
- **Pilot-in-command.** The pilot designated by the operator, or in the case of general aviation, the owner, as being in command and charged with the safe conduct of a flight.
- *Pressure-altitude.* An atmospheric pressure expressed in terms of altitude which corresponds to that pressure in the Standard Atmosphere.
- **Problematic use of substances.** The use of one or more psychoactive substances by aviation personnel in a way that:
 - constitutes a direct hazard to the user or endangers the lives, health or welfare of others; and/or
 - causes or worsens an occupational, social, mental or physical problem or disorder.
- **Prohibited area.** An airspace of defined dimensions, above the land areas or territorial waters of a State, within which the flight of aircraft is prohibited.
- **Psychoactive substances.** Alcohol, opioids, cannabinoids, sedatives and hypnotics, cocaine, other psychostimulants, hallucinogens, and volatile solvents, whereas coffee and tobacco are excluded.
- **Radiotelephony.** A form of radiocommunication primarily intended for the exchange of information in the form of speech.
- **Repetitive flight plan (RPL).** A flight plan related to a series of frequently recurring, regularly operated individual flights with identical basic features, submitted by an operator for retention and repetitive use by ATS units.
- **Reporting point.** A specified geographical location in relation to which the position of an aircraft can be reported.
- **Restricted area.** An airspace of defined dimensions, above the land areas or territorial waters of a State, within which the flight of aircraft is restricted in accordance with certain specified conditions.
- **Runway.** A defined rectangular area on a land aerodrome prepared for the landing and take-off of aircraft.
- **Runway-holding position.** A designated position intended to protect a runway, an obstacle limitation surface, or an ILS/MLS critical/sensitive area at which taxiing aircraft and vehicles shall stop and hold, unless otherwise authorized by the aerodrome control tower.

- **Safety-sensitive personnel.** Persons who might endanger aviation safety if they perform their duties and functions improperly including, but not limited to, crew members, aircraft maintenance personnel and air traffic controllers.
- Signal area. An area on an aerodrome used for the display of ground signals.
- *Special VFR flight.* A VFR flight cleared by air traffic control to operate within a control zone in meteorological conditions below VMC.
- **Taxiing.** Movement of an aircraft on the surface of an aerodrome under its own power, excluding take-off and landing.
- *Taxiway.* A defined path on a land aerodrome established for the taxiing of aircraft and intended to provide a link between one part of the aerodrome and another, including:

Aircraft stand taxilane. A portion of an apron designated as a taxiway and intended to provide access to aircraft stands only.

Apron taxiway. A portion of a taxiway system located on an apron and intended to provide a through taxi route across the apron.

Rapid exit taxiway. A taxiway connected to a runway at an acute angle and designed to allow landing aeroplanes to turn off at higher speeds than are achieved on other exit taxiways thereby minimizing runway occupancy times.

- **Terminal control area.** A control area normally established at the confluence of ATS routes in the vicinity of one or more major aerodromes.
- **Total estimated elapsed time.** For IFR flights, the estimated time required from take-off to arrive over that designated point, defined by reference to navigation aids, from which it is intended that an instrument approach procedure will be commenced, or, if no navigation aid is associated with the destination aerodrome, to arrive over the destination aerodrome. For VFR flights, the estimated time required from take-off to arrive over the destination aerodrome.
- *Track.* The projection on the earth's surface of the path of an aircraft, the direction of which path at any point is usually expressed in degrees from North (true, magnetic or grid).
- *Traffic avoidance advice.* Advice provided by an air traffic services unit specifying manoeuvres to assist a pilot to avoid a collision.
- **Traffic information.** Information issued by an air traffic services unit to alert a pilot to other known or observed air traffic which may be in proximity to the position or intended route of flight and to help the pilot avoid a collision.
- *Transition altitude.* The altitude at or below which the vertical position of an aircraft is controlled by reference to altitudes.

Unmanned free balloon. A non-power-driven, unmanned, lighter-than-air aircraft in free flight.

41

VFR. The symbol used to designate the visual flight rules.

VFR flight. A flight conducted in accordance with the visual flight rules.

Visibility. Visibility for aeronautical purposes is the greater of:

the greatest distance at which a black object of suitable dimensions, situated near the ground, can be seen and recognized when observed against a bright background;

the greatest distance at which lights in the vicinity of 1 000 candelas can be seen and identified against an unlit background.

Visual meteorological conditions. Meteorological conditions expressed in terms of visibility, distance from cloud, and ceiling, equal to or better than specified minima.

VMC. The symbol used to designate visual meteorological conditions.

CHAPTER 2. APPLICABILITY OF THE RULES OF THE AIR

2.1 Territorial application of the rules of the air

- 2.1.1 The rules of the air shall apply to aircraft bearing the nationality and registration marks of a Contracting State, wherever they may be, to the extent that they do not conflict with the rules published by the State having jurisdiction over the territory overflown.
- 2.1.2 If, and so long as, a Contracting State has not notified the International Civil Aviation Organization to the contrary, it shall be deemed, as regards aircraft of its registration, to have agreed as follows:

For purposes of flight over those parts of the high seas where a Contracting State has accepted, pursuant to a regional air navigation agreement, the responsibility of providing air traffic services, the "appropriate ATS authority" referred to in this Annex is the relevant authority designated by the State responsible for providing those services.

2.2 Compliance with the rules of the air

The operation of an aircraft either in flight or on the movement area of an aerodrome shall be in compliance with the general rules and, in addition, when in flight, either with:

- a) the visual flight rules; or
- b) the instrument flight rules.

2.3 Responsibility for compliance with the rules of the air

2.3.1 Responsibility of pilot-in-command

The pilot-in-command of an aircraft shall, whether manipulating the controls or not, be responsible for the operation of the aircraft in accordance with the rules of the air, except that the pilot-in-command may depart from these rules in circumstances that render such departure absolutely necessary in the interests of safety.

2.3.2 Pre-flight action

Before beginning a flight, the pilot-in-command of an aircraft shall become familiar with all available information appropriate to the intended operation. Pre-flight action for flights away from the vicinity of an aerodrome, and for all IFR flights, shall include a careful study of available current weather reports and forecasts, taking into consideration fuel requirements and an alternative course of action if the flight cannot be completed as planned.

2.4 Authority of pilot-in-command of an aircraft

The pilot-in-command of an aircraft shall have final authority as to the disposition of the aircraft while in command.

2.5 Problematic use of psychoactive substances

No person whose function is critical to the safety of aviation (safety-sensitive personnel) shall undertake that function while under the influence of any psychoactive substance, by reason of which human performance is impaired. No such person shall engage in any kind of problematic use of substances.

CHAPTER 3. GENERAL RULES

3.1 Protection of persons and property

3.1.1 Negligent or reckless operation of aircraft

An aircraft shall not be operated in a negligent or reckless manner so as to endanger life or property of others.

3.1.2 Minimum heights

Except when necessary for take-off or landing, or except by permission from the appropriate authority, aircraft shall not be flown over the congested areas of cities, towns or settlements or over an open-air assembly of persons, unless at such a height as will permit, in the event of an emergency arising, a landing to be made without undue hazard to persons or property on the surface.

3.1.3 Cruising levels

The cruising levels at which a flight or a portion of a flight is to be conducted shall be in terms of:

- a) flight levels, for flights at or above the lowest usable flight level or, where applicable, above the transition altitude;
- b) altitudes, for flights below the lowest usable flight level or, where applicable, at or below the transition altitude.

3.1.4 Dropping or spraying

Nothing shall be dropped or sprayed from an aircraft in flight except under conditions prescribed by the appropriate authority and as indicated by relevant information, advice and/or clearance from the appropriate air traffic services unit.

3.1.5 Towing

No aircraft or other object shall be towed by an aircraft, except in accordance with requirements prescribed by the appropriate authority and as indicated by relevant information, advice and/or clearance from the appropriate air traffic services unit.

3.1.6 Parachute descents

Parachute descents, other than emergency descents, shall not be made except under conditions prescribed by the appropriate authority and as indicated by relevant information, advice and/or clearance from the appropriate air traffic services unit.

3.1.7 Acrobatic flight

No aircraft shall be flown acrobatically except under conditions prescribed by the appropriate authority and as indicated by relevant information, advice and/or clearance from the appropriate air traffic services unit.

3.1.8 Formation flights

Aircraft shall not be flown in formation except by prearrangement among the pilots-in-command of the aircraft taking part in the flight and, for formation flight in controlled airspace, in accordance with the conditions prescribed by the appropriate ATS authority(ies). These conditions shall include the following:

- a) the formation operates as a single aircraft with regard to navigation and position reporting;
- b) separation between aircraft in the flight shall be the responsibility of the flight leader and the pilots-in-command of the other aircraft in the flight and shall include periods of transition when aircraft

are manoeuvring to attain their own separation within the formation and during join-up and breakaway; and

c) a distance not exceeding 1 km (0.5 NM) laterally and longitudinally and 30 m (100 ft) vertically from the flight leader shall be maintained by each aircraft.

3.1.9 Unmanned free balloons

An unmanned free balloon shall be operated in such a manner as to minimize hazards to persons, property or other aircraft and in accordance with the conditions specified in Appendix 4.

3.1.10 Prohibited areas and restricted areas

Aircraft shall not be flown in a prohibited area, or in a restricted area, the particulars of which have been duly published, except in accordance with the conditions of the restrictions or by permission of the State over whose territory the areas are established.

3.2 Avoidance of collisions

Nothing in these rules shall relieve the pilot-in-command of an aircraft from the responsibility of taking such action, including collision avoidance manoeuvres based on resolution advisories provided by ACAS equipment, as will best avert collision.

3.2.1 Proximity

An aircraft shall not be operated in such proximity to other aircraft as to create a collision hazard.

3.2.2 Right-of-way

The aircraft that has the right-of-way shall maintain its heading and speed.

- 3.2.2.1 An aircraft that is obliged by the following rules to keep out of the way of another shall avoid passing over, under or in front of the other, unless it passes well clear and takes into account the effect of aircraft wake turbulence.
- 3.2.2.2 Approaching head-on. When two aircraft are approaching head-on or approximately so and there is danger of collision, each shall alter its heading to the right.
- 3.2.2.3 *Converging*. When two aircraft are converging at approximately the same level, the aircraft that has the other on its right shall give way, except as follows:

- a) power-driven heavier-than-air aircraft shall give way to airships, gliders and balloons;
- b) airships shall give way to gliders and balloons;
- c) gliders shall give way to balloons;
- d) power-driven aircraft shall give way to aircraft which are seen to be towing other aircraft or objects.
- 3.2.2.4 *Overtaking*. An overtaking aircraft is an aircraft that approaches another from the rear on a line forming an angle of less than 70 degrees with the plane of symmetry of the latter, i.e. is in such a position with reference to the other aircraft that at night it should be unable to see either of the aircraft's left (port) or right (starboard) navigation lights. An aircraft that is being overtaken has the right-of-way and the overtaking aircraft, whether climbing, descending or in horizontal flight, shall keep out of the way of the other aircraft by altering its heading to the right, and no subsequent change in the relative positions of the two aircraft shall absolve the overtaking aircraft from this obligation until it is entirely past and clear.

3.2.2.5 *Landing*

- 3.2.2.5.1 An aircraft in flight, or operating on the ground or water, shall give way to aircraft landing or in the final stages of an approach to land.
- 3.2.2.5.2 When two or more heavier-than-air aircraft are approaching an aerodrome for the purpose of landing, aircraft at the higher level shall give way to aircraft at the lower level, but the latter shall not take advantage of this rule to cut in in front of another which is in the final stages of an approach to land, or to overtake that aircraft. Nevertheless, power-driven heavier-than-air aircraft shall give way to gliders.
- 3.2.2.5.3 *Emergency landing*. An aircraft that is aware that another is compelled to land shall give way to that aircraft.
- 3.2.2.6 *Taking off.* An aircraft taxiing on the manoeuvring area of an aerodrome shall give way to aircraft taking off or about to take off.
- 3.2.2.7 Surface movement of aircraft.
- 3.2.2.7.1 In case of danger of collision between two aircraft taxiing on the movement area of an aerodrome the following shall apply:
 - a) when two aircraft are approaching head on, or approximately so, each shall stop or where practicable alter its course to the right so as to keep well clear;

- b) when two aircraft are on a converging course, the one which has the other on its right shall give way;
- an aircraft which is being overtaken by another aircraft shall have the right-of-way and the overtaking aircraft shall keep well clear of the other aircraft.
- 3.2.2.7.2 An aircraft taxiing on the manoeuvring area shall stop and hold at all runway-holding positions unless otherwise authorized by the aerodrome control tower.
- 3.2.2.7.3 An aircraft taxiing on the manoeuvring area shall stop and hold at all lighted stop bars and may proceed further when the lights are switched off.
- 3.2.3 Lights to be displayed by aircraft
- 3.2.3.1 Except as provided by 3.2.3.5, from sunset to sunrise or during any other period which may be prescribed by the appropriate authority all aircraft in flight shall display:
 - a) anti-collision lights intended to attract attention to the aircraft; and
 - b) navigation lights intended to indicate the relative path of the aircraft to an observer and other lights shall not be displayed if they are likely to be mistaken for these lights.
- 3.2.3.2 Except as provided by 3.2.3.5, from sunset to sunrise or during any other period prescribed by the appropriate authority:
 - a) all aircraft moving on the movement area of an aerodrome shall display navigation lights intended to indicate the relative path of the aircraft to an observer and other lights shall not be displayed if they are likely to be mistaken for these lights;
 - b) unless stationary and otherwise adequately illuminated, all aircraft on the movement area of an aerodrome shall display lights intended to indicate the extremities of their structure;
 - c) all aircraft operating on the movement area of an aerodrome shall display lights intended to attract attention to the aircraft; and
 - d) all aircraft on the movement area of an aerodrome whose engines are running shall display lights which indicate that fact.
- 3.2.3.3 Except as provided by 3.2.3.5, all aircraft in flight and fitted with anti-collision lights to meet the requirement of 3.2.3.1 a) shall display such lights also outside the period specified in 3.2.3.1.
- 3.2.3.4 Except as provided by 3.2.3.5, all aircraft:

- a) operating on the movement area of an aerodrome and fitted with anti-collision lights to meet the requirement of 3.2.3.2 c); or
- b) on the movement area of an aerodrome and fitted with lights to meet the requirement of 3.2.3.2 d);

shall display such lights also outside the period specified in 3.2.3.2.

- 3.2.3.5 A pilot shall be permitted to switch off or reduce the intensity of any flashing lights fitted to meet the requirements of 3.2.3.1, 3.2.3.2, 3.2.3.3 and 3.2.3.4 if they do or are likely to:
 - a) adversely affect the satisfactory performance of duties; or
 - b) subject an outside observer to harmful dazzle.

3.2.4 Simulated instrument flights

An aircraft shall not be flown under simulated instrument flight conditions unless:

- a) fully functioning dual controls are installed in the aircraft; and
- b) a qualified pilot occupies a control seat to act as safety pilot for the person who is flying under simulated instrument conditions. The safety pilot shall have adequate vision forward and to each side of the aircraft, or a competent observer in communication with the safety pilot shall occupy a position in the aircraft from which the observer's field of vision adequately supplements that of the safety pilot.

3.2.5 Operation on and in the vicinity of an aerodrome

An aircraft operated on or in the vicinity of an aerodrome shall, whether or not within an aerodrome traffic zone:

- a) observe other aerodrome traffic for the purpose of avoiding collision;
- b) conform with or avoid the pattern of traffic formed by other aircraft in operation;
- c) make all turns to the left, when approaching for a landing and after taking off, unless otherwise instructed;
- d) land and take off into the wind unless safety, the runway configuration, or air traffic considerations determine that a different direction is preferable.

3.2.6 Water operations

- 3.2.6.1 When two aircraft or an aircraft and a vessel are approaching one another and there is a risk of collision, the aircraft shall proceed with careful regard to existing circumstances and conditions including the limitations of the respective craft.
- 3.2.6.1.1 *Converging*. An aircraft which has another aircraft or a vessel on its right shall give way so as to keep well clear.
- 3.2.6.1.2 Approaching head-on. An aircraft approaching another aircraft or a vessel head-on, or approximately so, shall alter its heading to the right to keep well clear.
- 3.2.6.1.3 *Overtaking*. The aircraft or vessel which is being overtaken has the right of way, and the one overtaking shall alter its heading to keep well clear.
- 3.2.6.1.4 *Landing and taking off.* Aircraft landing on or taking off from the water shall, in so far as practicable, keep well clear of all vessels and avoid impeding their navigation.
- 3.2.6.2 Lights to be displayed by aircraft on the water. Between sunset and sunrise or such other period between sunset and sunrise as may be prescribed by the appropriate authority, all aircraft on the water shall display lights as required by the International Regulations for Preventing Collisions at Sea (revised 1972) unless it is impractical for them to do so, in which case they shall display lights as closely similar as possible in characteristics and position to those required by the International Regulations.

3.3 Flight plans

3.3.1 Submission of a flight plan

- 3.3.1.1 Information relative to an intended flight or portion of a flight, to be provided to air traffic services units, shall be in the form of a flight plan.
- 3.3.1.2 A flight plan shall be submitted prior to operating:
 - a) any flight or portion thereof to be provided with air traffic control service;
 - b) any IFR flight within advisory airspace;
 - c) any flight within or into designated areas, or along designated routes, when so required by the appropriate ATS authority to facilitate the provision of flight information, alerting and search and rescue services;

- d) any flight within or into designated areas, or along designated routes, when so required by the appropriate ATS authority to facilitate coordination with appropriate military units or with air traffic services units in adjacent States in order to avoid the possible need for interception for the purpose of identification;
- e) any flight across international borders.
- 3.3.1.3 A flight plan shall be submitted, before departure, to an air traffic services reporting office or, during flight, transmitted to the appropriate air traffic services unit or air-ground control radio station, unless arrangements have been made for submission of repetitive flight plans.
- 3.3.1.4 Unless otherwise prescribed by the appropriate ATS authority, a flight plan for a flight to be provided with air traffic control service or air traffic advisory service shall be submitted at least sixty minutes before departure, or, if submitted during flight, at a time which will ensure its receipt by the appropriate air traffic services unit at least ten minutes before the aircraft is estimated to reach:
 - a) the intended point of entry into a control area or advisory area; or
 - b) the point of crossing an airway or advisory route.

3.3.2 Contents of a flight plan

A flight plan shall comprise information regarding such of the following items as are considered relevant by the appropriate ATS authority:

- Aircraft identification
- Flight rules and type of flight
- Number and type(s) of aircraft and wake turbulence category
- Equipment
- Departure aerodrome
- Estimated off-block time
- Cruising speed(s)
- Cruising level(s)
- Route to be followed
- Destination aerodrome and total estimated elapsed time
- Alternate aerodrome(s)
- Fuel endurance

- Total number of persons on board
- Emergency and survival equipment
- Other information.

3.3.3 Completion of a flight plan

- 3.3.3.1 Whatever the purpose for which it is submitted, a flight plan shall contain information, as applicable, on relevant items up to and including "Alternate aerodrome(s)" regarding the whole route or the portion thereof for which the flight plan is submitted.
- 3.3.3.2 It shall, in addition, contain information, as applicable, on all other items when so prescribed by the appropriate ATS authority or when otherwise deemed necessary by the person submitting the flight plan.

3.3.4 Changes to a flight plan

Subject to the provisions of 3.6.2.2, all changes to a flight plan submitted for an IFR flight, or a VFR flight operated as a controlled flight, shall be reported as soon as practicable to the appropriate air traffic services unit. For other VFR flights, significant changes to a flight plan shall be reported as soon as practicable to the appropriate air traffic services unit.

3.3.5 Closing a flight plan

- 3.3.5.1 Unless otherwise prescribed by the appropriate ATS authority, a report of arrival shall be made in person, by radiotelephony or via data link at the earliest possible moment after landing, to the appropriate air traffic services unit at the arrival aerodrome, by any flight for which a flight plan has been submitted covering the entire flight or the remaining portion of a flight to the destination aerodrome.
- 3.3.5.2 When a flight plan has been submitted only in respect of a portion of a flight, other than the remaining portion of a flight to destination, it shall, when required, be closed by an appropriate report to the relevant air traffic services unit.
- 3.3.5.3 When no air traffic services unit exists at the arrival aerodrome, the arrival report, when required, shall be made as soon as practicable after landing and by the quickest means available to the nearest air traffic services unit
- 3.3.5.4 When communication facilities at the arrival aerodrome are known to be inadequate and alternate arrangements for the handling of arrival reports on the ground are not available, the following action shall be taken. Immediately prior to landing the aircraft shall, if practicable, transmit to the appropriate air traffic services unit, a message comparable to an arrival report, where such a report is required. Normally, this

transmission shall be made to the aeronautical station serving the air traffic services unit in charge of the flight information region in which the aircraft is operated.

- 3.3.5.5 Arrival reports made by aircraft shall contain the following elements of information:
 - a) aircraft identification;
 - b) departure aerodrome;
 - c) destination aerodrome (only in the case of a diversionary landing);
 - d) arrival aerodrome;
 - e) time of arrival.

3.4 Signals

- 3.4.1 Upon observing or receiving any of the signals given in Appendix 1, aircraft shall take such action as may be required by the interpretation of the signal given in that Appendix.
- 3.4.2 The signals of Appendix 1 shall, when used, have the meaning indicated therein. They shall be used only for the purpose indicated and no other signals likely to be confused with them shall be used.
- 3.4.3 A signalman shall be responsible for providing standard marshalling signals to aircraft in a clear and precise manner using the signals shown in Appendix 1.
- 3.4.4 No person shall guide an aircraft unless trained, qualified and approved by the appropriate authority to carry out the functions of a signalman.
- 3.4.5 The signalman shall wear a distinctive fluorescent identification vest to allow the flight crew to identify that he or she is the person responsible for the marshalling operation.
- 3.4.6 Daylight-fluorescent wands, table-tennis bats or gloves shall be used for all signalling by all participating ground staff during daylight hours. Illuminated wands shall be used at night or in low visibility.

3.5 Time

- 3.5.1 Coordinated Universal Time (UTC) shall be used and shall be expressed in hours and minutes and, when required, seconds of the 24-hour day beginning at midnight.
- 3.5.2 A time check shall be obtained prior to operating a controlled flight and at such other times during the flight as may be necessary.

3.5.3 Wherever time is utilized in the application of data link communications, it shall be accurate to within 1 second of UTC.

3.6 Air traffic control service

3.6.1 Air traffic control clearances

- 3.6.1.1 An air traffic control clearance shall be obtained prior to operating a controlled flight, or a portion of a flight as a controlled flight. Such clearance shall be requested through the submission of a flight plan to an air traffic control unit.
- 3.6.1.2 Whenever an aircraft has requested a clearance involving priority, a report explaining the necessity for such priority shall be submitted, if requested by the appropriate air traffic control unit.
- 3.6.1.3 Potential reclearance in flight. If prior to departure it is anticipated that depending on fuel endurance and subject to reclearance in flight, a decision may be taken to proceed to a revised destination aerodrome, the appropriate air traffic control units shall be so notified by the insertion in the flight plan of information concerning the revised route (where known) and the revised destination.
- 3.6.1.4 An aircraft operated on a controlled aerodrome shall not taxi on the manoeuvring area without clearance from the aerodrome control tower and shall comply with any instructions given by that unit.

3.6.2 Adherence to flight plan

- 3.6.2.1 Except as provided for in 3.6.2.2 and 3.6.2.4, an aircraft shall adhere to the current flight plan or the applicable portion of a current flight plan submitted for a controlled flight unless a request for a change has been made and clearance obtained from the appropriate air traffic control unit, or unless an emergency situation arises which necessitates immediate action by the aircraft, in which event as soon as circumstances permit, after such emergency authority is exercised, the appropriate air traffic services unit shall be notified of the action taken and that this action has been taken under emergency authority.
- 3.6.2.1.1 Unless otherwise authorized by the appropriate ATS authority, or directed by the appropriate air traffic control unit, controlled flights shall, in so far as practicable:
 - a) when on an established ATS route, operate along the defined centre line of that route; or
 - b) when on any other route, operate directly between the navigation facilities and/or points defining that route.

- 3.6.2.1.2 Subject to the overriding requirement in 3.6.2.1.1, an aircraft operating along an ATS route segment defined by reference to very high frequency omnidirectional radio ranges shall change over for its primary navigation guidance from the facility behind the aircraft to that ahead of it at, or as close as operationally feasible to, the changeover point, where established.
- 3.6.2.1.3 Deviation from the requirements in 3.6.2.1.1 shall be notified to the appropriate air traffic services unit.
- 3.6.2.2 *Inadvertent changes*. In the event that a controlled flight inadvertently deviates from its current flight plan, the following action shall be taken:
 - a) *Deviation from track*: if the aircraft is off track, action shall be taken forthwith to adjust the heading of the aircraft to regain track as soon as practicable.
 - b) *Variation in true airspeed*: if the average true airspeed at cruising level between reporting points varies or is expected to vary by plus or minus 5 per cent of the true airspeed, from that given in the flight plan, the appropriate air traffic services unit shall be so informed.
 - c) Change in time estimate: if the time estimate for the next applicable reporting point, flight information region boundary or destination aerodrome, whichever comes first, is found to be in error in excess of 3 minutes from that notified to air traffic services, or such other period of time as is prescribed by the appropriate ATS authority or on the basis of air navigation regional agreements, a revised estimated time shall be notified as soon as possible to the appropriate air traffic services unit.
- 3.6.2.2.1 Additionally, when an ADS agreement is in place, the air traffic services unit (ATSU) shall be informed automatically via data link whenever changes occur beyond the threshold values stipulated by the ADS event contract.
- 3.6.2.3 *Intended changes*. Requests for flight plan changes shall include information as indicated hereunder:
 - a) Change of cruising level: aircraft identification; requested new cruising level and cruising speed at this level, revised time estimates (when applicable) at subsequent flight information region boundaries.
 - b) Change of route:

- Destination unchanged: aircraft identification; flight rules; description of new route of flight including related flight plan data beginning with the position from which requested change of route is to commence; revised time estimates; any other pertinent information.
- 2) Destination changed: aircraft identification; flight rules; description of revised route of flight to revised destination aerodrome including related flight plan data, beginning with the position from which requested change of route is to commence; revised time estimates; alternate aerodrome(s); any other pertinent information.
- 3.6.2.4 *Weather deterioration below the VMC*. When it becomes evident that flight in VMC in accordance with its current flight plan will not be practicable, a VFR flight operated as a controlled flight shall:
 - a) request an amended clearance enabling the aircraft to continue in VMC to destination or to an alternative aerodrome, or to leave the airspace within which an ATC clearance is required; or
 - b) if no clearance in accordance with a) can be obtained, continue to operate in VMC and notify the appropriate ATC unit of the action being taken either to leave the airspace concerned or to land at the nearest suitable aerodrome; or
 - c) if operated within a control zone, request authorization to operate as a special VFR flight; or
 - d) request clearance to operate in accordance with the instrument flight rules.

3.6.3 Position reports

- 3.6.3.1 Unless exempted by the appropriate ATS authority or by the appropriate air traffic services unit under conditions specified by that authority, a controlled flight shall report to the appropriate air traffic services unit, as soon as possible, the time and level of passing each designated compulsory reporting point, together with any other required information. Position reports shall similarly be made in relation to additional points when requested by the appropriate air traffic services unit. In the absence of designated reporting points, position reports shall be made at intervals prescribed by the appropriate ATS authority or specified by the appropriate air traffic services unit.
- 3.6.3.1.1 Controlled flights providing position information to the appropriate air traffic services unit via data link communications shall only provide voice position reports when requested.

3.6.4 Termination of control

A controlled flight shall, except when landing at a controlled aerodrome, advise the appropriate ATC unit as soon as it ceases to be subject to air traffic control service.

3.6.5 Communications

- 3.6.5.1 An aircraft operated as a controlled flight shall maintain continuous air-ground voice communication watch on the appropriate communication channel of, and establish two-way communication as necessary with, the appropriate air traffic control unit, except as may be prescribed by the appropriate ATS authority in respect of aircraft forming part of aerodrome traffic at a controlled aerodrome.
- 3.6.5.2 Communication failure. If a communication failure precludes compliance with 3.6.5.1, the aircraft shall comply with the voice communication failure procedures of Annex 10, Volume II, and with such of the following procedures as are appropriate. The aircraft shall attempt to establish communications with the appropriate air traffic control unit using all other available means. In addition, the aircraft, when forming part of the aerodrome traffic at a controlled aerodrome, shall keep a watch for such instructions as may be issued by visual signals.
- 3.6.5.2.1 If in visual meteorological conditions, the aircraft shall:
 - a) continue to fly in visual meteorological conditions; land at the nearest suitable aerodrome; and report its arrival by the most expeditious means to the appropriate air traffic services unit;
 - b) if considered advisable, complete an IFR flight in accordance with 3.6.5.2.2.
- 3.6.5.2.2 If in instrument meteorological conditions or when the pilot of an IFR flight considers it inadvisable to complete the flight in accordance with 3.6.5.2.1 a), the aircraft shall:
 - a) unless otherwise prescribed on the basis of regional air navigation agreement, in airspace where radar is not used in the provision of air traffic control, maintain the last assigned speed and level, or minimum flight altitude if higher, for a period of 20 minutes following the aircraft's failure to report its position over a compulsory reporting point and thereafter adjust level and speed in accordance with the filed flight plan;
 - b) in airspace where radar is used in the provision of air traffic control, maintain the last assigned speed and level, or minimum flight altitude if higher, for a period of 7 minutes following:

- 1) the time the last assigned level or minimum flight altitude is reached; or
- 2) the time the transponder is set to Code 7600; or
- 3) the aircraft's failure to report its position over a compulsory reporting point;

whichever is later, and thereafter adjust level and speed in accordance with the filed flight plan;

- c) when being radar vectored or having been directed by ATC to proceed offset using area navigation (RNAV) without a specified limit, rejoin the current flight plan route no later than the next significant point, taking into consideration the applicable minimum flight altitude;
- d) proceed according to the current flight plan route to the appropriate designated navigation aid or fix serving the destination aerodrome and, when required to ensure compliance with e) below, hold over this aid or fix until commencement of descent;
- e) commence descent from the navigation aid or fix specified in d) at, or as close as possible to, the expected approach time last received and acknowledged; or, if no expected approach time has been received and acknowledged, at, or as close as possible to, the estimated time of arrival resulting from the current flight plan;
- f) complete a normal instrument approach procedure as specified for the designated navigation aid or fix; and
- g) land, if possible, within 30 minutes after the estimated time of arrival specified in e) or the last acknowledged expected approach time, whichever is later.

3.7 Unlawful interference

- 3.7.1 An aircraft which is being subjected to unlawful interference shall endeavour to notify the appropriate ATS unit of this fact, any significant circumstances associated therewith and any deviation from the current flight plan necessitated by the circumstances, in order to enable the ATS unit to give priority to the aircraft and to minimize conflict with other aircraft.
- 3.7.2 If an aircraft is subjected to unlawful interference, the pilot-incommand shall attempt to land as soon as practicable at the nearest suitable aerodrome or at a dedicated aerodrome assigned by the

appropriate authority unless considerations aboard the aircraft dictate otherwise.

3.8 Interception

- 3.8.1 Interception of civil aircraft shall be governed by appropriate regulations and administrative directives issued by Contracting States in compliance with the Convention on International Civil Aviation, and in particular Article 3(d) under which Contracting States undertake, when issuing regulations for their State aircraft, to have due regard for the safety of navigation of civil aircraft. Accordingly, in drafting appropriate regulations and administrative directives due regard shall be had to the provisions of Appendix 1, Section 2 and Appendix 2, Section 1.
- 3.8.2 The pilot-in-command of a civil aircraft, when intercepted, shall comply with the Standards in Appendix 2, Sections 2 and 3, interpreting and responding to visual signals as specified in Appendix 1, Section 2.

3.9 VMC visibility and distance from cloud minima

VMC visibility and distance from cloud minima are contained in Table 3-1.

Table	3-1*
(see	4.7)

Altitude band	Airspace class	Flight visibility	Distance from cloud
At and above 3 050 m (10 000 ft) AMSL	A***BCDEFG	8 km	1 500 m horizontally 300 m (1 000 ft) vertically
Below 3 050 m (10 000 ft) AMSL and above 900 m (3 000 ft) AMSL, or above 300 m (1 000 ft) above terrain, whichever is the higher	A***BCDEFG	5 km	1 500 m horizontally 300 m (1 000 ft) vertically
At and below 900 m (3 000 ft) AMSL, or 300 m (1 000 ft) above terrain, whichever is the higher	A*** B C D E	5 km	1 500 m horizontally 300 m (1 000 ft) vertically
	FG	5 km**	Clear of cloud and with the surface in sight

^{*}When the height of the transition altitude is lower than 3 050 m (10 000 ft) AMSL, FL 100 should be used in lieu of 10 000 ft.

- a) flight visibilities reduced to not less than 1 500 m may be permitted for flights operating:
 - at speeds that, in the prevailing visibility, will give adequate opportunity to observe other traffic or any obstacles in time to avoid collision; or
 - in circumstances in which the probability of encounters with other traffic would normally be low, e.g. in areas of low volume traffic and for aerial work at low levels.
- b) HELICOPTERS may be permitted to operate in less than 1 500 m flight visibility, if manoeuvred at a speed that will give adequate opportunity to observe other traffic or any obstacles in time to avoid collision.
- ***The VMC minima in Class A airspace are included for guidance to pilots and do not imply acceptance of VFR flights in Class A airspace.

CHAPTER 4. VISUAL FLIGHT RULES

- 4.1 Except when operating as a special VFR flight, VFR flights shall be conducted so that the aircraft is flown in conditions of visibility and distance from clouds equal to or greater than those specified in Table 3-1.
- 4.2 Except when a clearance is obtained from an air traffic control unit, VFR flights shall not take off or land at an aerodrome within a control zone, or enter the aerodrome traffic zone or traffic pattern:
 - a) when the ceiling is less than 450 m (1 500 ft); or
 - b) when the ground visibility is less than 5 km.

^{**}When so prescribed by the appropriate ATS authority:

- 4.3 VFR flights between sunset and sunrise, or such other period between sunset and sunrise as may be prescribed by the appropriate ATS authority, shall be operated in accordance with the conditions prescribed by such authority.
- 4.4 Unless authorized by the appropriate ATS authority, VFR flights shall not be operated:
 - a) above FL 200;
 - b) at transonic and supersonic speeds.
- 4.5 Authorization for VFR flights to operate above FL 290 shall not be granted in areas where a vertical separation minimum of 300 m (1 000 ft) is applied above FL 290.
- 4.6 Except when necessary for take-off or landing, or except by permission from the appropriate authority, a VFR flight shall not be flown:
 - a) over the congested areas of cities, towns or settlements or over an open-air assembly of persons at a height less than 300 m (1 000 ft) above the highest obstacle within a radius of 600 m from the aircraft;
 - b) elsewhere than as specified in 4.6 a), at a height less than 150 m (500 ft) above the ground or water.
- 4.7 Except where otherwise indicated in air traffic control clearances or specified by the appropriate ATS authority, VFR flights in level cruising flight when operated above 900 m (3 000 ft) from the ground or water, or a higher datum as specified by the appropriate ATS authority, shall be conducted at a cruising level appropriate to the track as specified in the tables of cruising levels in Appendix 3.
- 4.8 VFR flights shall comply with the provisions of 3.6:
 - a) when operated within Classes B, C and D airspace;
 - b) when forming part of aerodrome traffic at controlled aerodromes; or
 - c) when operated as special VFR flights.
- 4.9 A VFR flight operating within or into areas, or along routes, designated by the appropriate ATS authority in accordance with 3.3.1.2 c) or d) shall maintain continuous air-ground voice communication watch on the appropriate communication channel of, and report its position as necessary to, the air traffic services unit providing flight information service.

- 4.10 An aircraft operated in accordance with the visual flight rules which wishes to change to compliance with the instrument flight rules shall:
 - a) if a flight plan was submitted, communicate the necessary changes to be effected to its current flight plan; or
 - b) when so required by 3.3.1.2, submit a flight plan to the appropriate air traffic services unit and obtain a clearance prior to proceeding IFR when in controlled airspace.

CHAPTER 5. INSTRUMENT FLIGHT RULES

5.1 Rules applicable to all IFR flights

5.1.1 Aircraft equipment

Aircraft shall be equipped with suitable instruments and with navigation equipment appropriate to the route to be flown.

5.1.2 Minimum levels

Except when necessary for take-off or landing, or except when specifically authorized by the appropriate authority, an IFR flight shall be flown at a level which is not below the minimum flight altitude established by the State whose territory is overflown, or, where no such minimum flight altitude has been established:

- a) over high terrain or in mountainous areas, at a level which is at least 600 m (2 000 ft) above the highest obstacle located within 8 km of the estimated position of the aircraft;
- b) elsewhere than as specified in a), at a level which is at least 300 m (1 000 ft) above the highest obstacle located within 8 km of the estimated position of the aircraft.

5.1.3 Change from IFR flight to VFR flight

- 5.1.3.1 An aircraft electing to change the conduct of its flight from compliance with the instrument flight rules to compliance with the visual flight rules shall, if a flight plan was submitted, notify the appropriate air traffic services unit specifically that the IFR flight is cancelled and communicate thereto the changes to be made to its current flight plan.
- 5.1.3.2 When an aircraft operating under the instrument flight rules is flown in or encounters visual meteorological conditions it shall not cancel its IFR flight unless it is anticipated, and intended, that the flight will be continued for a reasonable period of time in uninterrupted visual meteorological conditions.

5.2 Rules applicable to IFR flights within controlled airspace

- 5.2.1 IFR flights shall comply with the provisions of 3.6 when operated in controlled airspace.
- 5.2.2 An IFR flight operating in cruising flight in controlled airspace shall be flown at a cruising level, or, if authorized to employ cruise climb techniques, between two levels or above a level, selected from:
 - (a) the tables of cruising levels in Appendix 3; or
 - (b) a modified table of cruising levels, when so prescribed in accordance with Appendix 3 for flight above FL 410;

except that the correlation of levels to track prescribed therein shall not apply whenever otherwise indicated in air traffic control clearances or specified by the appropriate ATS authority in Aeronautical Information Publications.

5.3 Rules applicable to IFR flights outside controlled airspace

5.3.1 Cruising levels

An IFR flight operating in level cruising flight outside of controlled airspace shall be flown at a cruising level appropriate to its track as specified in:

- (a) the tables of cruising levels in Appendix 3, except when otherwise specified by the appropriate ATS authority for flight at or below 900 m (3 000 ft) above mean sea level; or
- (b) a modified table of cruising levels, when so prescribed in accordance with Appendix 3 for flight above FL 410.

5.3.2 Communications

An IFR flight operating outside controlled airspace but within or into areas, or along routes, designated by the appropriate ATS authority in accordance with 3.3.1.2 c) or d) shall maintain an air-ground voice communication watch on the appropriate communication channel and establish two-way communication, as necessary, with the air traffic services unit providing flight information service.

5.3.3 Position reports

An IFR flight operating outside controlled airspace and required by the appropriate ATS authority to:

- submit a flight plan,
- maintain an air-ground voice communication watch on the appropriate communication channel and establish two-way

communication, as necessary, with the air traffic services unit providing flight information service,

shall report position as specified in 3.6.3 for controlled flights.

APPENDIX 1. SIGNALS

1. DISTRESS AND URGENCY SIGNALS

1.1 Distress signals

The following signals, used either together or separately, mean that grave and imminent danger threatens, and immediate assistance is requested:

- a) a signal made by radiotelegraphy or by any other signalling method consisting of the group SOS (. . . — . . . in the Morse Code);
- b) a radiotelephony distress signal consisting of the spoken word MAYDAY;
- a distress message sent via data link which transmits the intent of the word MAYDAY;
- d) rockets or shells throwing red lights, fired one at a time at short intervals;
- e) a parachute flare showing a red light.

1.2 Urgency signals

- 1.2.1 The following signals, used either together or separately, mean that an aircraft wishes to give notice of difficulties which compel it to land without requiring immediate assistance:
 - a) the repeated switching on and off of the landing lights; or
 - b) the repeated switching on and off of the navigation lights in such manner as to be distinct from flashing navigation lights.
- 1.2.2 The following signals, used either together or separately, mean that an aircraft has a very urgent message to transmit concerning the safety of a ship, aircraft or other vehicle, or of some person on board or within sight:
 - a) a signal made by radiotelegraphy or by any other signalling method consisting of the group XXX;
 - b) a radiotelephony urgency signal consisting of the spoken words PAN, PAN;
 - c) an urgency message sent via data link which transmits the intent of the words PAN, PAN.

2. SIGNALS FOR USE IN THE EVENT OF INTERCEPTION

2.1 Signals initiated by intercepting aircraft and responses by intercepted aircraft

Series	INTERCEPTING Aircraft Signals	Meaning	INTERCEPTED Aircraft Responds	Meaning
1	DAY or NIGHT — Rocking aircraft and flashing navigational lights at irregular intervals (and landing lights in the case of a helicopter) from a position slightly above and ahead of, and normally to the left of, the intercepted aircraft (or to the right if the intercepted aircraft is a helicopter) and, after acknowledgement, a slow level turn, normally to the left (or to the right in the case of a helicopter) or the desired heading. Note 1. — Meteorological conditions or terrain may require the intercepting aircraft to reverse the positions and direction of turn given above in Series 1. Note 2. — If the intercepted aircraft is not able to keep pace with the intercepting aircraft, the latter is expected to fly a series of racetrack patterns and to rock the aircraft each time it passes the intercepted aircraft.	You have been intercepted. Follow me.	DAY or NIGHT — Rocking aircraft, flashing navigational lights at irregular intervals and following. Note — Additional action required to be taken by intercepted aircraft is prescribed in Chapter 3, 3.8.	Understood, will comply.
2	DAY or NIGHT — An abrupt breakaway manoeuvre from the intercepted aircraft consisting of a climbing turn of 90 degrees or more without crossing the line of flight of the intercepted aircraft.	You may proceed.	DAY or NIGHT — Rocking the aircraft.	Understood will comply.
3	DAY or NIGHT — Lowering landing gear (if fitted), showing steady landing lights and overflying runway in use or, if the intercepted aircraft is a helicopter, overflying the helicopter landing area. In the case of helicopters, the intercepting helicopter makes a landing approach, coming to hover near to the landing area.	Land at this aerodrome.	DAY or NIGHT — Lowering landing gear (if fitted), showing steady landing lights and following the intercepting aircraft and, if, after overflying the runway in use or helicopter landing area, landing is considered safe, proceeding to land.	Understood will comply.

2.2 Signals initiated by intercepted aircraft and responses by intercepting aircraft

Series	INTERCEPTED Aircraft Signals	Meaning	INTERCEPTING Aircraft Responds	Meaning
4	DAY or NIGHT — Raising landing gear (if fitted) and flashing landing lights while passing over runway in use or helicopter landing area at a height exceeding 300 m (1 000 ft) but not exceeding 600 m (2 000 ft) (in the case of a helicopter, at a height exceeding 50 m (170 ft) but not exceeding 100 m (330 ft)) above the aerodrome level, and continuing to circle runway in use or helicopter landing area. If unable to flash landing lights, flash any other lights available.	Aerodrome you have designated is inadequate.	DAY or NIGHT — If it is desired that the intercepted aircraft follow the intercepting aircraft to an alternate aerodrome, the intercepting aircraft raises its landing area (if fitted) and gear the Series 1 signals prescribed for intercepting aircraft.	Understood follow me.
			If it is decided to release the intercepted aircraft, the intercepting aircraft uses the Series 2 signals prescribed for intercepting aircraft.	Understood you may proceed.
5	DAY or NIGHT — Regular switching on and off of all available lights but in such a manner as to be distinct from flashing lights.	Cannot comply.	DAY or NIGHT — Use Series 2 signals prescribed for intercepting aircraft.	Understood.
6	DAY or NIGHT — Irregular flashing of all available lights.	In distress.	DAY or NIGHT — Use Series 2 signals prescribed for intercepting aircraft.	Understood.

3. VISUAL SIGNALS USED TO WARN AN UNAUTHORIZED AIRCRAFT FLYING IN, OR ABOUT TO ENTER A RESTRICTED, PROHIBITED OR DANGER AREA

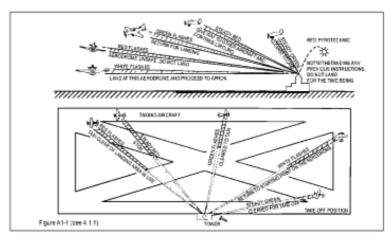
By day and by night, a series of projectiles discharged from the ground at intervals of 10 seconds, each showing, on bursting, red and green lights or stars will indicate to an unauthorized aircraft that it is flying in or about to enter a restricted, prohibited or danger area, and that the aircraft is to take such remedial action as may be necessary.

4. SIGNALS FOR AERODROME TRAFFIC

4.1 Light and pyrotechnic signals

4.1.1 Instructions

Light		From Aerodrome Control to:	
		Aircraft in flight	Aircraft on the ground
	Steady green	Cleared to land	Cleared for take-off
Directed	Steady red	Give way to other aircraft and continue circling	Stop
towards aircraft concerned	Series of green flashes	Return for landing*	Cleared to taxi
(see Figure A1-1).	Series of red flashes	Aerodrome unsafe, do not land	Taxi clear of landing area in use
	Series of white flashes	Land at this aerodrome and proceed to apron*	Return to starting poin on the aerodrome
Red Pyrotechnic		Notwithstanding any previous instructions, do not land for the time being	
*Clearance to land	d and to taxi will be ;	eiven in due course.	



4.1.2 Acknowledgement by an aircraft

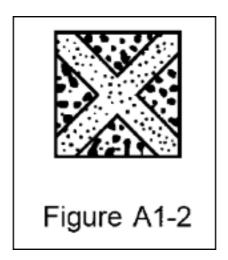
- a) When in flight:
 - 1) during the hours of daylight:
 - by rocking the aircraft's wings;
 - 2) during the hours of darkness:

- by flashing on and off twice the aircraft's landing lights or, if not so equipped, by switching on and off twice its navigation lights.
- b) When on the ground:
 - 1) during the hours of daylight:
 - by moving the aircraft's ailerons or rudder;
 - 2) during the hours of darkness:
 - by flashing on and off twice the aircraft's landing lights or, if not so equipped, by switching on and off twice its navigation lights.

4.2 Visual ground signals

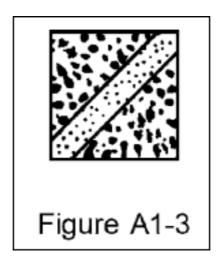
4.2.1 Prohibition of landing

A horizontal red square panel with yellow diagonals (Figure A1-2) when displayed in a signal area indicates that landings are prohibited and that the prohibition is liable to be prolonged.



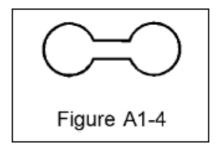
4.2.2 Need for special precautions while approaching or landing

A horizontal red square panel with one yellow diagonal (Figure A1-3) when displayed in a signal area indicates that owing to the bad state of the manoeuvring area, or for any other reason, special precautions must be observed in approaching to land or in landing.



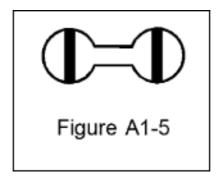
4.2.3 Use of runways and taxiways

4.2.3.1 A horizontal white dumb-bell (Figure A1-4) when displayed in a signal area indicates that aircraft are required to land, take off and taxi on runways and taxiways only.



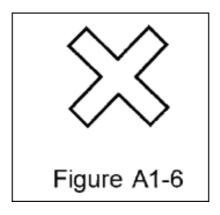
4.2.3.2 The same horizontal white dumb-bell as in 4.2.3.1 but with a black bar placed perpendicular to the shaft across each circular portion of the dumb-bell (Figure A1-5) when displayed in a signal area indicates that aircraft are required to land and take off on runways only, but other manoeuvres need not be confined to runways and taxiways.

S 278/2010



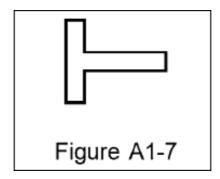
4.2.4 Closed runways or taxiways

Crosses of a single contrasting colour, yellow or white (Figure A1-6), displayed horizontally on runways and taxiways or parts thereof indicate an area unfit for movement of aircraft.

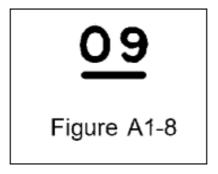


4.2.5 Directions for landing or take-off

4.2.5.1 A horizontal white or orange landing T (Figure A1-7) indicates the direction to be used by aircraft for landing and take-off, which shall be in a direction parallel to the shaft of the T towards the cross arm.

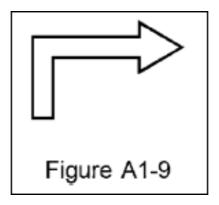


4.2.5.2 A set of two digits (Figure A1-8) displayed vertically at or near the aerodrome control tower indicates to aircraft on the manoeuvring area the direction for take-off, expressed in units of 10 degrees to the nearest 10 degrees of the magnetic compass.



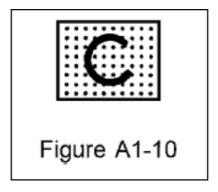
4.2.6 Right-hand traffic

When displayed in a signal area, or horizontally at the end of the runway or strip in use, a right-hand arrow of conspicuous colour (Figure A1-9) indicates that turns are to be made to the right before landing and after take-off.



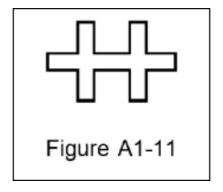
4.2.7 Air traffic services reporting office

The letter C displayed vertically in black against a yellow background (Figure A1-10) indicates the location of the air traffic services reporting office.



4.2.8 Glider flights in operation


A double white cross displayed horizontally (Figure A1-11) in the signal area indicates that the aerodrome is being used by gliders and that glider flights are being performed.



5. MARSHALLING SIGNALS

5.1 From a signalman to an aircraft

5.1.1 Prior to using the following signals, the signalman shall ascertain that the area within which an aircraft is to be guided is clear of objects which the aircraft, in complying with 3.4.1, might otherwise strike.






2. Identify gate

Raise fully extended arms straight above head with wands pointing up.



3. Proceed to next signalman or as directed by tower/ground control

Point both arms upward; move and extend arms outward to sides of body and point with wands to direction of next signalman or taxi area.



4. Straight ahead

Bend extended arms at elbows and move wands up and down from chest height to head.



5 a). Turn left (from pilot's point of view)

With right arm and wand extended at a 90-degree angle to body, make "come ahead" signal with left hand. The rate of signal motion indicates to pilot the rate of aircraft turn.



5 b). Turn right (from pilot's point of view)

With left arm and wand extended at a 90-degree angle to body, make "come ahead" signal with right hand. The rate of signal motion indicates to pilot the rate of aircraft turn.



6 a). Normal stop

Fully extend arms and wands at a 90-degree angle to sides and slowly move to above head until wands cross.



6 b). Emergency stop

Abruptly extend arms and wands to top of head, crossing wands.



7 a). Set brakes

Raise hand just above shoulder height with open palm. Ensuring eye contact with flight crew, close hand into a fist. Do not move until receipt of "thumbs up" acknowledgement from flight crew.



7 b). Release brakes

Raise hand just above shoulder height with hand closed in a fist. Ensuring eye contact with flight crew, open palm. Do not move until receipt of "thumbs up" acknowledgement from flight crew.



8 a). Chocks inserted

With arms and wands fully extended above head, move wands inward in a "jabbing" motion until wands touch. Ensure acknowledgement is received from flight crew.



8 b). Chocks removed

With arms and wands fully extended above head, move wands outward in a "jabbing" motion. Do not remove chocks until authorized by flight crew.



9. Start engine(s)

Raise right arm to head level with wand pointing up and start a circular motion with hand; at the same time, with left arm raised above head level, point to engine to be started.



10. Cut engines

Extend arm with wand forward of body at shoulder level; move hand and wand to top of left shoulder and draw wand to top of right shoulder in a slicing motion across throat.



11. Slow down

Move extended arms downwards in a "patting" gesture, moving wands up and down from waist to knees.



12. Slow down engine(s) on indicated side

With arms down and wands toward ground, wave either right or left wand up and down indicating engine(s) on left or right side respectively should be slowed down.



13. Move back

With arms in front of body at waist height, rotate arms in a forward motion. To stop rearward movement, use signal 6 a) or 6 b).



14 a). Turns while backing (for tail to starboard)

Point left arm with wand down and bring right arm from overhead vertical position to horizontal forward position, repeating right-arm movement.



14 b). Turns while backing (for tail to port)

Point right arm with wand down and bring left arm from overhead vertical position to horizontal forward position, repeating left-arm movement.



15. Affirmative/all clear

Raise right arm to head level with wand pointing up or display hand with "thumbs up"; left arm remains at side by knee.




16. Hover

Fully extend arms and wands at a 90-degree angle to sides.



17. Move upwards

Fully extend arms and wands at a 90-degree angle to sides and, with palms turned up, move hands upwards. Speed of movement indicates rate of ascent.



18. Move downwards

Fully extend arms and wands at a 90-degree angle to sides and, with palms turned down, move hands downwards. Speed of movement indicates rate of descent.



19 a). Move horizontally left (from pilot's point of view)

Extend arm horizontally at a 90-degree angle to right side of body. Move other arm in same direction in a sweeping motion.



19 b). Move horizontally right (from pilot's point of view)

Extend arm horizontally at a 90-degree angle to left side of body. Move other arm in same direction in a sweeping motion.



20. Land

Cross arms with wands downwards and in front of body.



21. Hold position/stand by

Fully extend arms and wands downwards at a 45-degree angle to sides. Hold position until aircraft is clear for next manoeuvre.



22. Dispatch aircraft

Perform a standard salute with right hand and/or wand to dispatch the aircraft. Maintain eye contact with flight crew until aircraft has begun to taxi.



23. Do not touch controls (technical/servicing communication signal)

Extend right arm fully above head and close fist or hold wand in horizontal position; left arm remains at side by knee.



24. Connect ground power

(technical/servicing communication signal)


Hold arms fully extended above head; open left hand horizontally and move finger tips of right hand into and touch open palm of left hand (forming a "T"). At night, illuminated wands can also be used to form the "T" above head.



25. Disconnect power

(technical/servicing communication signal)

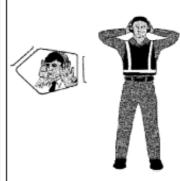
Hold arms fully extended above head with finger tips of right hand touching open horizontal palm of left hand (forming a "T"); then move right hand away from the left. Do not disconnect power until authorized by flight crew. At night, illuminated wands can also be used to form the "T" above head.



26. Negative

(technical/servicing communication signal)

Hold right arm straight out at 90 degrees from shoulder and point wand down to ground or display hand with "thumbs down"; left hand remains at side by knee.



Establish communication via interphone (technical/servicing communication signal)

Extend both arms at 90 degrees from body and move hands to cup both ears.



28. Open/close stairs (technical/servicing communication signal)

With right arm at side and left arm raised above head at a 45-degree angle, move right arm in a sweeping motion towards top of left shoulder.

5.2 From the pilot of an aircraft to a signalman

5.2.1 Brakes

- a) *Brakes engaged*: raise arm and hand, with fingers extended, horizontally in front of face, then clench fist.
- b) *Brakes released*: raise arm, with fist clenched, horizontally in front of face, then extend fingers.

5.2.2 Chocks

- a) *Insert chocks*: arms extended, palms outwards, move hands inwards to cross in front of face.
- b) *Remove chocks*: hands crossed in front of face, palms outwards, move arms outwards.

5.2.3 Ready to start engine(s)

Raise the appropriate number of fingers on one hand indicating the number of the engine to be started.

5.3 Technical/servicing communication signals

- 5.3.1 Manual signals shall only be used when verbal communication is not possible with respect to technical/servicing communication signals.
- 5.3.2 Signalmen shall ensure that an acknowledgement is received from the flight crew with respect to technical/servicing communication signals.

6. STANDARD EMERGENCY HAND SIGNALS

The following hand signals are established as the minimum required for emergency communication between the aircraft rescue and firefighting (ARFF) incident commander/ARFF firefighters and the cockpit and/or cabin crews of the incident aircraft. ARFF emergency hand signals should be given from the left front side of the aircraft for the flight crew.



1. Recommend evacuation

Evacuation recommended based on ARFF and incident commander's assessment of external situation. Arm extended from body and held horizontal with hand upraised at eye level. Execute beckoning arm motion angled backward. Non-beckoning arm held against body.

Night — same with wands.



2. Recommended stop

Recommend evacuation in progress be halted. Stop aircraft movement or other activity in progress. Arms in front of head, crossed at wrists.

Night — same with wands.



3. Emergency contained

No outside evidence of dangerous conditions or "allclear." Arms extended outward and down at a 45-degree angle. Arms moved inward below waistline simultaneously until wrists crossed, then extended outward to starting position (umpire's "safe" signal).

Night — same with wands.



4. Fire

Move right-hand in a "fanning" motion from shoulder to knee, while at the same time pointing with left hand to area of fire.

Night — same with wands.

APPENDIX 2. INTERCEPTION OF CIVIL AIRCRAFT

1. Principles to be observed by States

- 1.1 To achieve the uniformity in regulations which is necessary for the safety of navigation of civil aircraft due regard shall be had by Contracting States to the following principles when developing regulations and administrative directives:
 - a) interception of civil aircraft will be undertaken only as a last resort;
 - b) if undertaken, an interception will be limited to determining the identity of the aircraft, unless it is necessary to return the aircraft to its planned track, direct it beyond the boundaries of national airspace, guide it away from a prohibited, restricted or danger area or instruct it to effect a landing at a designated aerodrome;
 - c) practice interception of civil aircraft will not be undertaken;
 - d) navigational guidance and related information will be given to an intercepted aircraft by radiotelephony, whenever radio contact can be established; and
 - e) in the case where an intercepted civil aircraft is required to land in the territory overflown, the aerodrome designated for the landing is to be suitable for the safe landing of the aircraft type concerned.
- 1.2 Contracting States shall publish a standard method that has been established for the manoeuvring of aircraft intercepting a civil aircraft. Such method shall be designed to avoid any hazard for the intercepted aircraft.

1.3 Contracting States shall ensure that provision is made for the use of secondary surveillance radar or ADS-B, where available, to identify civil aircraft in areas where they may be subject to interception.

2. Action by intercepted aircraft

- 2.1 An aircraft which is intercepted by another aircraft shall immediately:
 - a) follow the instructions given by the intercepting aircraft, interpreting and responding to visual signals in accordance with the specifications in Appendix 1;
 - b) notify, if possible, the appropriate air traffic services unit;
 - c) attempt to establish radiocommunication with the intercepting aircraft or with the appropriate intercept control unit, by making a general call on the emergency frequency 121.5 MHz, giving the identity of the intercepted aircraft and the nature of the flight; and if no contact has been established and if practicable, repeating this call on the emergency frequency 243 MHz;
 - d) if equipped with SSR transponder, select Mode A, Code 7700, unless otherwise instructed by the appropriate air traffic services unit;
 - e) if equipped with ADS-B or ADS-C, select the appropriate emergency functionality, if available, unless otherwise instructed by the appropriate air traffic services unit.
- 2.2 If any instructions received by radio from any sources conflict with those given by the intercepting aircraft by visual signals, the intercepted aircraft shall request immediate clarification while continuing to comply with the visual instructions given by the intercepting aircraft.
- 2.3 If any instructions received by radio from any sources conflict with those given by the intercepting aircraft by radio, the intercepted aircraft shall request immediate clarification while continuing to comply with the radio instructions given by the intercepting aircraft.

3. Radiocommunication during interception

If radio contact is established during interception but communication in a common language is not possible, attempts shall be made to convey instructions, acknowledgement of instructions and essential information by using the phrases and pronunciations in Table A2-1 and transmitting each phrase twice:

		Table	A2-1				
Phrases for use	by INTERCEPT	ING aércraft	Phrases for use by INTERCEPTED aircraft				
Phrase	Pronunciation ¹	Meaning	Phrase	Pronunciation ¹	Meaning		
CALL SIGN	KOL SA-IN	What is your call sign?	CALL SIGN (call sign) ²	KOL SA-IN (call sign)	My call sign is (call sign)		
FOLLOW	FOL-LO	Follow me	WILCO	VILL-KO	Understood		
DESCEND	DEE-SEND	Descend for landing	Will comply				
YOU LAND	YOU LAAND	Land at this aerodrome	CAN NOT	KANN NOTT	Unable to comply		
PROCEED	PRO-SEED	You may proceed	REPEAT	REE-PEET	Repeat your instruction		
			AM LOST	AM LOSST	Position unknown		
			MAYDAY	MAYDAY	I am in distress		
			HIJACK ³	HI-JACK	I have been hijacked		
			LAND (place name)	LAAND (place name)	I request to land at (place name		
			DESCEND	DEE-SEND	I require descent		

- 1. In the second column, syllables to be emphasized are underlined.
- The call sign required to be given is that used in radiotelephony communications with air traffic services units and corresponding to the aircraft identification in the flight plan.
- 3. Circumstances may not always permit, nor make desirable, the use of the phrase "HIJACK".

APPENDIX 3. TABLES OF CRUISING LEVELS

The cruising levels to be observed when so required by this Annex are as follows:

RVSM — Feet

a) in areas where feet are used for altitude and where, in accordance with regional air navigation agreements, a vertical separation minimum of 1 000 ft is applied between FL 290 and FL 410 inclusive:*

					TRA	CK**						
	From 000 degrees to 179 degrees***						From 180 degrees to 359 degrees***					
	IFR Flig	hts		VFR Flig	thts		IFR Flig	hts		VFR Flig	hts	
	Le	vel		Le	vel		Le	vel		Le	vel	
FL	Feet	Metres	FL	Feet	Metres	FL	Feet	Metres	FL	Feet	Metres	
010	1 000	300	_	_	_	020	2 000	600	_	_	_	
030	3 000	900	035	3 500	1 050	040	4 000	1 200	045	4 500	1 350	
050	5 000	1 500	055	5 500	1 700	060	6 000	1 850	065	6 500	2 000	
070	000	2 150	075	7 500	2 300	080	8 000	2 450	085	8 500	2 600	
090	9 000	2 750	095	9 500	2 900	100	10 000	3 050	105	10 500	3 200	
110	11 000	3 350	115	11 500	3 500	120	12 000	3 650	125	12 500	3 800	
130	13 000	3 950	135	13 500	4 100	140	14 000	4 250	145	14 500	4 400	
150	15 000	4 550	155	15 500	4 700	160	16 000	4 900	165	16 500	5 050	
170	17 000	5 200	175	17 500	5 350	180	18 000	5 500	185	18 500	5 650	
190	19 000	5 800	195	19 500	5 950	200	20 000	6 100	205	20 500	6 250	
210	21 000	6 400	215	21 500	6 550	220	22 000	6 700	225	22 500	6 850	
230	23 000	7 000	235	23 500	7 150	240	24 000	7 300	245	24 500	7 450	
250	25 000	7 600	255	25 500	7 750	260	26 000	7 900	265	26 500	8 100	
270	27 000	8 250	275	27 500	8 400	280	28 000	8 550	285	28 500	8 700	
290	29 000	8 850				300	30 000	9 150				
310	31 000	9 450				320	32 000	9 750				
330	33 000	10 050				340	34 000	10 350				
350	35 000	10 650				360	36 000	10 950				
370	37 000	11 300				380	38 000	11 600				
390	39 000	11 900				400	40 000	12 200				
410	41 000	12 500				430	43 000	13 100				
450	45 000	13 700				470	47 000	14 350				
490	49 000	14 950				510	51 000	15 550				
etc.	etc.	etc.				etc.	etc.	etc.				

^{*}Except when, on the basis of regional air navigation agreements, a modified table of cruising levels based on a nominal vertical separation minimum of 1 000 ft (300 m) is prescribed for use, under specified conditions, by aircraft operating above FL 410 within designated portions of the airspace.

^{**}Magnetic track, or in polar areas at latitudes higher than 70 degrees and within such extensions to those areas as may be prescribed by the appropriate ATS authorities, grid tracks as determined by a network of lines parallel to the Greenwich Meridian superimposed on a polar stereographic chart in which the direction towards the North Pole is employed as the Grid North.

^{***}Except where, on the basis of regional air navigation agreements, from 090 to 269 degrees and from 270 to 089 degrees is prescribed to accommodate predominant traffic directions and appropriate transition procedures to be associated therewith are specified.

RVSM — **METRES**

b) in areas where metres are used for altitude and where, in accordance with regional air navigation agreements, a vertical separation minimum of 300 m is applied between 8 900 m and 12 500 m inclusive:*

					TRA	CK**					
Fr	om 000 e	degrees	to 179 de	grees***	,	Fr	om 180	degrees	to 359 de	grees***	,
IF	R Flights	8	VF	R Flight	s	IF	R Flight	;	VF	R Flight	s
	Lev	vel		Le	vel		Le	vel		Le	vel
Standard Metric	Metres	Feet	Standard Metric	Metres	Feet	Standard Metric	Metres	Feet	Standard Metric	Metres	Feet
0030	300	1 000	_	_	_	0060	600	2 000	_	_	_
0090	900	3 000	0105	1 050	3 500	0120	1 200	3 900	0135	1 350	4 400
0150	1 500	4 900	0165	1 650	5 400	0180	1 800	5 900	0195	1 950	6 400
0210	2 100	6 900	0225	2 250	7 400	0240	2 400	7 900	0255	2 550	8 400
0270	2 700	8 900	0285	2 850	9 400	0300	3 000	9 800	0315	3 150	10 300
0330	3 300	10 800	0345	3 450	11 300	0360	3 600	11 800	0375	3 750	12 300
0390	3 900	12 800	0405	4 050	13 300	0420	4 200	13 800	0435	4 350	14 300
0450	4 500	14 800	0465	4 650	15 300	0480	4 800	15 700	0495	4 950	16 200
0510	5 100	16 700	0525	5 250	17 200	0540	5 400	17 700	0555	5 550	18 200
0570	5 700	18 700	0585	5 850	19 200	0600	6 000	19 700	0615	6 150	20 200
0630	6 300	20 700	0645	6 450	21 200	0660	6 600	21 700	0675	6 750	22 100
0690	6 900	22 600	0705	7 050	23 100	0720	7 200	23 600	0735	7 350	24 100
0750	7 500	24 600	0765	7 650	25 100	0780	7 800	25 600	0795	7 950	26 100
0810	8 100	26 600	0825	8 250	27 100	0840	8 400	27 600	0855	8 550	28 100
0890	8 900	29 100				0920	9 200	30 100			
0950	9 500	31 100				0980	9 800	32 100			

					TRA	CK**					
Fre	om 000 d	legrees t	to 179 degr	ees***		Fre	om 180 d	legrees t	to 359 degi	ees***	
IF	R Flights	8	VFF	Flights		IF	R Flight	8	VFF	R Flights	
	Le	vel		Lev	el		Le	vel		Lev	el
Standard Metric	Metres	Feet	Standard Metric	Metres	Feet	Standard Metric	Metres	Feet	Standard Metric	Metres	Feet
1010	10 100	33 100				1040	10 400	34 100			
1070	10 700	35 100				1100	11 000	36 100			
1130	11 300	37 100				1160	11 600	38 100			
1190	11 900	39 100				1220	12 200	40 100			
1250	12 500	41 100				1310	13 100	43 000			
1370	13 700	44 900				1430	14 300	46 900			
1490	14 900	48 900				1550	15 500	50 900			
etc.	etc.	etc.				etc.	etc.	etc.			

- *Except when, on the basis of regional air navigation agreements, a modified table of cruising levels based on a nominal vertical separation minimum of 1 000 ft (300 m) is prescribed for use, under specified conditions, by aircraft operating above FL 410 within designated portions of the airspace.
- **Magnetic track, or in polar areas at latitudes higher than 70 degrees and within such extensions to those areas as may be prescribed by the appropriate ATS authorities, grid tracks as determined by a network of lines parallel to the Greenwich Meridian superimposed on a polar stereographic chart in which the direction towards the North Pole is employed as the Grid North.
- ***Except where, on the basis of regional air navigation agreements, from 090 to 269 degrees and from 270 to 089 degrees is prescribed to accommodate predominant traffic directions and appropriate transition procedures to be associated therewith are specified.

Non-RVSM — FEET

c) in other areas where feet are the primary unit of measurement for altitude:

					TRA	CK*							
	From 00	00 degrees	to 179	to 179 degrees**			From 180 degrees to 359 degrees**						
	IFR Flig	hts		VFR Flig	hts		IFR Flig	hts		VFR Flig	hts		
	Le	wel		Le	wel		Le	vel		Le	vel		
FL	Feet	Metres	FL	Feet	Metres	FL	Feet	Metres	FL	Feet	Metres		
010	1 000	300	_	_	_	020	2 000	600	_	_			
030	3 000	900	035	3 500	1 050	040	4 000	1 200	045	4 500	1 350		
050	5 000	1 500	055	5 500	1 700	060	6 000	1 850	065	6 500	2 000		
070	7 000	2 150	075	7 500	2 300	080	8 000	2 450	085	8 500	2 600		
090	9 000	2 750	095	9 500	2 900	100	10 000	3 050	105	10 500	3 200		
110	11 000	3 350	115	11 500	3 500	120	12 000	3 650	125	12 500	3 800		
130	13 000	3 950	135	13 500	4 100	140	14 000	4 250	145	14 500	4 400		
150	15 000	4 550	155	15 500	4 700	160	16 000	4 900	165	16 500	5 050		
170	17 000	5 200	175	17 500	5 350	180	18 000	5 500	185	18 500	5 650		
190	19 000	5 800	195	19 500	5 950	200	20 000	6 100	205	20 500	6 250		
210	21000	6 400	215	21 500	6 550	220	22 000	6 700	225	22 500	6 850		
230	23 000	7 000	235	23 500	7 150	240	24 000	7 300	245	24 500	7 450		
250	25 000	7 600	255	25 500	7 750	260	26 000	7 900	265	26 500	8 100		
270	27 000	8 250	275	27 500	8 400	280	28 000	8 550	285	28 500	8 700		
290	29 000	8 850	300	30 000	9 150	310	31 000	9 450	320	32 000	9 750		
330	33 000	10 050	340	34 000	10 350	350	35 000	10 650	360	36 000	10 950		
370	37 000	11 300	380	38 000	11600	390	39 000	11 900	400	40 000	12 200		
410	41 000	12 500	420	42 000	12 800	430	43 000	13 100	440	44 000	13 400		
450	45 000	13 700	460	46 000	14 000	470	47 000	14 350	480	48 000	14 650		
490	49 000	14 950	500	50 000	15 250	510	51 000	15 550	520	52 000	15 850		
etc.	etc.	etc.	etc.	etc.	etc.	etc.	etc.	etc.	etc.	etc.	etc.		

^{*}Magnetic track, or in polar areas at latitudes higher than 70 degrees and within such extensions to those areas as may be prescribed by the appropriate ATS authorities, grid tracks as determined by a network of lines parallel to the Greenwich Meridian superimposed on a polar stereographic chart in which the direction towards the North Pole is employed as the Grid North.

Non-RVSM — METRES

d) in other areas where metres are the primary unit of measurement for altitude:

^{**}Except where, on the basis of regional air navigation agreements, from 090 to 269 degrees and from 270 to 089 degrees is prescribed to accommodate predominant traffic directions and appropriate transition procedures to be associated therewith are specified.

	TRA				CK*							
F	rom 000	degrees	to 179 de	grees**		From 180 degrees to 359 degrees**						
IF	R Flight	S	VF	R Flight	s	IF	R Flights	S	VF	R Flight	s	
	Le	vel		Le	vel		Lev	vel		Lev	el	
Standard			Standard			Standard			Standard			
Metric	Metres	Feet	Metric	Metres	Feet	Metric	Metres	Feet	Metric	Metres	Feet	
0030	300	1 000	_	_	_	0060	600	2 000	_	_	_	
0090	900	3 000	0105	1 050	3 500	0120	1 200	3 900	0135	1 350	4 400	
0150	1 500	4 900	0165	1 650	5 400	0180	1 800	5 900	0195	1 950	6 400	
0210	2 100	6 900	0225	2 250	7 400	0240	2 400	7 900	0255	2 550	8 400	
0270	2 700	8 900	0285	2 850	9 400	0300	3 000	9 800	0315	3 150	10 300	
0330	3 300	10 800	0345	3 450	11 300	0360	3 600	11 800	0375	3 750	12 300	
0390	3 900	12 800	0405	4 050	13 300	0420	4 200	13 800	0435	4 350	14 300	
0450	4 500	14 800	0465	4 650	15 300	0480	4 800	15 700	0495	4 950	16 200	
0510	5 100	16 700	0525	5 250	17200	0540	5 400	17 700	0555	5 550	18 200	
0570	5 700	18 700	0585	5 850	19 200	0600	6 000	19 700	0615	6 150	20 200	
0630	6 300	20 700	0645	6 450	$21\ 200$	0660	6 600	21 700	0675	6 750	22 100	
0690	6 900	$22\ 600$	0705	7 050	23 100	0720	7 200	23 600	0735	7 350	24 100	
0750	7 500	24 600	0765	7 650	25 100	0780	7 800	25 600	0795	7 950	26 100	
0810	8 100	26 600	0825	8 250	27 100	0840	8 400	27 600	0855	8 550	28 100	
0890	8 900	29 100	0920	9 200	30 100	0950	9 500	31 100	0980	9 800	32 100	
1010	10 100	33 100	1040	10 400	34 100	1070	10 700	35 100	1100	11 000	36 100	
1130	11 300	37 100	1160	11 600	38 100	1190	11 900	39 100	1220	12 200	40 100	
1250	12 500	41 100	1280	12 800	42 100	1310	13 100	43 000	1370	13 700	44 000	
1370	13 700	44 900	1400	14 000	46 100	1430	14 300	46 900	1460	14 600	47 900	
1490	14 900	48 900	1520	15 200	49 900	1550	15 500	50 900	1580	15 800	51 900	
etc.	etc.	etc.	etc.	etc.	etc.	etc.	etc.	etc.	etc.	etc.	etc.	

^{*}Magnetic track, or in polar areas at latitudes higher than 70 degrees and within such extensions to those areas as may be prescribed by the appropriate ATS authorities, grid tracks as determined by a network of lines parallel to the Greenwich Meridian superimposed on a polar stereographic chart in which the direction towards the North Pole is employed as the Grid North.

APPENDIX 4. UNMANNED FREE BALLOONS

1. Classification of unmanned free balloons

Unmanned free balloons shall be classified as:

a) *light*: an unmanned free balloon which carries a payload of one or more packages with a combined mass of less than 4 kg,

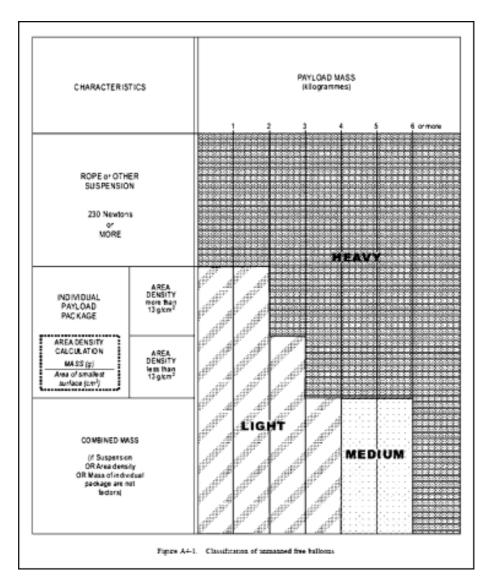
^{**}Except where, on the basis of regional air navigation agreements, from 090 to 269 degrees and from 270 to 089 degrees is prescribed to accommodate predominant traffic directions and appropriate transition procedures to be associated therewith are specified.

- unless qualifying as a heavy balloon in accordance with c) 2), 3) or 4) below; or
- b) *medium*: an unmanned free balloon which carries a payload of two or more packages with a combined mass of 4 kg or more, but less than 6 kg, unless qualifying as a heavy balloon in accordance with c) 2), 3) or 4) below; or
- c) *heavy*: an unmanned free balloon which carries a payload which:
 - 1) has a combined mass of 6 kg or more; or
 - 2) includes a package of 3 kg or more; or
 - 3) includes a package of 2 kg or more with an area density of more than 13 g per square centimetre; or
 - 4) uses a rope or other device for suspension of the payload that requires an impact force of 230 N or more to separate the suspended payload from the balloon.

2. General operating rules

- 2.1 An unmanned free balloon shall not be operated without appropriate authorization from the State from which the launch is made.
- 2.2 An unmanned free balloon, other than a light balloon used exclusively for meteorological purposes and operated in the manner prescribed by the appropriate authority, shall not be operated across the territory of another State without appropriate authorization from the other State concerned.
- 2.3 The authorization referred to in 2.2 shall be obtained prior to the launching of the balloon if there is reasonable expectation, when planning the operation, that the balloon may drift into airspace over the territory of another State. Such authorization may be obtained for a series of balloon flights or for a particular type of recurring flight, e.g. atmospheric research balloon flights.
- 2.4 An unmanned free balloon shall be operated in accordance with conditions specified by the State of Registry and the State(s) expected to be overflown.
- 2.5 An unmanned free balloon shall not be operated in such a manner that impact of the balloon, or any part thereof, including its payload, with the surface of the earth, creates a hazard to persons or property not associated with the operation.

2.6 A heavy unmanned free balloon shall not be operated over the high seas without prior coordination with the appropriate ATS authority.



3. Operating limitations and equipment requirements

- 3.1 A heavy unmanned free balloon shall not be operated without authorization from the appropriate ATS authority at or through any level below 18 000 m (60 000 ft) pressure-altitude at which:
 - a) there are clouds or obscuring phenomena of more than four oktas coverage; or

- b) the horizontal visibility is less than 8 km.
- 3.2 A heavy or medium unmanned free balloon shall not be released in a manner that will cause it to fly lower than 300 m (1 000 ft) over the congested areas of cities, towns or settlements or an openair assembly of persons not associated with the operation.
- 3.3 A heavy unmanned free balloon shall not be operated unless:
 - a) it is equipped with at least two payload flight termination devices or systems, whether automatic or operated by telecommand, that operate independently of each other;
 - b) for polyethylene zero-pressure balloons, at least two methods, systems, devices, or combinations thereof, that function independently of each other are employed for terminating the flight of the balloon envelope;
 - c) the balloon envelope is equipped with either a radar reflective device(s) or radar reflective material that will present an echo to surface radar operating in the 200 MHz to 2 700 MHz frequency range, and/or the balloon is equipped with such other devices as will permit continuous tracking by the operator beyond the range of ground-based radar.
- 3.4 A heavy unmanned free balloon shall not be operated under the following conditions:
 - a) in an area where ground-based SSR equipment is in use, unless it is equipped with a secondary surveillance radar transponder, with pressure-altitude reporting capability, which is continuously operating on an assigned code, or which can be turned on when necessary by the tracking station; or
 - b) in an area where ground-based ADS-B equipment is in use, unless it is equipped with an ADS-B transmitter, with pressure-altitude reporting capability, which is continuously operating or which can be turned on when necessary by the tracking station.
- 3.5 An unmanned free balloon that is equipped with a trailing antenna that requires a force of more than 230 N to break it at any point shall not be operated unless the antenna has coloured pennants or streamers that are attached at not more than 15 m intervals.
- 3.6 A heavy unmanned free balloon shall not be operated below 18 000 m (60 000 ft) pressure-altitude between sunset and sunrise or such other period between sunset and sunrise (corrected to the

- altitude of operation) as may be prescribed by the appropriate ATS authority, unless the balloon and its attachments and payload, whether or not they become separated during the operation, are lighted.
- 3.7 A heavy unmanned free balloon that is equipped with a suspension device (other than a highly conspicuously coloured open parachute) more than 15 m long shall not be operated between sunrise and sunset below 18 000 m (60 000 ft) pressurealtitude unless the suspension device is coloured in alternate bands of high conspicuity colours or has coloured pennants attached.

4. Termination

The operator of a heavy unmanned free balloon shall activate the appropriate termination devices required by 3.3 a) and b) above:

- a) when it becomes known that weather conditions are less than those prescribed for the operation;
- b) if a malfunction or any other reason makes further operation hazardous to air traffic or to persons or property on the surface; or
- c) prior to unauthorized entry into the airspace over another State's territory.

5. Flight notification

5.1 Pre-flight notification

- 5.1.1 Early notification of the intended flight of an unmanned free balloon in the medium or heavy category shall be made to the appropriate air traffic services unit not less than seven days before the date of the intended flight.
- 5.1.2 Notification of the intended flight shall include such of the following information as may be required by the appropriate air traffic services unit:
 - a) balloon flight identification or project code name;
 - b) balloon classification and description;
 - c) SSR code, aircraft address or NDB frequency as applicable;
 - d) operator's name and telephone number;
 - e) launch site;
 - f) estimated time of launch (or time of commencement and completion of multiple launches);

- g) number of balloons to be launched and the scheduled interval between launches (if multiple launches);
- h) expected direction of ascent;
- i) cruising level(s) (pressure-altitude);
- j) the estimated elapsed time to pass 18 000 m (60 000 ft) pressure-altitude or to reach cruising level if at or below 18 000 m (60 000 ft), together with the estimated location;
- k) the estimated date and time of termination of the flight and the planned location of the impact/recovery area. In the case of balloons carrying out flights of long duration, as a result of which the date and time of termination of the flight and the location of impact cannot be forecast with accuracy, the term "long duration" shall be used.
- 5.1.3 Any changes in the pre-launch information notified in accordance with 5.1.2 above shall be forwarded to the air traffic services unit concerned not less than 6 hours before the estimated time of launch, or in the case of solar or cosmic disturbance investigations involving a critical time element, not less than 30 minutes before the estimated time of the commencement of the operation.

5.2 Notification of launch

Immediately after a medium or heavy unmanned free balloon is launched the operator shall notify the appropriate air traffic services unit of the following:

- a) balloon flight identification;
- b) launch site;
- c) actual time of launch;
- d) estimated time at which 18 000 m (60 000 ft) pressurealtitude will be passed, or the estimated time at which the cruising level will be reached if at or below 18 000 m (60 000 ft), and the estimated location; and
- e) any changes to the information previously notified in accordance with 5.1.2 g) and h).

5.3 Notification of cancellation

The operator shall notify the appropriate air traffic services unit immediately it is known that the intended flight of a medium or heavy unmanned free balloon, previously notified in accordance with 5.1, has been cancelled.

6. Position recording and reports

- 6.1 The operator of a heavy unmanned free balloon operating at or below 18 000 m (60 000 ft) pressure-altitude shall monitor the flight path of the balloon and forward reports of the balloon's position as requested by air traffic services. Unless air traffic services require reports of the balloon's position at more frequent intervals, the operator shall record the position every 2 hours.
- 6.2 The operator of a heavy unmanned free balloon operating above 18 000 m (60 000 ft) pressure-altitude shall monitor the flight progress of the balloon and forward reports of the balloon's position as requested by air traffic services. Unless air traffic services require reports of the balloon's position at more frequent intervals, the operator shall record the position every 24 hours.
- 6.3 If a position cannot be recorded in accordance with 6.1 and 6.2, the operator shall immediately notify the appropriate air traffic services unit. This notification shall include the last recorded position. The appropriate air traffic services unit shall be notified immediately when tracking of the balloon is re-established.
- 6.4 One hour before the beginning of planned descent of a heavy unmanned free balloon, the operator shall forward to the appropriate ATS unit the following information regarding the balloon:
 - a) the current geographical position;
 - b) the current level (pressure-altitude);
 - c) the forecast time of penetration of 18 000 m (60 000 ft) pressure-altitude, if applicable;
 - d) the forecast time and location of ground impact.
- 6.5 The operator of a heavy or medium unmanned free balloon shall notify the appropriate air traffic services unit when the operation is ended.

PART II

NATIONAL STANDARDS

Definitions for this Part

1.1 The terms used in this Part shall have the same meanings as the same terms defined in Chapter 1 of Part I.

- (a) For the purpose of this Part, the horizontal plane of a light shown by an aircraft means the plane which would be the horizontal plane passing through the source of that light, if the aircraft were in level flight.
- (b) Where by reason of the physical construction of an aircraft it is necessary to fit more than one lamp in order to show a light required by this Part, the lamps shall be so fitted and constructed that, so far as is reasonably practicable, not more than one such lamp is visible from any one point outside the aircraft.
- (c) Where in this Part a light is required to show through specified angles in the horizontal plane, the lamps giving such light shall be so constructed and fitted that the light is visible from any point in any vertical plane within those angles throughout angles of 90° above and below the horizontal plane, but, so far as is reasonably practicable, through no greater angle, either in the horizontal plane or the vertical plane.
- (d) Where in this Part a light is required to show in all directions the lamps giving such light shall be so constructed and fitted that, so far as is reasonably practicable, the light is visible from any point in the horizontal plane and on any vertical plane passing through the source of that light.

Meaning of Standard Atmosphere

2. For the purpose of the definition of "pressure-altitude" in Chapter 1 of Part I, "Standard atmosphere" means an atmosphere defined as follows:

- (a) the air is a perfect dry gas;
- (b) the physical constants are:
 - Sea level mean molar mass: M₀ = 28.964420 × 10⁻³ kg mol⁻¹
 - Sea level atmospheric pressure: P₀ = 1013.250 hPa
 - Sea level temperature: t₀ = 15°C

$$T_0 = 288.15 \text{ K}$$

- Sea level atmospheric density: ρ₀ = 1.2250 kg m⁻³
- Temperature of the ice point: Ti = 273.15 K
- Universal gas constant: R* = 8.31432 JK⁻¹mol⁻¹
- (c) the temperature gradients are:

Geopotenti (ki		Temperature gradient (Kelvin per standard geopoten		
From	To	kilometre)		
-5.0	11.0	-6.5		
11.0	20.0	0.0		
20.0	32.0	+1.0		
32.0	47.0	+2.8		
47.0	51.0	0.0		
51.0	71.0	-2.8		
71.0	80.0	-2.0		

Reporting Hazardous Conditions

3. The pilot-in-command of an aircraft shall, on meeting with hazardous conditions in the course of a flight, or as soon as possible thereafter, send to the appropriate air traffic control unit by the quickest means available information containing such particulars of the hazardous conditions as may be pertinent to the safety of other aircraft.

Practice Instrument Approaches

- 4. Within Singapore, an aircraft shall not carry out instrument approach practice when flying in Visual Meteorological Conditions unless
 - (a) the appropriate air traffic control unit has previously been informed that the flight is to be made for the purpose of instrument approach practice; and
 - (b) if the flight is not being carried out in simulated instrument flight conditions, an observer approved by the Chief Executive is carried in such a position in the aircraft that he has an adequate

field of vision and can readily communicate with the pilot flying the aircraft

Failure of Navigation Lights

5. In Singapore, in the event of the failure of any light which is required by this Part to be displayed in flight, if the light cannot be immediately repaired or replaced the aircraft shall land as soon as in the opinion of the pilot-in-command of the aircraft it can safely do so, unless authorised by the appropriate air traffic control unit to continue its flight.

Flying Machines

6.1

A flying machine when flying at night shall display lights as follows:

- (a) in the case of a flying machine registered in Singapore having a maximum total weight authorised of more than 5,700 kg, it shall display the system of lights specified in 6.2(b);
- (b) in the case of a flying machine registered in Singapore having a maximum total weight authorised of 5,700 kg or less, any one of the following systems of lights
 - (i) that specified in 6.2(a);
 - (ii) that specified in 6.2(b); or
 - (iii) that specified in 6.2(d) excluding 6.2(d)(ii); and
- (c) in the case of any other flying machine one of the systems of lights specified in 6.2.

6.2

The systems of lights referred to in 6.1 are as follows:

- (a) (i) a green light of at least 5 candela showing to the starboard side through an angle of 110° from dead ahead in the horizontal plane;
 - (ii) a red light of at least 5 candela showing to the port side through an angle of 110° from dead ahead in the horizontal plane; and
 - (iii) a white light of at least 3 candela showing through angles of 70° from dead astern to each side in the horizontal plane, all being steady lights;
- (b) (i) the lights specified in (a); and

- (ii) an anti-collision light;
- (c) the lights specified in (a), but all being flashing lights flashing together; and
- (d) the lights specified in (a), but all being flashing lights flashing together in alternation with one or both of the following:
 - (i) A flashing white light of at least 20 candela showing in all directions;
 - (ii) a flashing red light of at least 20 candela showing through angles of 70° from dead astern to each side in the horizontal plane.
- 6.3 If the lamp showing either the red or the green light specified in 6.2(a) is fitted more than two metres from the wing tip, a lamp may, notwithstanding 3.2.3.1 of Part I, be fitted at the wing tip to indicate its position, showing a steady light of the same colour through the same angle.

Gliders

7. A glider while flying at night shall display either a steady red light of at least 5 candela showing in all directions, or lights in accordance with 6.2 and 6.3 of this Part.

Free Balloons

8. A free balloon while flying at night shall display a steady red light, of at least 5 candela, showing in all directions, suspended not less than 5 metres and not more than 10 metres below the basket, or if there is no basket, below the lowest part of the balloon.

Captive Balloons and Kites

- 9.1 A captive balloon or kite while flying at night at a height exceeding 60 metres above the surface shall display lights as follows:
 - (a) a group of two steady lights consisting of a white light placed 4 metres above a red light, both being of at least 5 candela and showing in all directions, the white light being placed not less than 5 metres or more than 10 metres below the basket, or, if there is no basket, below the lowest part of the balloon or kite;
 - (b) on the mooring cable, at intervals of not more than 300 metres measured from the group of lights referred to in (a), groups of

- lights of the colour and power and in the relative position specified in that sub-paragraph, and, if the lowest group of lights is obscured by cloud, an additional group below the cloud base; and
- (c) on the surface, a group of 3 flashing lights arranged in a horizontal plane at the apexes of a triangle, approximately equilateral, each side of which measures at least 25 metres; one side of the triangle shall be approximately at right angles to the horizontal projection of the cable and shall be delimited by two red lights; the third light shall be a green light so placed that the triangle encloses the object on the surface to which the balloon or kite is moored.
- 9.2 A captive balloon while flying by day at a height exceeding 60 metres above the surface shall have attached to its mooring cable at intervals of not more than 200 metres measured from the basket, or, if there is no basket, from the lowest part of the balloon, tubular streamers not less than 40 cm in diameter and two metres in length, and marked with alternate bands of red and white 50 cm wide.
- 9.3 A kite flown in the circumstances referred to in 9.2 shall have attached to its mooring cable either
 - (a) tubular streamers as specified in 9.2; or
 - (b) at intervals of not more than 100 metres measured from the lowest part of the kite, streamers of not less than 80 cm long and 30 cm wide at their widest part and marked with alternate bands of red and white 10 cm wide.

Airships

- 10.1 Except as provided in 10.2, an airship while flying at night shall display the following steady lights:
 - (a) a white light of at least 5 candela showing through angles of 110° from dead ahead to each side in the horizontal plane;
 - (b) a green light of at least 5 candela showing to the starboard side through an angle of 110° from dead ahead in the horizontal plane;
 - (c) a red light of at least 5 candela showing to the port side through an angle of 110° from dead ahead in the horizontal plane; and
 - (d) a white light of at least 5 candela showing through angles of 70° from dead astern to each side in the horizontal plane.

- 10.2 An airship while flying at night shall display, if it is not under command, or has voluntarily stopped its engines, or is being towed, the following steady lights:
 - (a) the white lights referred to in 10.1(a) and (d);
 - (b) two red lights, each of at least 5 candela and showing in all directions suspended below the control car so that one is at least 4 metres above the other and at least 8 metres below the control car; and
 - (c) if the airship is making way but not otherwise, the green and red lights referred to in 10.1(b) and (c):

Provided that an airship while picking up its moorings, notwithstanding that it is not under command, shall display only the lights specified in 10.1.

- 10.3 An airship, while moored within Singapore by night, shall display the following lights:
 - (a) when moored to a mooring mast, at or near the rear a white light of at least 5 candela showing in all directions;
 - (b) when moored otherwise than to a mooring mast
 - (i) a white light of at least 5 candela showing through angles of 110° from dead ahead to each side in the horizontal plane; and
 - (ii) a white light of at least 5 candela showing through angles of 70° from dead astern to each side in the horizontal plane.
- 10.4 An airship while flying by day, if it is not under command, or has voluntarily stopped its engines, or is being towed, shall display two black balls suspended below the control car so that one is at least 4 metres above the other and at least 8 metres below the control car.
- 10.5 For the purpose of 10.1 to 10.4
 - (a) an airship shall be deemed not to be under command when it is unable to execute a manoeuvre which it may be required to execute by or under this Part; and
 - (b) an airship shall be deemed to be making way when it is not moored and is in motion relative to the air.

Weather Reports and Forecasts

- 11.1 Immediately before an aircraft flies the pilot-in-command of the aircraft shall examine the current reports and forecasts of the weather conditions on the proposed flight path, being reports and forecasts which it is reasonably practicable for him to obtain in order to determine whether Instrument Meteorological Conditions prevail or are likely to prevail during any part of the flight.
- 11.2 An aircraft which is unable to communicate by radio with an air traffic control unit at the aerodrome of destination shall not begin a flight to an aerodrome within a control zone if the information which it is reasonably practicable for the pilot-in-command of the aircraft to obtain indicates that it will arrive at that aerodrome when the ground visibility is less than 8 km or the cloud ceiling is less than 1,500 feet, unless the pilot-in-command of the aircraft has obtained from an air traffic control unit at that aerodrome permission to enter the aerodrome traffic zone.

Right-hand Traffic Rule

12. An aircraft which is flying within Singapore in sight of the ground and following a road, railway, canal or coastline, or any other line of landmarks, shall keep such line of landmarks on its left.

Visual Signals

13. The pilot-in-command of an aeroplane on, or in the traffic zone of an aerodrome shall observe such visual signals as may be displayed at, or directed to him from, the aerodrome by the authority of the person in charge of the aerodrome and shall obey any instruction which may be given to him by means of such signals:

Provided that he shall not be required to obey the signals referred to in rule 5.1 of Appendix 1 of Part I if in his opinion it is inadvisable to do so in the interests of safety.

Dropping of Tow Ropes, etc.

- 14. Tow ropes, banners or similar articles towed by aircraft shall not be dropped from aircraft except at an aerodrome and
 - (a) in accordance with arrangements made with an air traffic control unit at the aerodrome and with the aerodrome operator; and
 - (b) in the area designated by a yellow cross with two arms 6 metres long by 1 metre wide at right angles and when the aircraft is flying in the direction appropriate for landing.

Special Rules for Certain Aerodromes

15. The Chief Executive may make special rules for the operation of aircraft in the vicinity of notified aerodromes. Such special rules unless expressly stated otherwise, shall apply in addition to the other rules in this Schedule.

,,

Amendment of Twelfth Schedule

- **29.** The Twelfth Schedule to the principal Order is amended
 - (a) by inserting, immediately after paragraph 6A, the following paragraph:

"Approval or certificate for inspection, overhaul, repair, replacement and modification of aircraft or aircraft components (Paragraph 8A(2))

- 6B. The fee to be paid by an applicant for the issue of a certificate or other form of written approval under paragraph 8A(2) of the Order for the maintenance of aircraft or aircraft components shall be as follows:
 - (a) in respect of a Maintenance Organisation Approval specified in the Singapore Airworthiness Requirements, the fee shall be \$1,100 per annum for each branch of the applicant's organisation in a different geographical location; and
 - (b) in respect of any other certificate or approval, there shall be no fee.";
- (b) by deleting "10(4)(d)," in the heading of paragraph 7;
- (c) by deleting the words "10(4)(d) or" in paragraph 7(1);
- (d) by deleting the word "simulator" in paragraph 7(4) and substituting the words "flight simulation training device"; and
- (e) by inserting, immediately after the word "Minister" in paragraph 14, the words "or the Chief Executive".

Amendment of Thirteenth Schedule

- **30.** The Thirteenth Schedule to the principal Order is amended
 - (a) by inserting, immediately below the words "Paragraph 75." in Part A, the words "Paragraph 88A(3).";
 - (b) by inserting, immediately below the words "Paragraph 8." in Part B, the words "Paragraph 8A.";
 - (c) by inserting, immediately below the words "Paragraph 50." in Part B, the words "Paragraph 50A."; and
 - (d) by deleting the words "Paragraph 62 (except sub-paragraph (4))" in Part B and substituting the words "Paragraph 62(3) and (5)".

Miscellaneous amendments

- **31.** The principal Order is amended
 - (a) by deleting the words "chief executive officer" wherever they appear in the following provisions and substituting in each case the words "Chief Executive":
 - (i) paragraphs 2(1) (definitions of "aircraft component", "certificate of release to service", "equivalent release document" and "log book"), (sub-paragraph (i)(c) of the proviso), 4(14), 5(3)(a), 6(1) (sub-paragraph (i)(b) of the proviso), 7(1), (2), (5) and (7) to (11), 8(1), (2) and (3), 9(1)(a), (3), (4)(b) and (c), (7)(c) and (11), 10(2) and (4)(e), 11(1), (2), (5) and (9), 12(2), (3), (5)(b) and (7), 13(3) and (5), 14(1), 16(1) and (2), 17, 18(3B), (4)(b) and (8)(c), 26(3), 28(9), 29(5), 34(2)(d)(ii), 36(1), 36A(b), 37(2), 40(2) (sub-paragraph (f) of the proviso), 42(3)(c), (5), (6) and (7), 44(2)(sub-paragraph (a) of the proviso) and (8) (sub-paragraph (a) of the proviso), 51(3)(a)(ii), 55A(1) to (5), 63(1), 72A(3), (5) and (5A), 73A, 77(2), 82, 87(2), (3) and (4) and 88(3) and (5);

- (ii) Second Schedule (paragraphs (3) and (6) of the A Conditions and paragraphs (1), (5)(c) and (6) of the B Conditions);
- (iii) Fifth Schedule (paragraph 3 and item 2(b)(iv) in paragraph 4);
- (iv) Ninth Schedule (sub-paragraph (g) of Part C); and
- (v) Twelfth Schedule (paragraphs 2(a), 3, 4 and 18(1));
- (b) by deleting the word "Minister" wherever it appears in the following provisions and substituting in each case the words "Chief Executive":
 - (i) paragraphs 3(2), 4(1), (2), (4) to (10), (11), (12), (13) and (16), 18(7) and (9), 19(2)(*b*), (3), (4)(i) and (8)(*b*), 20(1), (2)(*c*), (3), (4), (6), (7), (8), (11), (12) and (13), 21, 25(3), (3A), (3B) and (3C), 28(6)(*a*) and 64(1);
 - (ii) First Schedule (paragraph 1 of Part B);
 - (iii) Second Schedule (paragraph (2) of the B Conditions);
 - (iv) Fifth Schedule (item 2(e)(i) in paragraph 4);
 - (v) Ninth Schedule (paragraph 1(1)(b), (2)(b) and (e)(i), (3) and (6) (definition of "approved") of Part B and paragraph (1) (definition of "approved") of Part D); and
 - (vi) Twelfth Schedule (paragraph 1); and
- (c) by deleting the word "Minister's" in paragraph 1(2)(e)(ii) of Part B of the Ninth Schedule and substituting the words "Chief Executive's".

Savings

32.—(1) Any licence, certificate, permit, approval, order or other document issued, granted or made by the Minister under any provision of the principal Order in force immediately before 15th May 2010 and which remains valid on that date shall, as from

that date, continue and be deemed to have been issued, granted or made by the Chief Executive under the corresponding provision of the principal Order as amended by this Order.

(2) Where any application for any licence, certificate, permit or other approval which has been made to the Minister under any provision of the principal Order in force immediately before 15th May 2010 is still pending on that date, such application shall, as from that date, be deemed to be an application that has been made to the Chief Executive under the corresponding provision of the principal Order as amended by this Order.

[G.N. Nos. S 573/91; S 49/92; S 60/92; S 180/92; S 61/93; S 199/93; S 8/94; S 67/98; S 325/2000; S 384/2000; S 166/2002; S 56/2003; S 440/2003; S 581/2003; S 331/2005; S 781/2005; S 487/2006; S 640/2006; S 299/20097

Made this 14th day of May 2010.

CHOI SHING KWOK
Permanent Secretary,
Ministry of Transport,
Singapore.

[MOT/CA.271.10.03.0.13; CAAS/LE/LGN/C1.09; AG/LLRD/SL/6/2010/1 Vol. 2]