First published in the Government Gazette, Electronic Edition, on 30 January 2024 at 5 pm.

No. S 50

INFRASTRUCTURE PROTECTION ACT 2017

INFRASTRUCTURE PROTECTION (PROTECTED PLACES) (NO. 7) ORDER 2024

ARRANGEMENT OF PARAGRAPHS

Paragraph

- 1. Citation and commencement
- 2. Premises declared to be protected places
- 3. Revocations
 The Schedule

In exercise of the powers conferred by sections 14(1) and 19(1) of the Infrastructure Protection Act 2017, the Minister for Home Affairs makes the following Order:

Citation and commencement

1. This Order is the Infrastructure Protection (Protected Places) (No. 7) Order 2024 and comes into operation on 31 January 2024.

Premises declared to be protected places

2. The premises described in the second column of the Schedule are declared to be protected places for the purposes of the Act, and the person specified in the first column of that Schedule is designated as the authority of the corresponding protected place.

Revocations

- **3.**—(1) In the Protected Places (No. 8) Order 2012 (G.N. No. S 453/2012), in the Schedule, delete items (7) and (20).
- (2) In the Protected Places (No. 5) Order 2013 (G.N. No. S 306/2013), in the Schedule, delete items (1) and (2).

- (3) In the Protected Places (No. 6) Order 2013 (G.N. No. S 307/2013), in the Schedule, delete items (1), (2) and (3).
- (4) In the Protected Places (No. 8) Order 2013 (G.N. No. S 309/2013), in the Schedule, delete item (1).
- (5) In the Protected Places (No. 6) Order 2014 (G.N. No. S 532/2014), in the Schedule, delete item (5).
- (6) In the Protected Places (No. 4) Order 2018 (G.N. No. S 407/2018), in the Schedule, delete item (1).

THE SCHEDULE

Paragraph 2

First column

Second column

The Authority

Protected Place

1. Chief Executive Officer, SP PowerGrid Ltd

AIDA STREET SUBSTATION

All that area comprised in part of Lot 04053L in Mukim No. 27 occupied by "AIDA STREET SUBSTATION" containing an area of about 3535.3 square metres and bounded approximately as follows:

Commencing at a point 33796.583 metres North and 38475.301 metres East of the Singapore Land Authority SVY 21 Datum, the boundaries run along successive lines of coordinates approximately as follows:

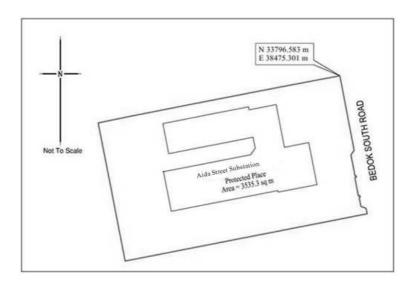
Northing	Easting
33796.583	38475.301
33772.642	38479.854
33771.260	38478.812
33764.499	38480.144
33764.569	38480.467
33764.079	38480.563
33763.974	38480.073
33758.073	38481.212
33758.188	38481.706

THE SCHEDULE — continued

First column	Second	column
The Authority	Protecte	ed Place
	33757.683	38481.813
	33757.603	38481.473
	33754.710	38482.016
	33754.138	38483.641
	33752.350	38484.034
	33737.217	38406.569
	33763.704	38401.434
	33781.485	38397.922
	33783.491	38407.648
	33787.217	38426.477
	33793.045	38456.615

to the point of commencement.

The boundaries of "AIDA STREET SUBSTATION" are more particularly delineated in the Survey Plan set out below.



First column

Second column

The Authority

Protected Place

2. Chief Executive Officer, SP PowerGrid Ltd

ALJUNIED SUBSTATION

All that area comprised in part of Lots 08130M and 06195N in Mukim No. 24 occupied by "ALJUNIED SUBSTATION" containing an area of about 2466.4 square metres and bounded approximately as follows:

Commencing at a point 34712.675 metres North and 33097.491 metres East of the Singapore Land Authority SVY 21 Datum, the boundaries run along successive lines of coordinates approximately as follows:

Easting
33097.491
33100.946
33102.476
33108.657
33110.283
33122.888
33116.874
33092.119
33092.081
33081.259
33060.167
33075.453

5

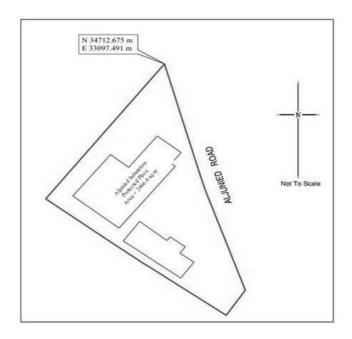
First column

Second column

The Authority

Protected Place

The boundaries of "ALJUNIED SUBSTATION" are more particularly delineated in the Survey Plan set out below.



First column

Second column

The Authority

Protected Place

3. Chief Executive Officer, SP PowerGrid Ltd

ANG MO KIO SUBSTATION

All that area comprised in part of Lot 16904X in Mukim No. 18 occupied by "ANG MO KIO SUBSTATION" containing an area of about 5333.6 square metres and bounded approximately as follows:

Commencing at a point 39105.269 metres North and 30629.967 metres East of the Singapore Land Authority SVY 21 Datum, the boundaries run along successive lines of coordinates approximately as follows:

Northing	Easting
39105.269	30629.967
39105.343	30642.710
39105.422	30667.773
39105.397	30680.469
39105.501	30693.152
39105.416	30700.700
39092.735	30700.933
39080.027	30700.810
39052.323	30700.774
39039.743	30700.773
39027.859	30700.710
39030.131	30645.325
39030.577	30638.370
39032.783	30634.355
39036.387	30631.598
39038.530	30631.030
39053.460	30630.581

7

First column

Second column

The Authority

Protected Place

39078.726

30630.286

39098.862

30629.954

to the point of commencement.

The boundaries of "ANG MO KIO SUBSTATION" are more particularly delineated in the Survey Plan set out below.



First column

Second column

The Authority

Protected Place

4. Chief Executive Officer, SP PowerGrid Ltd

NEW ARMENIAN STREET SUBSTATION

All that area comprised in part of Lot 00156V in Town Subdivision No. 10 occupied by "NEW ARMENIAN STREET SUBSTATION" containing an area of about 722.8 square metres and bounded approximately as follows:

Commencing at a point 30747.772 metres North and 29843.604 metres East of the Singapore Land Authority SVY 21 Datum, the boundaries run along successive lines of coordinates approximately as follows:

Northing	Easting
30747.772	29843.604
30735.876	29865.316
30710.388	29850.770
30722.326	29829.113
30722.607	29829.258
30722.561	29829.347
30739.137	29838.820
30739.192	29838.732
30742.428	29840.580
30742.401	29840.636
30747.439	29843.503
30747.477	29843.438

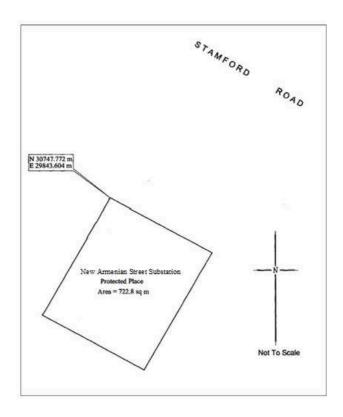
First column

Second column

The Authority

Protected Place

The boundaries of "NEW ARMENIAN STREET SUBSTATION" are more particularly delineated in the Survey Plan set out below.



First column

Second column

The Authority

Protected Place

5. Chief Executive Officer, SP PowerGrid Ltd

ATTAP VALLEY STATION

All that area comprised in part of Lot 05407W in Mukim No. 13 occupied by "ATTAP VALLEY STATION" containing an area of about 5991.8 square metres and bounded approximately as follows:

Commencing at a point 49256.281 metres North and 23336.585 metres East of the Singapore Land Authority SVY 21 Datum, the boundaries run along successive lines of coordinates approximately as follows:

Northing	Easting
49256.281	23336.585
49254.440	23337.797
49240.210	23347.169
49171.663	23392.254
49195.515	23429.248
49108.200	23486.641
49108.097	23533.123
49114.090	23532.589
49114.183	23492.535
49114.296	23491.504
49114.614	23490.502
49115.124	23489.594
49115.809	23488.809
49255.622	23396.922

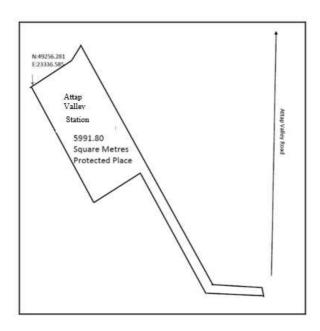
11 S **50/2024**

THE SCHEDULE — continued

First column	Second	column
The Authority	Protecte	ed Place
	49281.922	23379.650
	49288.879	23374.767
	49277.086	23368.847

to the point of commencement.

The boundaries of "ATTAP VALLEY STATION" are more particularly delineated in the Survey Plan set out below.



First column

Second column

The Authority

Protected Place

6. Chief Executive Officer, SP PowerGrid Ltd

BANYAN DRIVE SUBSTATION

All that area comprised in part of Lot 01124P in Mukim No. 34 occupied by "BANYAN DRIVE SUBSTATION" containing an area of about 2603.4 square metres and bounded approximately as follows:

Commencing at a point 27082.813 metres North and 10353.505 metres East of the Singapore Land Authority SVY 21 Datum, the boundaries run along successive lines of coordinates approximately as follows:

Northing	Easting
27082.813	10353.505
27116.706	10400.618
27080.357	10426.767
27046.338	10379.660

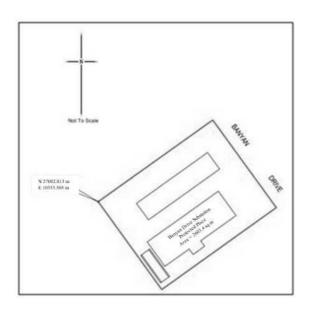
First column

Second column

The Authority

Protected Place

The boundaries of "BANYAN DRIVE SUBSTATION" are more particularly delineated in the Survey Plan set out below.



S 50/2024 14

THE SCHEDULE — continued

First column

Second column

The Authority

Protected Place

7. Chief Executive Officer, SP PowerGrid Ltd

BEDOK SUBSTATION

All that area comprised in part of Lots 06911T and 02524W in Mukim No. 28 occupied by "BEDOK SUBSTATION" containing an area of about 5130.6 square metres and bounded approximately as follows:

Commencing at a point 35106.263 metres North and 39103.645 metres East of the Singapore Land Authority SVY 21 Datum, the boundaries run along successive lines of coordinates approximately as follows:

Northing	Easting
35106.263	39103.645
35109.713	39120.510
35112.119	39132.782
35118.199	39164.790
35108.403	39166.625
35088.850	39169.978
35066.885	39173.630
35050.357	39176.278
35050.280	39176.290
35043.173	39177.527
35042.971	39177.562
35036.000	39178.775
35028.663	39141.642
35024.428	39119.570
35042.638	39115.987
35085.029	39107.711

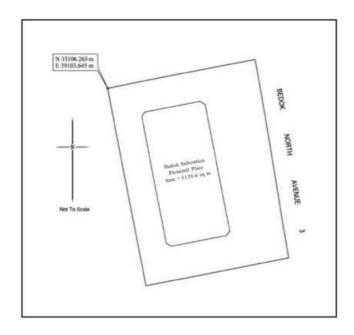
First column

Second column

The Authority

Protected Place

The boundaries of "BEDOK SUBSTATION" are more particularly delineated in the Survey Plan set out below.



First column

Second column

The Authority

Protected Place

8. Chief Executive Officer, SP PowerGrid Ltd

BOON LAY WAY SUBSTATION

All that area comprised in part of Lot 06691A in Mukim No. 5 occupied by "BOON LAY WAY SUBSTATION" containing an area of about 5289.6 square metres and bounded approximately as follows:

Commencing at a point 34767.191 metres North and 18620.918 metres East of the Singapore Land Authority SVY 21 Datum, the boundaries run along successive lines of coordinates approximately as follows:

Northing	Easting
34767.191	18620.918
34768.464	18632.032
34769.450	18642.553
34770.145	18647.765
34729.154	18652.102
34709.615	18654.231
34690.944	18656.771
34684.829	18657.652
34681.770	18658.063
34672.131	18659.380
34654.286	18661.871
34644.080	18663.190
34655.057	18650.747
34663.117	18641.729

THE SCHEDULE — continued

First column	Second	column
The Authority	Protecte	ed Place
	34663.314	18641.560
	34664.293	18640.434
	34664.478	18640.234
	34667.638	18636.487
	34672.550	18631.169
	34673.037	18630.607
	34676.931	18626.181
	34677.377	18625.613
	34680.838	18621.702
	34712.461	18585.597
	34720.175	18579.096
	34738.083	18595.420
	34740.426	18597.250
	34742.780	18599.251
	34760.438	18614.810

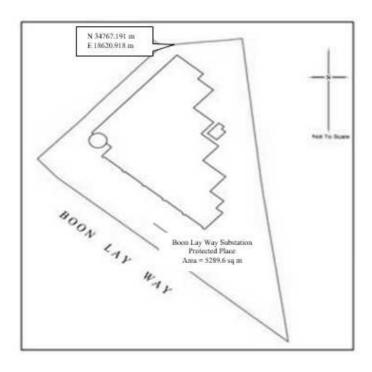
First column

Second column

The Authority

Protected Place

The boundaries of "BOON LAY WAY SUBSTATION" are more particularly delineated in the Survey Plan set out below.



First column

The Authority

9. Chief Executive Officer, SP PowerGrid Ltd Second column

Protected Place

BUKIT BATOK CRESCENT SUBSTATION

All that area comprised in Lot 07741L in Mukim No. 5 occupied by "BUKIT BATOK CRESCENT SUBSTATION" containing an area of about 1428.2 square metres and bounded approximately as follows:

Commencing at a point 35647.144 metres North and 19382.779 metres East of the Singapore Land Authority SVY 21 Datum, the boundaries run along successive lines of coordinates approximately as follows:

Northing	Easting
35647.144	19382.779
35601.039	19356.853
35614.281	19333.322
35660.377	19359.246

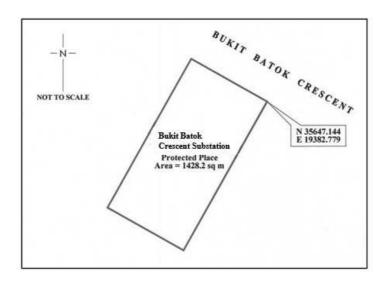
First column

Second column

The Authority

Protected Place

The boundaries of "BUKIT BATOK CRESCENT SUBSTATION" are more particularly delineated in the Survey Plan set out below.



First column

Second column

The Authority

Protected Place

Chief Executive Officer SP PowerGrid Ltd

10. Chief Executive Officer, BUKIT BATOK SUBSTATION

All that area comprised in part of Lot 06661K in Mukim No. 5 occupied by "BUKIT BATOK SUBSTATION" containing an area of about 3928.8 square metres and bounded approximately as follows:

Commencing at a point 35984.016 metres North and 19283.250 metres East of the Singapore Land Authority SVY 21 Datum, the boundaries run along successive lines of coordinates approximately as follows:

Northing	Easting
35984.016	19283.250
35983.923	19283.416
35975.331	19298.700
35964.246	19318.373
35953.274	19337.916
35953.160	19338.120
35952.976	19338.016
35934.008	19327.300
35910.228	19314.012
35906.266	19311.784
35906.141	19311.713
35906.200	19311.608
35909.758	19305.314
35909.825	19305.200
35912.889	19299.680
35912.969	19299.542
35920.501	19286.144

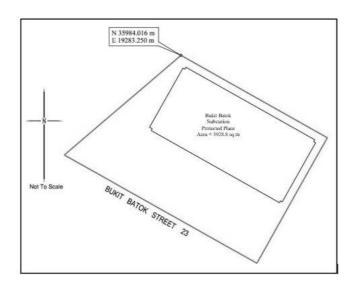
S 50/2024 22

THE SCHEDULE — continued

First column	Second column	
The Authority	Protected Place	
	35929.258	19270.578
	35929.316	19270.460
	35932.419	19264.922
	35932.465	19264.818
	35938.402	19254.319
	35946.645	19239.609
	35946.877	19239.789
	35959.708	19254.766
	35974.266	19271.844
	35983.869	19283.078

to the point of commencement.

The boundaries of "BUKIT BATOK SUBSTATION" are more particularly delineated in the Survey Plan set out below.



Made on 22 January 2024.

PANG KIN KEONG Permanent Secretary, Ministry of Home Affairs, Singapore.

[SPF/CPS/C/09/02/03; AG/LEGIS/SL/137B/2020/2 Vol. 15]