First published in the Government Gazette, Electronic Edition, on 8th August 2014 at 5.00 pm.

No. S 532

PROTECTED AREAS AND PROTECTED PLACES ACT (CHAPTER 256)

PROTECTED PLACES (NO. 6) ORDER 2014

ARRANGEMENT OF PARAGRAPHS

Paragraph

- 1. Citation and commencement
- 2. Premises declared to be protected places
 The Schedule

In exercise of the powers conferred by section 5(1) of the Protected Areas and Protected Places Act, the Minister for Home Affairs hereby makes the following Order:

Citation and commencement

1. This Order may be cited as the Protected Places (No. 6) Order 2014 and shall come into operation on 8 August 2014.

Premises declared to be protected places

2. The premises described in the second column of the Schedule are hereby declared to be protected places for the purposes of the Act, and no person shall be in those premises unless he is in possession of a pass-card or permit issued by the authority specified in the first column of the Schedule or has received the permission of an authorised officer on duty at the premises to enter the premises.

THE SCHEDULE

First column

The Authority

Managing Director, SP PowerGrid Ltd Second column

Protected Place

(1) Eunos Flyover 66kV Sub Station.

All that area comprised in Lot 6720M in MK23 along Jalan Eunos, occupied by "Eunos Flyover 66kV Sub Station" containing an area of about 3363.2 square metres and bounded approximately as follows:

Commencing at the corner of the aforesaid "Eunos Flyover 66kV Sub Station" which point is 34055.946 metres North and 35983.982 metres East of the Singapore Land Authority SVY 21 Datum, the boundaries run along successive lines of co-ordinates approximately as follows:

Northing	Easting
34055.946	35983.982
34064.776	36011.293
34071.181	36016.449
34098.236	36020.088
34100.366	36020.296
34106.673	36019.895
34113.313	36018.883
34119.838	36017.292
34126.199	36015.135
34132.346	36012.429
34138.232	36009.195
34143.813	36005.456
34144.213	36005.134
34144.191	35973.813
34126.241	35972.079
34108.293	35970.338
34088.763	35968.457
34086.984	35986.928

3 **S 532/2014**

THE SCHEDULE — continued

First column Second column

The Authority Protected Place

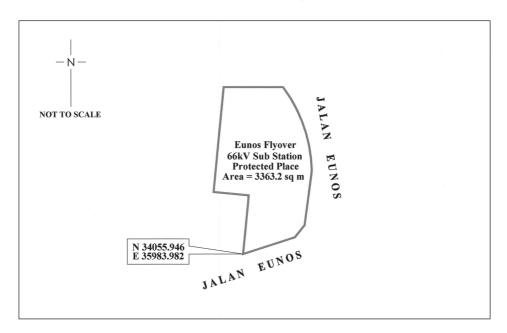
 Northing
 Easting

 34083.800
 35986.683

 34070.043
 35985.386

to the point of commencement.

The boundaries of "Eunos Flyover 66kV Sub Station" are more particularly delineated on the Survey Plan set out below.



First column

The Authority

Managing Director, SP PowerGrid Ltd $Second\ column$

Protected Place

(2) Tampines Logistics 66kV Sub Station.

All that area comprised in Lot 782W in MK30 along Tampines Road, occupied by "Tampines Logistics 66kV Sub Station" containing an area of about 2777.1 square metres and bounded approximately as follows:

Commencing at the corner of the aforesaid "Tampines Logistics 66kV Sub Station" which point is 38864.592 metres North and 36493.279 metres East of the Singapore Land Authority SVY 21 Datum, the boundaries run along successive lines of co-ordinates approximately as follows:

Northing	Easting
38864.592	36493.279
38848.194	36487.121
38837.242	36482.983
38829.404	36480.074
38827.049	36479.184
38823.577	36477.472
38820.501	36475.124
38817.934	36472.226
38815.973	36468.889
38814.692	36465.236
38814.139	36461.405
38814.334	36457.539
38815.270	36453.783
38817.444	36447.762
38819.210	36448.364
38822.334	36439.608
38820.571	36439.003
38820.643	36438.783

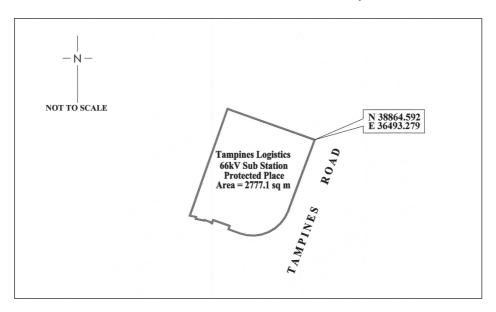
THE SCHEDULE — continued

5

First column	Second	column	
The Authority	Protect	Protected Place	
	Northing	Easting	
	38821.008	36438.900	
	38822.370	36435.125	
	38822.045	36435.019	
	38822.946	36430.419	
	38823.979	36430.643	
	38824.631	36427.349	
	38880.942	36447.280	

to the point of commencement.

The boundaries of "Tampines Logistics 66kV Sub Station" are more particularly delineated on the Survey Plan set out below.



First column

The Authority

Managing Director, SP PowerGrid Ltd Second column

Protected Place

(3) Toh Guan 66kV Sub Station.

All that area comprised in Lots 8644V, 8645P(PT) and 8278K(PT) in MK05 along Toh Guan Road, occupied by "Toh Guan 66kV Sub Station" containing an area of about 3624.3 square metres and bounded approximately as follows:

Commencing at the corner of the aforesaid "Toh Guan 66kV Sub Station" which point is 35851.153 metres North and 18555.042 metres East of the Singapore Land Authority SVY 21 Datum, the boundaries run along successive lines of co-ordinates approximately as follows:

Northing	Easting
35851.153	18555.042
35848.214	18554.871
35843.249	18554.527
35834.998	18554.009
35826.808	18552.920
35820.542	18552.056
35815.337	18551.351
35809.704	18550.665
35802.445	18549.796
35797.552	18549.217
35794.670	18548.953
35790.849	18548.683
35787.764	18548.426
35783.765	18548.125
35780.816	18547.873
35778.403	18547.710
35774.830	18547.480
35771.189	18547.308
35767.151	18547.132
35764.033	18547.010

7 **S 532/2014**

THE SCHEDULE — continued

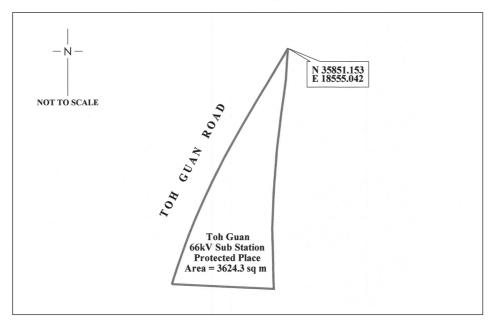
First column	Second column	
The Authority	Protecte	ed Place
	Northing	Easting
	35760.470	18546.861
	35756.845	18546.731
	35754.382	18546.746
	35750.002	18546.840
	35744.737	18546.987
	35738.692	18547.145
	35733.490	18547.257
	35727.662	18547.372
	35724.170	18547.542
	35724.860	18531.887
	35725.393	18520.327
	35726.000	18507.188
	35726.654	18493.724
	35728.874	18494.421
	35729.967	18494.758
	35736.056	18496.771
	35737.695	18497.354
	35742.328	18498.990
	35747.426	18500.827
	35752.989	18502.863
	35755.780	18503.972
	35759.815	18505.654
	35764.223	18507.560
	35768.409	18509.354
	35773.115	18511.477
	35777.504	18513.529
	35782.128	18515.697
	35784.156	18516.728
	35790.047	18519.693
	35794.002	18521.727
	35798.299	18524.106

THE SCHEDULE — continued

First column	Second of	column
The Authority	Protected Place	
	Northing	Easting
	35802.448	18526.400
	35806.606	18528.722
	35811.198	18531.358
	35815.065	18533.594
	35818.686	18535.698
	35822.882	18538.193
	35827.308	18540.829
	35832.723	18544.101
	35837.120	18546.745
	35841.085	18549.135
	35845.571	18551.827

to the point of commencement.

The boundaries of "Toh Guan 66kV Sub Station" are more particularly delineated on the Survey Plan set out below.



First column

The Authority

Managing Director, SP PowerGrid Ltd Second column

Protected Place

(4) Woodlands Height 66kV Sub Station.

All that area comprised in Lot 6076T in MK13 along Woodlands Height, occupied by "Woodlands Height 66kV Sub Station" containing an area of about 2869.1 square metres and bounded approximately as follows:

Commencing at the corner of the aforesaid "Woodlands Height 66kV Sub Station" which point is 45767.464 metres North and 24324.795 metres East of the Singapore Land Authority SVY 21 Datum, the boundaries run along successive lines of co-ordinates approximately as follows:

Northing	Easting
45767.464	24324.795
45753.390	24294.383
45738.803	24289.135
45735.530	24287.442
45732.887	24285.056
45735.114	24283.978
45734.332	24282.021
45792.032	24255.281
45813.632	24303.561

to the point of commencement.

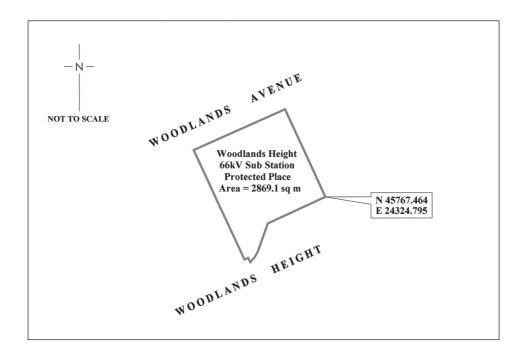
First column

Second column

The Authority

Protected Place

The boundaries of "Woodlands Height 66kV Sub Station" are more particularly delineated on the Survey Plan set out below.



First column
The Authority
Managing Director,
SP Power Grid Ltd

Second column
Protected Place

(5) Bukit Batok Crescent 66kV Sub Station.

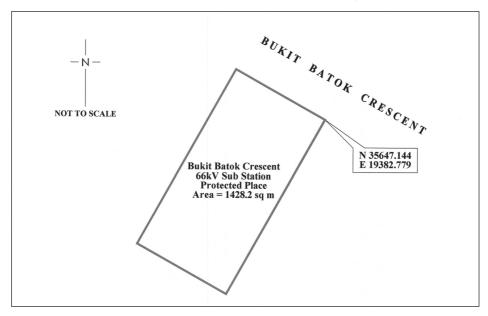
All that area comprised in Lot 7741L in MK05 along Bukit Batok Crescent, occupied by "Bukit Batok Crescent 66kV Sub Station" containing an area of about 1428.2 square metres and bounded approximately as follows:

Commencing at the corner of the aforesaid "Bukit Batok Crescent 66kV Sub Station" which point is 35647.144 metres North and 19382.779 metres East of the Singapore Land Authority SVY 21 Datum, the boundaries run along successive lines of co-ordinates approximately as follows:

Northing	Easting
35647.144	19382.779
35601.039	19356.853
35614.281	19333.322
35660.377	19359.246

to the point of commencement.

The boundaries of "Bukit Batok Crescent 66kV Sub Station" are more particularly delineated on the Survey Plan set out below.



First column

The Authority

Managing Director, SP PowerGrid Ltd Second column

Protected Place

(6) Tembusu Crescent 66kV Sub Station.

All that area comprised in Lot 1114N in MK34 along Tembusu Crescent, occupied by "Tembusu Crescent 66kV Sub Station" containing an area of about 3081.2 square metres and bounded approximately as follows:

Commencing at the corner of the aforesaid "Tembusu Crescent 66kV Sub Station" which point is 28811.185 metres North and 10603.320 metres East of the Singapore Land Authority SVY 21 Datum, the boundaries run along successive lines of co-ordinates approximately as follows:

Northing	Easting
28811.185	10603.320
28758.848	10641.015
28744.496	10621.087
28731.899	10603.641
28739.412	10598.204
28762.196	10578.147
28768.738	10573.391
28769.336	10574.239
28772.953	10571.644
28772.431	10570.911
28772.667	10570.752
28773.270	10571.600
28778.129	10568.086
28777.419	10567.145
28782.484	10563.472

to the point of commencement.

13 **S 532/2014**

THE SCHEDULE — continued

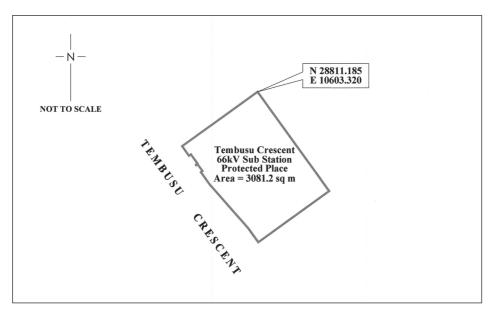
First column

Second column

The Authority

Protected Place

The boundaries of "Tembusu Crescent 66kV Sub Station" are more particularly delineated on the Survey Plan set out below.



Made on 5 August 2014.

TAN TEE HOW
Permanent Secretary,
Ministry of Home Affairs,
Singapore.

[MHA (PS) 12/2/02 TF 5; CP/C/198/39 V29; AG/LLRD/SL/256/2010/1 Vol. 8]