First published in the Government Gazette, Electronic Edition, on 20 December 2017 at 5 pm.

No. S 738

PROTECTED AREAS AND PROTECTED PLACES ACT (CHAPTER 256)

PROTECTED AREAS (NO. 2) ORDER 2017

ARRANGEMENT OF PARAGRAPHS

Paragraph

- 1. Citation and commencement
- 2. Areas declared to be protected areas
- 3. Revocation
 The Schedule

In exercise of the powers conferred by section 4(1) of the Protected Areas and Protected Places Act, the Minister for Home Affairs makes the following Order:

Citation and commencement

1. This Order is the Protected Areas (No. 2) Order 2017 and comes into operation on 21 December 2017.

Areas declared to be protected areas

- **2.**—(1) The areas described in the second column of the Schedule are declared to be protected areas for the purposes of the Act.
- (2) Every person who is in any of those areas must comply with such directions for regulating the person's movement and conduct as may be given by an authorised officer acting by or on behalf of the authority specified in the first column of the Schedule.

Revocation

3. The Protected Areas (No. 3) Order 2016 (G.N. No. S 697/2016) is revoked.

THE SCHEDULE

First column

The Authority Protected Area

Chief Executive Officer, Changi Airport Group (Singapore) Pte. Ltd.

(1) Changi Airport Passenger Terminal Building 4 (1st Storey)

Second column

All that area comprised in part of Land Lot 4969P in Mukim No. 31 (Changi), occupied by "Changi Airport Passenger Terminal Building 4 (1st Storey)" containing an area of about 126635.717 square metres and bounded approximately as follows:

Commencing at Point H which is 35972.791 metres North and 44570.832 metres East of the Singapore Land Authority SVY 21 Datum, the boundaries run along successive lines of coordinates approximately as follows:

Northing	Easting
35972.791	44570.832
35862.274	44831.010
35833.961	44818.984
35869.893	44734.383
35865.934	44732.702
35865.900	44732.782
35858.721	44729.733
35858.755	44729.653
35858.322	44729.469
35858.324	44729.463
35856.025	44726.898
35853.686	44725.881
35846.930	44723.011
35783.784	44713.804

THE SCHEDULE — continued

First column	Second coll	umn
The Authority	Protected A	Area
	Northing	Easting
	35781.895	44713.528
	35778.304	44712.005
	35771.410	44709.570
	35767.536	44707.924
	35758.357	44729.536
	35754.330	44727.826
	35752.272	44732.736
	35742.437	44728.559
	35743.318	44726.484
	35740.257	44725.183
	35739.404	44727.191
	35739.994	44727.442
	35737.116	44734.220
	35733.335	44732.614
	35735.325	44727.927
	35729.018	44725.249
	35729.046	44725.182
	35728.913	44725.125
	35728.872	44725.221
	35727.031	44724.439
	35728.652	44720.623
	35721.638	44717.644
	35721.380	44718.253
	35720.175	44717.741
	35719.002	44720.504
	35716.291	44719.353

THE SCHEDULE — continued

First column	Second column	
The Authority	Protected Area	
	Northing	Easting
	35715.936	44720.188
	35714.104	44719.410
	35714.463	44718.564
	35705.231	44714.643
	35703.566	44718.562
	35701.299	44717.600
	35702.473	44714.836
	35695.599	44711.917
	35695.882	44711.251
	35687.607	44707.736
	35683.241	44718.016
	35682.977	44717.904
	35682.803	44718.313
	35677.166	44715.919
	35681.543	44705.614
	35681.435	44705.568
	35681.433	44705.573
	35663.662	44698.026
	35663.254	44698.987
	35631.182	44685.365
	35627.766	44693.370
	35627.650	44693.321
	35627.641	44693.336
	35626.617	44692.681
	35625.596	44692.028
	35624.578	44691.367

THE SCHEDULE — continued

First column	Second colu	ımn
The Authority	Protected A	rea
	Northing	Easting
	35623.613	44690.636
	35622.699	44689.452
	35622.181	44688.050
	35622.103	44686.557
	35622.474	44685.106
	35623.061	44683.726
	35624.192	44681.061
	35626.197	44681.912
	35626.589	44680.988
	35624.536	44680.116
	35619.677	44678.052
	35612.774	44675.121
	35604.490	44671.602
	35586.818	44664.097
	35584.507	44663.115
	35584.503	44663.113
	35584.391	44663.519
	35584.342	44663.706
	35584.296	44663.859
	35584.243	44664.011
	35584.184	44664.159
	35584.120	44664.306
	35584.049	44664.449
	35583.973	44664.590
	35583.900	44664.714
	35583.805	44664.862

THE SCHEDULE — continued

First column	Second column	
The Authority	Protected Area	
	Northing	Easting
	35583.712	44664.993
	35583.615	44665.119
	35583.512	44665.242
	35583.405	44665.361
	35583.293	44665.475
	35583.176	44665.585
	35583.056	44665.690
	35582.931	44665.790
	35582.802	44665.885
	35582.669	44665.974
	35582.533	44666.059
	35582.394	44666.137
	35582.252	44666.211
	35582.107	44666.278
	35581.959	44666.340
	35581.809	44666.395
	35581.657	44666.445
	35581.503	44666.488
	35581.348	44666.526
	35581.191	44666.557
	35581.033	44666.582
	35580.874	44666.600
	35580.714	44666.612
	35580.554	44666.618
	35580.394	44666.617
	35580.236	44666.610

THE SCHEDULE — continued

First column	Second column	
The Authority	Protected Area	
	Northing	Easting
	35580.075	44666.596
	35579.916	44666.576
	35579.758	44666.550
	35579.602	44666.517
	35579.447	44666.479
	35579.293	44666.434
	35578.924	44666.311
	35578.672	44666.226
	35577.763	44665.916
	35577.721	44665.902
	35577.568	44665.849
	35577.569	44665.845
	35575.660	44665.145
	35573.751	44664.445
	35573.656	44664.409
	35573.652	44664.418
	35573.589	44664.393
	35572.613	44664.005
	35572.413	44663.923
	35571.021	44663.362
	35569.637	44662.785
	35568.258	44662.192
	35566.887	44661.584
	35565.522	44660.961
	35564.165	44660.322
	35562.815	44659.668

THE SCHEDULE — continued

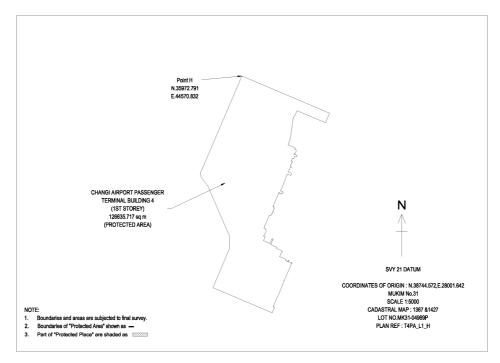
First column	Second column	
The Authority	Protected Area	
	Northing	Easting
	35561.473	44658.998
	35560.136	44658.312
	35558.940	44657.410
	35558.158	44656.134
	35557.901	44654.659
	35558.202	44653.194
	35558.546	44652.539
	35558.775	44652.152
	35558.771	44652.150
	35554.109	44650.170
	35537.542	44643.134
	35530.638	44640.202
	35526.499	44638.444
	35523.735	44637.270
	35522.541	44636.763
	35520.836	44636.038
	35519.775	44638.536
	35519.041	44639.844
	35518.034	44640.966
	35516.814	44641.834
	35515.447	44642.413
	35513.975	44642.683
	35512.479	44642.626
	35511.029	44642.249
	35499.208	44637.228
	35499.755	44635.941

THE SCHEDULE — continued

First column	Second co	lumn
The Authority	Protected	Area
	Northing	Easting
	35496.925	44634.739
	35496.065	44636.763
	35495.881	44636.685
	35494.626	44639.640
	35482.988	44634.697
	35474.939	44653.649
	35476.169	44654.172
	35475.905	44654.794
	35487.975	44659.920

to the point of commencement (Point H).

The boundaries of "Changi Airport Passenger Terminal Building 4 (1st Storey)" are more particularly delineated in the Survey Plan Ref. No. T4PA_L1_H set out below.



First column

The Authority

Chief Executive Officer, Changi Airport Group (Singapore) Pte. Ltd. Second column

Protected Area

(2) Changi Airport Passenger Terminal Building 4 (1st Storey Mezzanine)

All that area comprised in part of Land Lot 4969P in Mukim No. 31 (Changi), occupied by "Changi Airport Passenger Terminal Building 4 (1st Storey Mezzanine)" containing:

(a) An area of about 327.969 square metres and bounded approximately as follows:

Commencing at Point J1 which is 35754.426 metres North and 44727.609 metres East of the Singapore Land Authority SVY 21 Datum, the boundaries run along successive lines ofcoordinates approximately as follows:

Northing	Easting
35754.426	44727.609
35750.757	44736.248
35728.974	44726.997
35726.315	44733.257
35723.997	44732.273
35725.410	44728.944
35726.920	44729.585
35730.071	44722.165
35723.872	44719.532
35719.242	44730.435
35717.316	44729.617
35729.411	44701.141
35717.900	44696.250
35717.946	44696.142

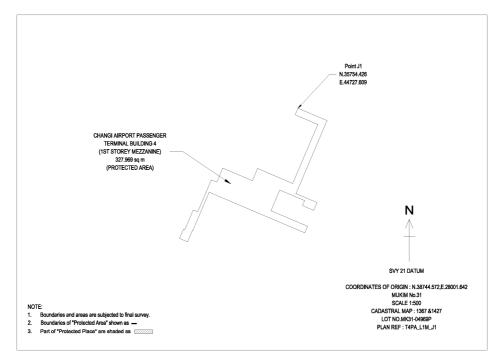
First column
The Authority

THE SCHEDULE — continued

Second column	
Protected Area	
Northing	Easting
35714.608	44694.724
35715.612	44692.348
35718.313	44693.495
35718.137	44693.909
35724.127	44696.453
35723.564	44697.780
35733.088	44701.825
35732.395	44703.455
35736.560	44705.224
35732.821	44714.028
35736.455	44715.579
35734.944	44719.118
35731.989	44726.042
35749.609	44733.526
35752.479	44726.769

to the point of commencement (Point J1).

The boundaries of "Changi Airport Passenger Terminal Building 4 (1st Storey Mezzanine)" referred to in sub-paragraph (a) are more particularly delineated in the Survey Plan Ref. No. T4PA L1M J1 set out below.



First column

The Authority

Second column

Protected Area

(b) An area of about 46.879 square metres and bounded approximately as follows:

Commencing at Point J2 which is 35471.000 metres North and 44641.561 metres East of the Singapore Land Authority SVY 21 Datum, the boundaries run along successive lines of coordinates approximately as follows:

Northing	Easting
35471.000	44641.561
35469.304	44645.554
35459.349	44641.326
35459.354	44641.329
35461.043	44637.337
35464.773	44638.921

to the point of commencement (Point J2).

(c) An area of about 489.421 square metres and bounded approximately as follows:

Commencing at Point J3 which is 35469.930 metres North and 44666.475 metres East of the Singapore Land Authority SVY 21 Datum, the boundaries run along successive lines of coordinates approximately as follows:

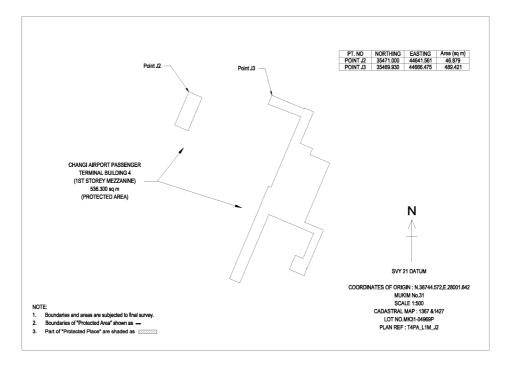
Northing	Easting
35469.930	44666.475
35466.218	44675.269

First column	Second column
The Authority	Protected Area

Protected Area	
Northing	Easting
35465.864	44676.101
35466.129	44676.213
35464.977	44678.926
35455.565	44674.927
35453.996	44678.620
35452.174	44677.846
35449.656	44683.775
35431.950	44676.256
35429.567	44681.867
35417.928	44676.923
35418.172	44676.802
35415.859	44676.161
35417.896	44671.659
35422.017	44673.503
35421.057	44675.762
35428.572	44678.954
35434.276	44665.522

to the point of commencement (Point J3).

The boundaries of "Changi Airport Passenger Terminal Building 4 (1st Storey Mezzanine)" referred to in sub-paragraphs (b) and (c) are more particularly delineated in the Survey Plan Ref. No. T4PA_L1M_J2 set out below.



First column

Second column

The Authority

Protected Area

Chief Executive Officer, Changi Airport Group (Singapore) Pte. Ltd. (3) Changi Airport Passenger Terminal Building 4 (2nd Storey)

All that area comprised in part of Land Lot 4969P in Mukim No. 31 (Changi), occupied by "Changi Airport Passenger Terminal Building 4 (2nd Storey)" containing an area of about 21668.053 square metres and bounded approximately as follows:

Commencing at Point K which is 35763.966 metres North and 44705.278 metres East of the Singapore Land Authority SVY 21 Datum, the boundaries run along successive lines of coordinates approximately as follows:

Northing	Easting
35763.966	44705.278
35736.077	44693.433
35736.243	44693.042
35735.737	44692.827
35735.803	44692.671
35721.375	44686.543
35722.020	44685.024
35709.825	44679.845
35709.180	44681.363
35679.956	44668.952
35680.601	44667.433
35668.406	44662.253
35667.761	44663.772
35638.537	44651.360
35639.182	44649.842

THE SCHEDULE — continued

First column	Second col	'umn	
The Authority	Protected A	otected Area	
	Northing	Easting	
	35626.987	44644.662	
	35626.342	44646.181	
	35597.118	44633.769	
	35597.763	44632.250	
	35585.567	44627.071	
	35584.922	44628.589	
	35555.699	44616.178	
	35556.344	44614.659	
	35544.148	44609.479	
	35543.503	44610.998	
	35514.280	44598.586	
	35514.925	44597.068	
	35502.729	44591.888	
	35502.084	44593.407	
	35486.741	44586.890	
	35486.693	44587.003	
	35486.135	44586.769	
	35486.158	44586.715	
	35473.592	44581.378	
	35473.493	44581.611	
	35471.766	44580.878	
	35464.887	44597.075	
	35464.732	44597.009	
	35462.908	44596.234	
	35460.700	44595.297	
	35456.285	44593.422	

THE SCHEDULE — continued

First column	Second column	
The Authority	Protected Area	
	Northing	Easting
	35454.337	44592.594
	35445.241	44588.731
	35443.287	44593.333
	35462.931	44601.676
	35445.897	44641.782
	35426.210	44633.420
	35425.088	44636.061
	35444.288	44644.216
	35444.756	44644.469
	35443.927	44646.421
	35445.768	44647.202
	35445.781	44647.172
	35452.047	44649.834
	35445.085	44666.226
	35444.994	44666.388
	35438.342	44663.563
	35438.412	44663.398
	35437.767	44663.124
	35437.733	44663.205
	35417.221	44654.493
	35415.920	44657.558
	35434.356	44665.388
	35428.651	44678.821
	35427.764	44678.444
	35426.923	44680.425
	35429.701	44681.605

THE SCHEDULE — continued

First column	Second col	umn
The Authority	Protected A	Area
	Northing	Easting
	35431.519	44677.324
	35441.621	44681.624
	35442.492	44679.573
	35448.021	44681.952
	35445.176	44688.719
	35447.505	44689.708
	35447.302	44690.187
	35453.511	44692.824
	35455.376	44688.434
	35454.799	44688.189
	35455.219	44687.200
	35450.502	44685.196
	35453.972	44677.028
	35452.697	44676.486
	35452.819	44676.198
	35452.691	44676.143
	35454.626	44671.585
	35454.376	44671.479
	35454.847	44670.370
	35455.628	44668.563
	35448.799	44665.663
	35452.553	44656.826
	35454.598	44657.694
	35455.682	44655.141
	35476.694	44664.064
	35477.915	44661.190

THE SCHEDULE — continued

First column	Second co	olumn
The Authority	Protected Area	
	Northing	Easting
	35482.087	44651.497
	35547.658	44679.346
	35543.774	44688.490
	35584.739	44705.889
	35584.548	44706.180
	35584.487	44706.276
	35584.480	44706.286
	35584.017	44707.061
	35583.819	44707.614
	35584.189	44709.030
	35584.195	44709.037
	35584.307	44709.160
	35585.325	44710.089
	35585.340	44710.101
	35586.511	44710.982
	35587.776	44711.755
	35587.789	44711.762
	35589.110	44712.400
	35590.500	44712.913
	35591.934	44713.289
	35593.396	44713.523
	35594.795	44713.613
	35594.952	44713.609
	35596.234	44712.901
	35596.503	44712.362
	35596.738	44711.494

THE SCHEDULE — continued

22

First column	Second column	
The Authority	Protected Area	
	Northing	Easting
	35596.748	44711.446
	35596.837	44711.027
	35624.122	44722.615
	35624.269	44722.271
	35640.446	44729.141
	35640.300	44729.486
	35667.581	44741.067
	35667.387	44741.363
	35667.325	44741.459
	35667.319	44741.469
	35666.864	44742.230
	35666.654	44742.813
	35667.027	44744.213
	35667.031	44744.218
	35668.171	44745.278
	35669.349	44746.165
	35670.614	44746.937
	35670.627	44746.945
	35671.948	44747.583
	35671.962	44747.589
	35673.339	44748.096
	35673.353	44748.101
	35674.772	44748.472
	35674.787	44748.475
	35676.234	44748.706
	35676.253	44748.708

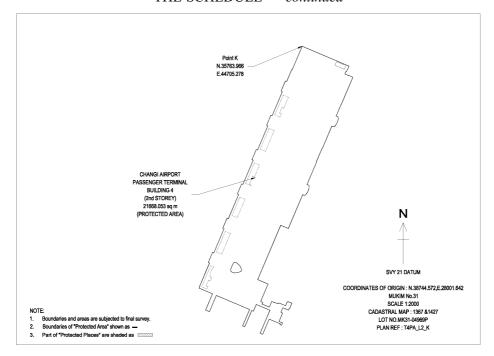
THE SCHEDULE — continued

23

First column	Second co	lumn
The Authority	Protected	Area
	Northing	Easting
	35677.798	44748.791
	35679.072	44748.084
	35679.341	44747.544
	35679.576	44746.677
	35679.579	44746.664
	35679.684	44746.208
	35693.927	44752.257
	35693.826	44752.496
	35726.547	44766.394
	35726.647	44766.159
	35726.686	44766.175
	35728.892	44761.004
	35728.734	44760.934
	35730.516	44756.737
	35733.330	44757.932
	35733.066	44758.553
	35736.584	44760.047
	35736.504	44760.236
	35739.995	44761.719
	35740.157	44761.337
	35744.910	44750.144

to the point of commencement (Point K).

The boundaries of "Changi Airport Passenger Terminal Building 4 (2nd Storey)" are more particularly delineated in the Survey Plan Ref. No. T4PA_L2_K set out below.



First column

The Authority

Chief Executive Officer, Changi Airport Group (Singapore) Pte. Ltd. Second column

Protected Area

(4) Changi Airport Passenger Terminal Building 4 (2nd Storey Mezzanine)

All that area comprised in part of Land Lot 4969P in Mukim No. 31 (Changi), occupied by "Changi Airport Passenger Terminal Building 4 (2nd Storey Mezzanine)" containing:

(a) An area of about 3186.994 square metres and bounded approximately as follows:

Commencing at Point L1 which is 35763.966 metres North and 44705.278 East the metres Singapore Land Authority SVY 21 Datum, the boundaries run along successive lines of coordinates approximately as follows:

Northing	Easting
35763.966	44705.278
35721.350	44687.179
35693.564	44752.602
35726.499	44766.591
35730.395	44757.419
35736.582	44760.046
35736.501	44760.235
35739.993	44761.723

to the point of commencement (Point L1).

First column

Second column

The Authority

Protected Area

(b) An area of about 5155.206 square metres and bounded approximately as follows:

Commencing at Point L2 which is 35494.270 metres North and 44641.206 metres East of the Singapore Land Authority SVY 21 Datum, the boundaries run along of coordinates successive lines approximately as follows:

Northing	Easting
35494.270	44641.206
35480.850	44643.089
35494.416	44604.601
35496.051	44602.785
35496.810	44601.761
35497.291	44601.032
35496.998	44598.683
35486.402	44594.183
35484.508	44595.604
35484.364	44596.210
35479.978	44594.347
35480.868	44592.251
35474.617	44589.596
35473.714	44591.723
35468.212	44589.386
35464.853	44597.294
35441.238	44587.265
35439.365	44591.675

	THE SCHEDULE —	сопппиеа	
First column		Second column	
The Authority		Protected Area	
		Northing	Easting
		35462.926	44601.682
		35445.895	44641.781
		35426.177	44633.406
		35425.056	44636.048
		35444.773	44644.422
		35443.927	44646.415
		35451.914	44649.807
		35445.022	44666.034
		35438.423	44663.232
		35417.317	44654.268
		35415.921	44657.553
		35433.919	44665.203
		35427.188	44681.050
		35430.047	44682.264
		35428.749	44685.318
		35428.743	44685.315
		35428.394	44686.139
		35428.343	44686.258
		35419.088	44708.049
		35418.879	44708.620
		35414.417	44718.589
		35412.991	44721.947
		35423.794	44726.535
		35423.781	44726.568
		35441.262	44733.992

35441.277

44733.955

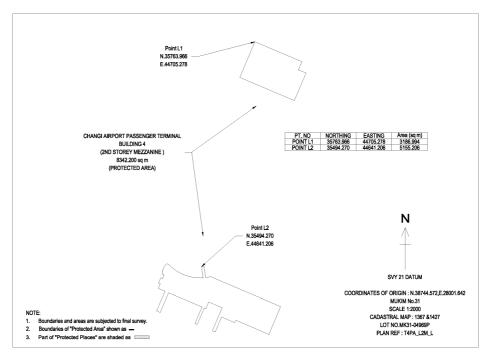
THE SCHEDULE — continued

First column	Second column
The Authority	Protected Area

Northing	Easting
35446.278	44736.079
35453.035	44720.170
35452.990	44720.151
35456.010	44713.040
35456.287	44713.158
35482.263	44651.996
35481.139	44646.018
35494.679	44644.117

to the point of commencement (Point L2).

The boundaries of "Changi Airport Passenger Terminal Building 4 (2nd Storey Mezzanine)" referred to in sub-paragraphs (a) and (b) are more particularly delineated in the Survey Plan Ref. No. T4PA_L2M_L set out below.



First column

The Authority

Chief Executive Officer, Changi Airport Group (Singapore) Pte. Ltd. Second column

Protected Area

(5) Changi Airport Passenger Terminal Building 4 (3rd Storey)

All that area comprised in part of Land Lot 4969P in Mukim No. 31 (Changi), occupied by "Changi Airport Passenger Terminal Building 4 (3rd Storey)" containing:

(a) An area of about 1810.666 square metres and bounded approximately as follows:

Commencing at Point M1 which is 35759.819 metres North and 44713.635 metres East of the Singapore Land Authority SVY 21 Datum, the boundaries run along successive lines ofcoordinates approximately as follows:

Northing	Easting
35759.819	44713.635
35736.189	44769.272
35708.225	44757.395
35724.175	44719.841
35724.784	44720.100
35728.473	44711.414
35729.027	44711.649
35729.028	44711.646
35732.432	44703.632
35736.257	44705.257
35736.517	44705.367

First column

Second column

The Authority

Protected Area

Northing Easting 35737.103 44703.987

to the point of commencement (Point M1).

(b) An area of about 687.777 square metres and bounded approximately as follows:

Commencing at Point M2 which is 35472.522 metres North and 44592.730 metres East of the Singapore Land Authority SVY 21 Datum, the boundaries run along successive lines ofcoordinates approximately as follows:

Northing	Easting
35472.522	44592.730
35467.726	44590.694
35444.736	44644.825
35458.268	44650.572
35458.273	44650.561
35460.134	44651.351
35462.063	44646.809
35462.731	44645.237
35464.124	44645.828
35464.563	44644.793
35466.940	44645.803
35467.462	44644.574
35469.390	44645.393
35471.079	44641.416
35465.787	44639.169

First column

The Authority

Protected Area

 Northing
 Easting

 35468.838
 44631.986

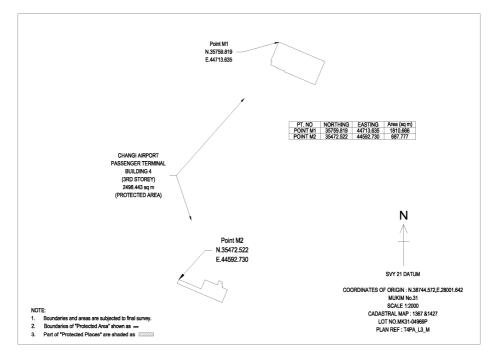
 35468.850
 44631.991

 35472.099
 44624.340

 35461.084
 44619.662

to the point of commencement (Point M2).

The boundaries of "Changi Airport Passenger Terminal Building 4 (3rd Storey)" referred to in sub-paragraphs (a) and (b) are more particularly delineated in the Survey Plan Ref. No. T4PA_L3_M set out below.



Made on 19 December 2017.

LAI CHUNG HAN
Second Permanent Secretary,
Ministry of Home Affairs,
Singapore.

[MHA (PS) 12/2/06; AG/LEGIS/SL/256/2015/2 Vol. 2]