First published in the Government Gazette, Electronic Edition, on 27 October 2022 at 5 pm.

No. S 839

PARKING PLACES ACT 1974

PARKING PLACES (PROVISION OF PARKING PLACES AND PARKING LOTS) (AMENDMENT NO. 2) RULES 2022

In exercise of the powers conferred by section 22 of the Parking Places Act 1974, the Land Transport Authority of Singapore, with the approval of the Minister for Transport, makes the following Rules:

Citation and commencement

1. These Rules are the Parking Places (Provision of Parking Places and Parking Lots) (Amendment No. 2) Rules 2022 and come into operation on 31 October 2022.

Amendment of Schedule

2. In Part 5 of the Schedule to the Parking Places (Provision of Parking Places and Parking Lots) Rules 2018 (G.N. No. S 286/2018) —

- (a) in item 4, replace paragraph (c) with
 - "(c) all that area the boundary of which starts at Upper East Coast Road at the Bedok Park Connector and continuing progressively —
 - (i) Generally south along Bedok Park Connector until Lot MK27-05671W;
 - (ii) Generally south along an imaginary straight line through Lot MK27-05671W until East Coast Parkway;
 - (iii) Generally west along East Coast Parkway until its junction with Marine Vista;
 - (iv) Generally north along Marine Vista until its junction with Marine Parade Road;

- (v) Generally east along Marine Parade Road until its junction with Bedok South Avenue 1 and the north-west corner of Lot MK27-06104W;
- (vi) Generally east along the northern perimeter of Lots MK27-06104W, MK27-05670M, MK27-06108A and MK27-08932P;
- (vii) Generally east across Bayshore Road until the north-west corner of Lot MK27-10343W;
- (viii) Generally east along the southern perimeter of MK27-10153P, Lots MK27-00251L, MK27-00249C, MK27-09726T, MK27-00248L. MK27-00252C. MK27-07128K. MK27-08939C, MK27-10632K. MK27-10441N, MK27-07102X, MK27-97926V, MK27-02909W, MK27-07003W, MK27-09095N, MK27-06260P, MK27-06249L. MK27-06250N. MK27-06251X, MK27-06252L, MK27-06253C. MK27-06254M. MK27-06255W, MK27-06256V, MK27-06257P, MK27-10639V. MK27-09113W, MK27-10746P and MK27-10037N;
 - (ix) Generally north along the eastern perimeter of Lot MK27-10037N until Upper East Coast Road; and

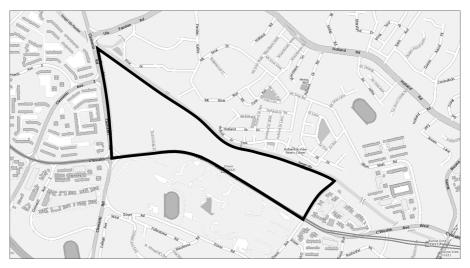
(x) Generally east along Upper East Coast Road until Bedok Park Connector,

and which is more particularly demarcated in the map below:

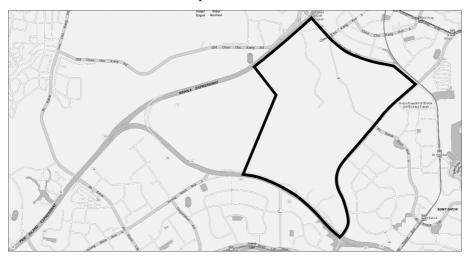


(b) in item 4, after paragraph (j), insert —

"(*k*) the area known as Ulu Pandan Estate which is bounded by Clementi Road, Commonwealth Avenue West, Ghim Moh Link and Ulu Pandan Canal, and which is more particularly demarcated in the map below:



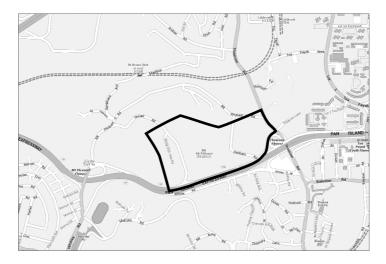
(l) the area known as Tengah Town which is bounded by Brickland Road, Bukit Batok Road, the Pan Island Expressway and the western border that is flush against the eastern perimeter of Jurong Innovation District, and which is more particularly demarcated in the map below:



- (m) all that area the boundary of which starts at the junction between Thomson Road and the Pan Island Expressway and continuing progressively —
 - (i) Generally north-west along Thomson Road until its junction with Mount Pleasant Road;
 - (ii) Generally west along Mount Pleasant Road until its junction with the eastern perimeter of the boundary of Kopi Sua Cemetery;
 - (iii) Generally south-east along the eastern perimeter of the Kopi Sua Cemetery until its junction with the Pan Island Expressway; and

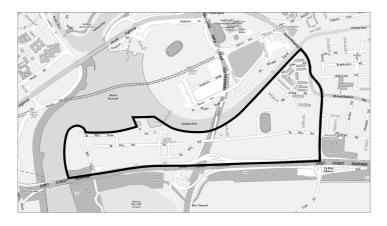
(iv) Generally north-east along the Pan Island Expressway until its junction with Thomson Road,

and which is more particularly demarcated in the map below:



- (*n*) all that area the boundary of which starts at the junction between East Coast Parkway and Fort Road and continuing progressively
 - (i) Generally north along Fort Road until its junction with Mountbatten Road;
 - (ii) Generally north-west along Mountbatten Road until the western side of Geylang Park Connector;
 - (iii) Generally west along the Geylang Park Connector to Tanjong Rhu Promenade;
 - (iv) Generally west along Tanjong Rhu Promenade and heading south until its junction with East Coast Parkway; and

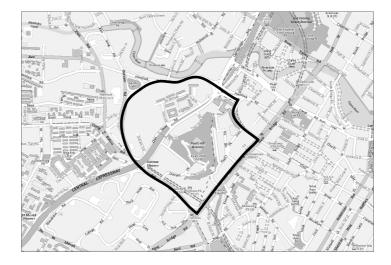
and which is more particularly demarcated in the map below:



- (*o*) all that area the boundary of which starts at the junction between Outram Road and Eu Tong Sen Street and continuing progressively
 - (i) Generally north-east along Eu Tong Sen Street until its junction with Upper Cross Street;
 - (ii) Generally north-west along Upper Cross Street until its junction with Havelock Road;
 - (iii) Generally west along the north-western perimeter of Lots TS22-00172K, TS22-00171A and TS22-00217C until Outram Road; and

(iv) Generally north along Outram Road until its junction with Eu Tong Sen Street,

and which is more particularly demarcated in the map below:

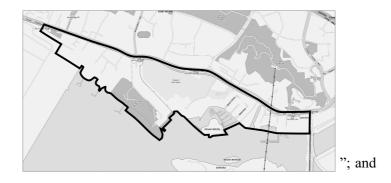


- (p) all that area the boundary of which starts at the junction between West Coast Highway and Pasir Panjang Road and Harbour Drive and continuing progressively —
 - (i) Generally south-east along Harbour Drive until the north-west corner of Lot MK03-05469L;
 - (ii) Generally south-west along the eastern perimeter of Lot MK03-05469L;
 - (iii) Generally south-east along the southern perimeter of Lot MK03-05469L;
 - (iv) Generally south-east along the southern perimeter of Lot MK03-05474M;
 - (v) Generally south down the western perimeter of Lot MK03-03171C and eastwards on the southern coastline of the Island of Singapore until it meets Sentosa Gateway which includes Lots MK01-03840L, MK01-03841C, MK01-03722M, MK01-03839M, MK01-03727A, MK01-03719M,

MK01-03720L,	MK01-0	3636P,
MK01-03853X,	MK01-03850A,	
MK01-03671T,	MK01-03851K,	
MK01-03852N,	MK01-03854L	and
MK01-03671T;		

- (vi) Generally north along Sentosa Gateway until its junction with West Coast Highway and Telok Blangah Road;
- (vii) Generally west along West Coast Highway and Telok Blangah Road until West Coast Highway and Pasir Panjang Road; and
- (viii) Generally west along West Coast Highway and Telok Blangah Road until its junction with Harbour Drive,

and which is more particularly demarcated in the map below:



(c) delete the **Notes** at the end.

[G.N. Nos. S 76/2019; S 550/2020; S 612/2020; S 633/2022] Made on 27 October 2022.

CHAN HENG LOON ALAN Chairperson, Land Transport Authority of Singapore.

[LTA/L18.033.002/AL/SL.22.02; AG/LEGIS/SL/214/2020/1 Vol. 1]

(To be presented to Parliament under section 22(3) of the Parking Places Act 1974).