First published in the Government Gazette, Electronic Edition, on 23 February 2023 at 5 pm.

No. S 97

INFRASTRUCTURE PROTECTION ACT 2017

INFRASTRUCTURE PROTECTION (PROTECTED PLACES) (NO. 4) ORDER 2023

ARRANGEMENT OF PARAGRAPHS

Paragraph

- 1. Citation and commencement
- 2. Premises declared to be protected places
- 3. Revocations
 The Schedule

In exercise of the powers conferred by sections 14(1) and 19(1) of the Infrastructure Protection Act 2017, the Minister for Home Affairs makes the following Order:

Citation and commencement

1. This Order is the Infrastructure Protection (Protected Places) (No. 4) Order 2023 and comes into operation on 24 February 2023.

Premises declared to be protected places

2. The premises described in the second column of the Schedule are declared to be protected places for the purposes of the Act, and the person specified in the first column of that Schedule is designated as the authority of the corresponding protected place.

Revocations

- **3.**—(1) In the Protected Places (No. 2) Order 2008 (G.N. No. S 124/2008), in the Schedule, delete item (2).
- (2) In the Protected Places (No. 8) Order 2012 (G.N. No. S 453/2012), in the Schedule, delete item (21).
- (3) In the Protected Places (No. 5) Order 2013 (G.N. No. S 306/2013), in the Schedule, delete items (7) and (10).
- (4) In the Protected Places (No. 6) Order 2013 (G.N. No. S 307/2013), in the Schedule, delete items (13), (14) and (15).
- (5) In the Protected Places (No. 7) Order 2013 (G.N. No. S 308/2013), in the Schedule, delete item (7).
- (6) In the Protected Places (No. 8) Order 2013 (G.N. No. S 309/2013), in the Schedule, delete item (5).
- (7) In the Protected Places (No. 10) Order 2013 (G.N. No. S 311/2013), in the Schedule, delete item (6).

THE SCHEDULE

Paragraph 2

First column

Second column

The Authority

Protected Place

1. Chief Executive Officer, SP PowerGrid Ltd

MARINE PARADE SUBSTATION

All that area comprised in part of Lot 03199N in Mukim No. 25 occupied by "MARINE PARADE SUBSTATION" containing an area of about 5183.7 square metres and bounded approximately as follows:

Commencing at a point 31446.221 metres North and 35705.288 metres East of the Singapore Land Authority SVY 21 Datum, the boundaries run along successive lines of coordinates approximately as follows:

Northing	Easting
31446.221	35705.288
31448.091	35707.898
31451.379	35712.642
31459.414	35724.162
31475.566	35747.347
31485.100	35761.269
31487.489	35764.742
31492.404	35772.160
31469.432	35779.563
31459.744	35782.669
31446.084	35787.110
31431.951	35791.496
31420.215	35795.160
31401.495	35747.093
31392.039	35722.383
31404.427	35718.369
31419.688	35713.586

4

First column

Second column

The Authority

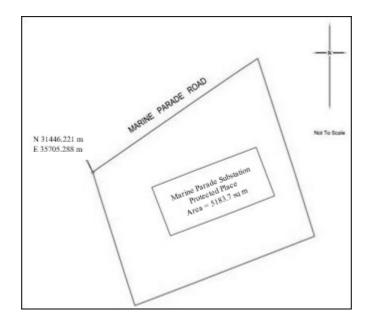
Protected Place

31437.302

35708.002

to the point of commencement.

The boundaries of "MARINE PARADE SUBSTATION" are more particularly delineated in the Survey Plan set out below.



First column

Second column

The Authority

Protected Place

2. Chief Executive Officer, SP PowerGrid Ltd

MARSILING SUBSTATION

All that area comprised in part of Lot 05367V in Mukim No. 13 occupied by "MARSILING SUBSTATION" containing an area of about 4096.9 square metres and bounded approximately as follows:

Commencing at a point 46199.490 metres North and 20393.315 metres East of the Singapore Land Authority SVY 21 Datum, the boundaries run along successive lines of coordinates approximately as follows:

Northing	Easting
46199.490	20393.315
46183.267	20409.944
46166.255	20427.259
46161.835	20422.922
46158.318	20419.306
46126.469	20387.887
46105.114	20366.831
46117.734	20354.236
46125.852	20346.062
46126.036	20345.880
46130.348	20341.382
46137.281	20334.656
46142.862	20336.477
46155.480	20349.116
46164.298	20357.797
46179.777	20373.403

S 97/2023 6

THE SCHEDULE — continued

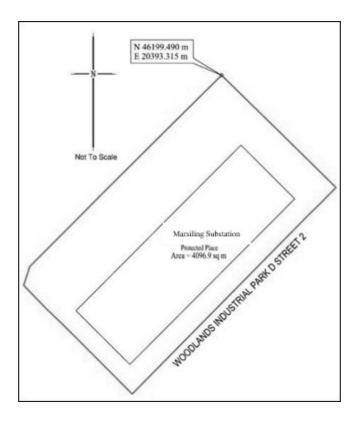
First column

Second column

The Authority

Protected Place

The boundaries of "MARSILING SUBSTATION" are more particularly delineated in the Survey Plan set out below.



First column

Second column

The Authority

Protected Place

3. Chief Executive Officer, SP PowerGrid Ltd

MERLIMAU SUBSTATION

All that area comprised in part of Lot 02356N in Mukim No. 34 occupied by "MERLIMAU SUBSTATION" containing an area of about 3326.9 square metres and bounded approximately as follows:

Commencing at a point 30069.999 metres North and 13814.700 metres East of the Singapore Land Authority SVY 21 Datum, the boundaries run along successive lines of coordinates approximately as follows:

Northing	Easting
30069.999	13814.700
30066.839	13826.359
30064.420	13835.424
30061.367	13846.522
30058.964	13855.307
30056.592	13864.784
30055.838	13868.126
30055.824	13868.185
30055.877	13868.196
30055.908	13868.211
30055.866	13868.393
30054.358	13873.785
30054.298	13873.969
30054.206	13873.935
30054.017	13874.395

THE SCHEDULE — continued

First column	Second column		
The Authority	Protected	Protected Place	
	30043.281	13871.510	
	30019.867	13865.251	
	30005.466	13861.360	
	30002.480	13860.475	
	30002.320	13860.424	
	30002.262	13860.407	
	30003.178	13856.647	
	30003.588	13853.263	
	30008.315	13835.961	
	30011.505	13824.360	
	30015.433	13809.851	
	30017.771	13801.331	
	30018.339	13801.215	
	30029.998	13804.233	
	30041.614	13807.255	
	30056.020	13811.030	

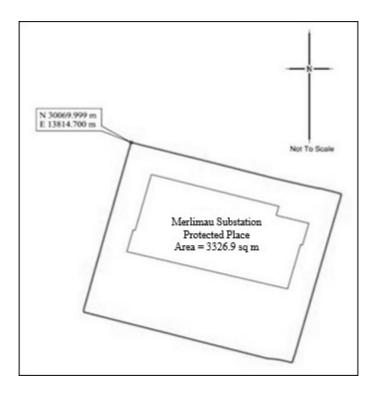
First column

Second column

The Authority

Protected Place

The boundaries of "MERLIMAU SUBSTATION" are more particularly delineated in the Survey Plan set out below.



First column

Second column

The Authority

Protected Place

4. Chief Executive Officer, SP PowerGrid Ltd

NORTHERN TUAS SUBSTATION

All that area comprised in part of Lot 02228N in Mukim No. 7 occupied by "NORTHERN TUAS SUBSTATION" containing an area of about 4319.8 square metres and bounded approximately as follows:

Commencing at a point 34256.911 metres North and 6558.600 metres East of the Singapore Land Authority SVY 21 Datum, the boundaries run along successive lines of coordinates approximately as follows:

Northing	Easting
34256.911	6558.600
34255.762	6559.836
34252.614	6563.216
34238.689	6577.989
34238.499	6577.810
34233.958	6582.645
34234.169	6582.845
34230.008	6587.223
34220.553	6597.043
34205.742	6582.967
34178.621	6557.501
34161.345	6541.003
34175.979	6525.494
34197.686	6502.547
34215.665	6519.526
34247.716	6549.885

11

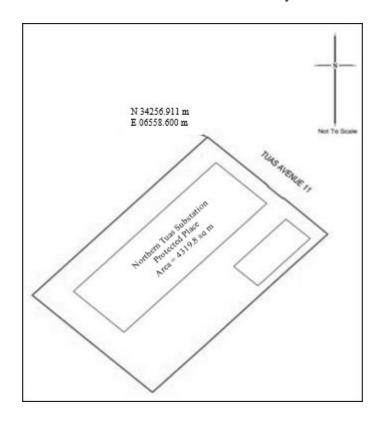
First column

Second column

The Authority

Protected Place

The boundaries of "NORTHERN TUAS SUBSTATION" are more particularly delineated in the Survey Plan set out below.



First column

Second column

The Authority

Protected Place

5. Chief Executive Officer, SP PowerGrid Ltd

OUTRAM SUBSTATION

All that area comprised in part of Lot 00498K in Town Subdivision 22 occupied by "OUTRAM SUBSTATION" containing an area of about 1552.7 square metres and bounded approximately as follows:

Commencing at a point 29723.784 metres North and 28503.253 metres East of the Singapore Land Authority SVY 21 Datum, the boundaries run along successive lines of coordinates approximately as follows:

Northing	Easting
29723.784	28503.253
29718.232	28512.616
29717.436	28512.132
29713.063	28509.274
29712.263	28508.716
29697.715	28527.029
29696.698	28528.532
29694.936	28528.920
29693.130	28528.743
29691.361	28528.380
29689.653	28527.778
29688.082	28526.886
29685.225	28524.691
29665.431	28508.993
29690.547	28476.956

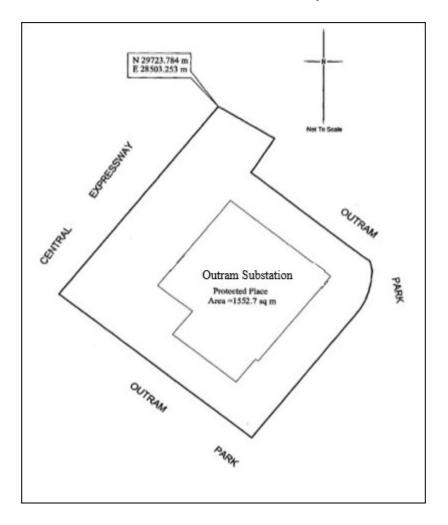
First column

Second column

The Authority

Protected Place

The boundaries of "OUTRAM SUBSTATION" are more particularly delineated in the Survey Plan set out below.



First column

Second column

The Authority

Protected Place

6. Chief Executive Officer, SP PowerGrid Ltd

PANDAN E BUILDING

All that area comprised in part of Lot 07992K in Mukim No. 5 occupied by "PANDAN E BUILDING" containing an area of about 934.8 square metres and bounded approximately as follows:

Commencing at a point 31340.643 metres North and 19088.321 metres East of the Singapore Land Authority SVY 21 Datum, the boundaries run along successive lines of coordinates approximately as follows:

Northing	Easting
31340.643	19088.321
31346.957	19102.648
31342.452	19114.321
31326.658	19120.992
31326.097	19121.229
31326.171	19121.402
31325.711	19121.598
31321.109	19123.513
31320.647	19123.706
31320.581	19123.550
31320.566	19123.556
31314.011	19126.326
31308.952	19114.219
31304.443	19103.588
31322.903	19092.816

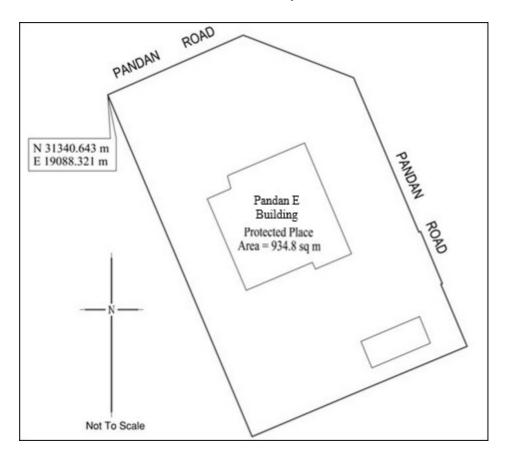
First column

Second column

The Authority

Protected Place

The boundaries of "PANDAN E BUILDING" are more particularly delineated in the Survey Plan set out below.



First column

Second column

The Authority

Protected Place

7. Chief Executive Officer, SP PowerGrid Ltd

PANDAN SUBSTATION

All that area comprised in part of Lot 02343M in Mukim No. 5 occupied by "PANDAN SUBSTATION" containing an area of about 2188.1 square metres and bounded approximately as follows:

Commencing at a point 34035.357 metres North and 17223.717 metres East of the Singapore Land Authority SVY 21 Datum, the boundaries run along successive lines of coordinates approximately as follows:

Northing	Easting
34035.357	17223.717
33998.159	17215.228
33986.286	17272.019
33986.404	17272.047
33994.120	17273.900
33994.279	17273.966
33999.385	17275.137
33999.634	17275.146
34017.337	17279.073
34017.427	17279.102
34022.594	17280.259
34022.657	17280.021

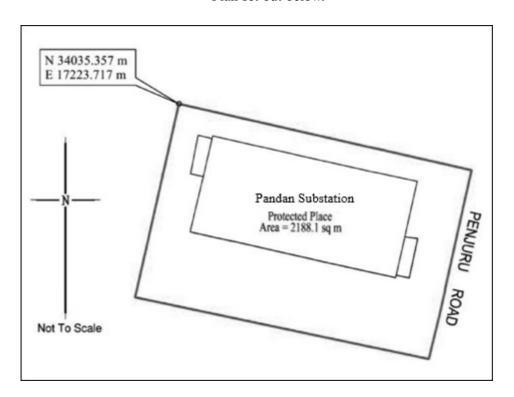
First column

Second column

The Authority

Protected Place

The boundaries of "PANDAN SUBSTATION" are more particularly delineated in the Survey Plan set out below.



First column

Second column

The Authority

Protected Place

8. Chief Executive Officer, SP PowerGrid Ltd

PASIR RIS SUBSTATION

All that area comprised in part of Lot 02781X in Mukim No. 31 occupied by "PASIR RIS SUBSTATION" containing an area of about 3044.2 square metres and bounded approximately as follows:

Commencing at a point 38723.115 metres North and 41242.114 metres East of the Singapore Land Authority SVY 21 Datum, the boundaries run along successive lines of coordinates approximately as follows:

Northing	Easting
38723.115	41242.114
38722.063	41246.781
38722.117	41246.795
38720.748	41252.965
38719.874	41256.763
38719.773	41256.763
38719.773	41256.907
38717.874	41264.603
38712.192	41288.478
38708.077	41305.623
38685.009	41299.587
38680.439	41304.848
38664.770	41310.246
38661.882	41309.990
38665.769	41293.519
38667.821	41294.035
38668.631	41290.462

19 **S 97/2023**

THE SCHEDULE — continued

First column Second column

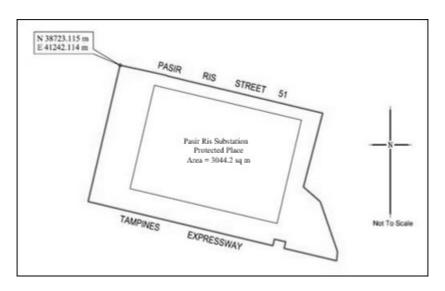
The Authority Protected Place

38666.613 41290.016

38680.443 41232.115

to the point of commencement.

The boundaries of "PASIR RIS SUBSTATION" are more particularly delineated in the Survey Plan set out below.



First column

Second column

The Authority

Protected Place

9. Chief Executive Officer, SP PowerGrid Ltd

PASIR RIS WAFER SUBSTATION

All that area comprised in part of Lot 02284L in Mukim No. 29 occupied by "PASIR RIS WAFER SUBSTATION" containing an area of about 4279.0 square metres and bounded approximately as follows:

Commencing at a point 40239.697 metres North and 39172.448 metres East of the Singapore Land Authority SVY 21 Datum, the boundaries run along successive lines of coordinates approximately as follows:

Northing	Easting
40239.697	39172.448
40238.412	39174.217
40237.661	39173.616
40230.687	39183.043
40231.444	39183.600
40224.671	39192.775
40223.639	39192.930
40192.494	39198.017
40191.203	39197.098
40190.321	39196.524
40160.583	39175.787
40159.760	39175.260
40134.516	39161.077
40151.830	39137.709
40166.484	39118.061

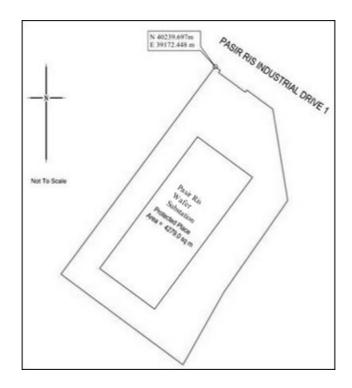
First column

Second column

The Authority

Protected Place

The boundaries of "PASIR RIS WAFER SUBSTATION" are more particularly delineated in the Survey Plan set out below.



First column

Second column

The Authority

Protected Place

10. Chief Executive Officer, SP PowerGrid Ltd

PAYA LEBAR SUBSTATION

All that area comprised in part of Lots 04993K, 04991T, 04992A and 06068V in Mukim No. 23 occupied by "PAYA LEBAR SUBSTATION" containing an area of about 22682.0 square metres and bounded approximately as follows:

Commencing at a point 35121.505 metres North and 35286.424 metres East of the Singapore Land Authority SVY 21 Datum, the boundaries run along successive lines of coordinates approximately as follows:

Northing	Easting
35121.505	35286.424
35119.182	35290.255
35099.266	35305.357
35083.346	35317.477
35059.466	35335.665
35039.609	35350.856
35025.034	35361.938
35017.855	35362.043
35008.776	35350.149
34984.892	35318.897
34977.770	35309.573
34967.554	35284.594
34945.687	35293.057
34934.195	35263.579
34924.488	35238.607
34915.890	35189.910
34924.244	35188.503

THE SCHEDULE — continued

First column	Second colu	ımn
The Authority	Authority Protected Place	
	34932.990	35186.945
	34962.440	35181.592
	35001.778	35174.424
	35023.090	35170.467
	35026.735	35170.268
	35042.457	35174.283
	35045.404	35176.513
	35048.789	35184.927
	35053.568	35196.441
	35056.688	35203.246
	35060.078	35209.940
	35066.129	35220.889
	35071.339	35229.408
	35080.272	35242.318
	35084.870	35248.410
	35090.103	35255.202
	35090.394	35254.932
	35097.030	35262.444
	35102.204	35267.862
	35108.159	35273.649
	35107.633	35275.048
	35111.513	35280.245
	35113.468	35278.731

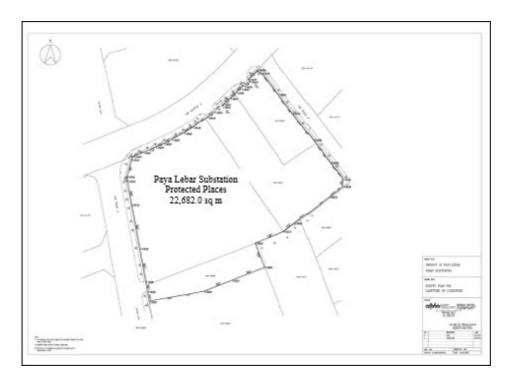
First column

Second column

The Authority

Protected Place

The boundaries of "PAYA LEBAR SUBSTATION" are more particularly delineated in the Survey Plan set out below.



Made on 13 February 2023.

PANG KIN KEONG

Permanent Secretary, Ministry of Home Affairs, Singapore.

[SPF/CPS/C/09/02/03; AG/LEGIS/SL/137B/2020/2 Vol. 13]