First published in the Government Gazette, Electronic Edition, on 15 January 2021 at 5 pm.

No. S 26

ACTIVE MOBILITY ACT 2017 (ACT 3 OF 2017)

ACTIVE MOBILITY (PUBLIC UTILITIES BOARD — EXEMPTION) ORDER 2021

ARRANGEMENT OF PARAGRAPHS

Paragraph

- 1. Citation and period in force
- 2. Definitions
- 3. Exemption for driving specified motor vehicle The Schedule

In exercise of the powers conferred by section 66 of the Active Mobility Act 2017, the Minister for Transport makes the following Order:

Citation and period in force

- **1.**—(1) This Order is the Active Mobility (Public Utilities Board Exemption) Order 2021.
 - (2) This Order is in force for 4 years starting 18 January 2021. [S 22/2023 wef 16/01/2023]

Definitions

- 2. In this Order
 - "emergency" means an actual or imminent event that causes, or threatens to cause
 - (a) any harm or danger to the life, health or safety of any individual;
 - (b) any destruction of, or damage to, any property; or

- (c) any harm or danger to the health or safety of the public;
- "hours of darkness" means the time starting 7 p.m. and ending 7 a.m. the following day, both times inclusive;

[S 22/2023 wef 16/01/2023]

"lorry crane" means a lorry incorporating an articulator arm mounted on the lorry which is used for loading, unloading and lifting of materials or goods;

[S 22/2023 wef 16/01/2023]

- "public event" means any event that is open to the public or a section of the public;
- "Public Utilities Board" means the Public Utilities Board continued under section 3 of the Public Utilities Act (Cap. 261);
- "specified footpath" means any footpath
 - (a) within the shaded areas in Maps 1, 3, 4 and 5 set out in Part 1 of the Schedule; or
 - (b) delineated by the black-coloured line in Map 2 set out in Part 1 of the Schedule;

[S 22/2023 wef 16/01/2023]

- "specified motor vehicle" means a motor vehicle other than any of the following:
 - (a) a motorised personal mobility device;
 - (b) a power-assisted bicycle;
 - (c) a motorised wheelchair;
 - (d) a mobility scooter;
 - (e) an automatic detection device that has wheels, a motor and is constructed to drive itself;
 - (f) a robotic machine designed to move and operate independently of human control when the computer that controls it is programmed;
 - (g) a motor vehicle that is constructed to drive itself;

(h) a boom lift;

[S 22/2023 wef 16/01/2023]

(i) a forklift;

[S 22/2023 wef 16/01/2023]

(j) a scissor lift;

[S 22/2023 wef 16/01/2023]

"specified purpose" means any of the following purposes:

- (a) to transport any individual or thing in connection with a public event;
- (b) to transport any individual or thing in connection with any maintenance works;
- (c) to transport any individual or thing in connection with the enforcement of the Public Utilities (Reservoirs, Catchment Areas and Waterway) Regulations 2006 (G.N. No. S 401/2006);
- (d) to carry out maintenance works;
- (e) to respond to an emergency;

"specified shared path" means any of the shared paths specified in Part 2 of the Schedule.

Exemption for driving specified motor vehicle

- **3.** Sections 16(1)(b) and 17(1) of the Act do not apply to an individual who drives a specified motor vehicle on a specified footpath or specified shared path for a specified purpose, under the following conditions:
 - (a) the individual is authorised by the Public Utilities Board to drive the specified motor vehicle for the specified purpose;
 - (b) the individual, when driving the specified motor vehicle
 - (i) does not exceed a speed of 10 km/h unless responding to an emergency; and
 - (ii) gives way to other users of the specified footpath or specified shared path;

(ba) during hours of darkness, the individual keeps the specified motor vehicle lit in a manner that is visible to other users of the specified footpath or specified shared path;

[S 22/2023 wef 16/01/2023]

- (c) the individual possesses a valid driving licence granted under the Road Traffic (Motor Vehicles, Driving Licences) Rules (Cap. 276, R 27) authorising the individual to drive the class of the specified motor vehicle;
- (ca) where the specified motor vehicle is a lorry crane, the individual has attended and passed the Singapore Workforce Skills Qualifications (WSQ) Operate Lorry Crane Course;

[S 22/2023 wef 16/01/2023]

- (d) there is in force, at any time the specified motor vehicle is driven in connection with a specified purpose, a policy of insurance in relation to the specified motor vehicle insuring against any liability in respect of
 - (i) the death of or bodily injury sustained by any person (other than the driver or any passenger of the specified motor vehicle); and
 - (ii) any property damage suffered by any person (other than the driver or any passenger of the specified motor vehicle),

caused by or arising out of the use of the specified motor vehicle;

[S 22/2023 wef 16/01/2023]

(e) the risk under the policy of insurance mentioned in sub-paragraph (d) is assumed by an insurer who, at the time of the issuance of the policy, is lawfully carrying on an insurance business in Singapore.

THE SCHEDULE

Paragraph 2

PART 1 SPECIFIED FOOTPATHS

MAP 1

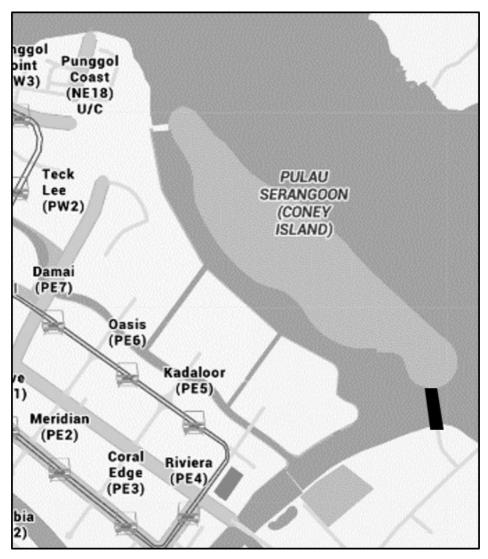


[S 22/2023 wef 16/01/2023]

MAP 2

S 26/2021 6

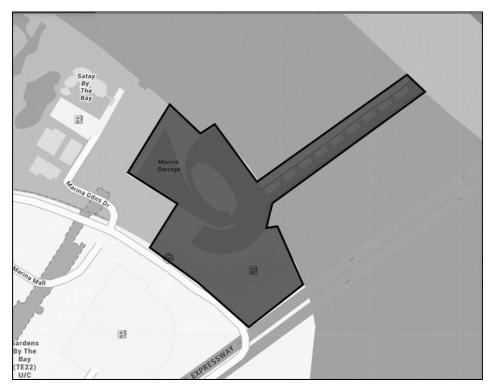
THE SCHEDULE — continued



MAP 3

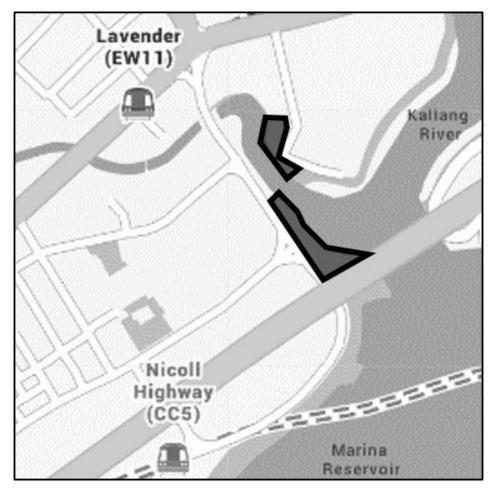
THE SCHEDULE — continued

7

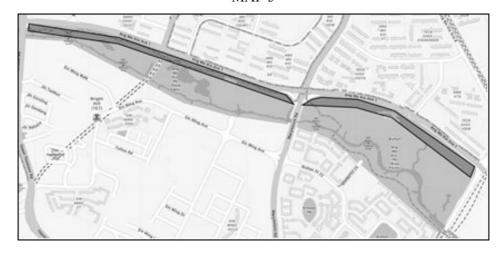


MAP 4

THE SCHEDULE — continued



MAP 5



Informal Consolidation – version in force from 16/1/2023

THE SCHEDULE — continued

[S 22/2023 wef 16/01/2023]

PART 2

SPECIFIED SHARED PATHS

1. Punggol Park Connector (approximately 6.10 kilometres in length) starting at Ang Mo Kio Avenue 5/Yio Chu Kang Road, running along Sungei Punggol and north-east coast and ending at Punggol Point Park (Old Punggol Road).

[S 22/2023 wef 16/01/2023]

- 2. Park Connector in Punggol Waterway (approximately 8.00 kilometres in length) flanking both banks.
- 3. Punggol Promenade (approximately 5.00 kilometres in length) starting from Punggol Point (Old Punggol Road), running along Sungei Serangoon and ending near Tebing Lane.
- 4. Park Connector in Lakeside Garden (approximately 2.80 kilometres in length) starting at Yuan Ching Road opposite Yuan Ching Secondary School, running along Lakeside Garden and ending at a dead end near the Ayer Rajah Expressway.
- 5. Park Connector in Bishan-Ang Mo Kio Park (approximately 3.50 kilometres in length) starting from Bishan Road, running along Ang Mo Kio Avenue 1 and ending at Upper Thomson Road.

[S 22/2023 wef 16/01/2023]

Made on 13 January 2021.

LOH NGAI SENG Permanent Secretary, Ministry of Transport, Singapore.

[MOT.LT.443.5.051.0.6; LTA/L18.056.002/CY/PUBEO.21.01.; AG/LEGIS/SL/2C/2020/1 Vol. 2]