FREE TRADE ZONES ACT (CHAPTER 114, SECTION 3(1))

FREE TRADE ZONES (DECLARED AREAS) NOTIFICATION

ARRANGEMENT OF PARAGRAPHS

Paragraph

1. Citation

2. Free trade zones The Schedules

[11th October 1991]

Citation

1. This Notification may be cited as the Free Trade Zones (Declared Areas) Notification.

Free trade zones

2. The areas set out in the First Schedule are hereby declared to be free trade zones.

FIRST SCHEDULE

(1) Tanjong Pagar Terminal and Keppel Terminal

All that area occupied by "TANJONG PAGAR TERMINAL AND KEPPEL TERMINAL — FREE TRADE ZONE" containing an area of approximately 1,774,832 square metres and bounded by Telok Blangah Road, Keppel Road, East Coast Parkway, East Lagoon and Keppel Harbour.

The boundary commences at the westernmost corner of "TANJONG PAGAR TERMINAL AND KEPPEL TERMINAL — FREE TRADE ZONE" at a point 27,288.561 metres North and 26,954.409 metres East of the Singapore Land Authority SVY 21 Datum and runs approximately as follows:

Northing	Easting
27,288.561	26,954.409
27,315.175	26,954.984
27,318.082	26,954.964

Northing	Easting
27,337.162	26,963.051
27,351.153	26,965.498
27,351.182	26,966.182
27,353.312	26,966.919
27,353.367	26,966.847
27,355.914	26,968.109
27,356.551	26,968.953
27,356.191	26,969.576
27,359.700	26,971.860
27,360.102	26,971.273
27,360.714	26,970.785
27,361.060	26,973.642
27,360.862	26,976.612
27,360.716	26,978.438
27,361.668	26,980.107
27,362.636	26,981.339
27,363.791	26,982.310
27,369.787	26,986.389
27,370.876	26,987.403
27,372.995	26,989.570
27,377.181	26,993.825
27,381.145	26,998.296
27,385.028	27,002.887
27,388.704	27,007.663
27,390.392	27,010.082
27,392.080	27,012.607
27,395.119	27,017.754
27,405.113	27,036.176

Informal Consolidation - version in force from 28/12/2020

Northing	Easting
27,419.653	27,062.463
27,434.264	27,088.560
27,463.576	27,141.407
27,469.259	27,138.140
27,560.185	27,301.680
27,600.507	27,283.438
27,629.183	27,316.940
27,613.965	27,329.420
27,639.169	27,359.872
27,654.806	27,346.576
27,661.056	27,353.573
27,662.665	27,353.236
27,665.939	27,350.309
27,667.169	27,351.686
27,675.586	27,339.379
27,678.822	27,334.349
27,685.652	27,323.978
27,693.994	27,314.921
27,697.606	27,311.572
27,706.728	27,313.336
27,720.638	27,319.210
27,725.603	27,322.394
27,732.500	27,328.193
27,740.425	27,336.280
27,754.637	27,351.036
27,774.702	27,371.864
27,788.815	27,386.922
27,798.287	27,394.565

Informal Consolidation – version in force from 28/12/2020

Northing	Easting
27,809.373	27,399.588
27,821.365	27,401.671
27,833.495	27,400.681
27,838.901	27,404.912
27,866.770	27,437.288
27,876.639	27,445.861
27,884.427	27,451.484
27,911.673	27,469.999
27,929.623	27,486.251
27,954.291	27,508.728
27,931.780	27,534.762
27,955.358	27,581.327
27,962.116	27,594.397
27,972.081	27,611.538
28,047.029	27,694.560
28,057.857	27,718.733
28,062.273	27,723.695
28,037.706	27,747.491
28,062.634	27,791.827
28,072.789	27,800.098
28,123.506	27,798.534
28,128.874	27,796.483
28,137.783	27,805.710
28,147.636	27,807.114
28,200.331	27,864.283
28,203.207	27,939.372
28,237.643	27,931.138
28,243.380	27,937.092

This i beniebeeld	commuted
Northing	Easting
28,237.421	27,944.783
28,224.528	27,952.073
28,216.033	27,961.828
28,217.055	27,981.487
28,217.382	27,988.546
28,219.238	28,041.733
28,293.862	28,039.157
28,296.737	28,123.789
28,292.988	28,123.971
28,293.382	28,134.752
28,293.826	28,147.079
28,293.173	28,147.103
28,293.181	28,148.450
28,293.888	28,148.515
28,294.433	28,162.779
28,295.205	28,180.232
28,295.388	28,183.873
28,295.663	28,188.835
28,296.103	28,195.700
28,296.384	28,199.704
28,297.097	28,209.756
28,297.371	28,216.992
28,297.719	28,225.824
28,296.491	28,228.070
28,297.177	28,237.342
28,295.977	28,238.054
28,294.545	28,238.756
28,292.492	28,239.203

Northing	Easting
28,290.449	28,239.461
28,280.507	28,239.855
28,279.301	28,242.334
28,277.559	28,244.773
28,275.173	28,246.566
28,272.261	28,247.480
28,251.124	28,248.225
28,251.192	28,253.853
28,241.668	28,254.206
28,206.440	28,255.380
28,213.594	28,446.423
28,214.010	28,447.397
28,214.038	28,448.623
28,213.688	28,449.334
28,213.870	28,454.811
28,214.442	28,454.787
28,214.493	28,456.136
28,213.919	28,456.155
28,220.074	28,625.930
28,220.274	28,625.923
28,220.316	28,627.268
28,220.099	28,627.276
28,220.351	28,633.383
28,222.773	28,695.635
28,236.930	28,695.411
28,260.479	28,694.641
28,266.305	28,688.483
28,290.861	28,687.516

Northing	Easting
28,292.144	28,716.138
28,281.504	28,716.614
28,281.578	28,719.446
28,276.450	28,719.571
28,276.695	28,728.098
28,278.482	28,760.958
28,279.741	28,770.186
28,283.471	28,781.374
28,291.727	28,796.185
28,293.378	28,798.955
28,294.678	28,801.702
28,304.683	28,830.095
28,143.519	28,902.777
28,143.519	28,907.018
28,143.793	28,911.505
28,144.630	28,915.387
28,146.665	28,918.799
28,149.861	28,922.202
28,153.709	28,924.848
28,158.030	28,926.615
28,188.743	28,912.941
28,203.801	28,947.700
28,176.248	28,960.033
28,179.347	28,966.446
28,182.609	28,973.196
28,189.526	28,988.965
28,190.334	28,990.765
28,187.192	28,992.133

Northing	Easting
28,162.044	29,003.283
28,158.511	29,007.277
28,156.829	29,009.839
28,155.694	29,012.622
28,155.289	29,015.499
28,155.275	29,021.272
28,157.888	29,028.168
28,160.179	29,030.537
28,182.444	29,052.492
28,206.369	29,075.512
28,309.629	29,175.792
28,310.138	29,176.432
28,314.891	29,185.470
28,319.268	29,193.790
28,322.874	29,204.336
28,323.369	29,221.990
28,323.790	29,236.872
28,324.192	29,251.881
28,324.923	29,279.653
28,325.327	29,296.683
28,323.684	29,308.619
28,321.863	29,321.685
28,320.386	29,332.813
28,318.867	29,344.285
28,317.647	29,353.526
28,316.331	29,362.723
28,312.790	29,398.566
28,312.187	29,404.489

Northing	Easting
28,309.771	29,415.319
28,307.354	29,426.153
28,304.939	29,436.987
28,298.788	29,436.506
28,299.193	29,432.366
28,282.821	29,418.139
28,228.771	29,478.082
28,234.171	29,483.259
28,253.850	29,501.045
28,277.983	29,474.291
28,297.214	29,452.972
28,298.156	29,446.858
28,299.942	29,444.978
28,303.939	29,444.453
28,301.832	29,456.225
28,299.941	29,467.512
28,298.479	29,476.076
28,296.616	29,487.504
28,295.294	29,495.946
28,293.933	29,504.895
28,292.127	29,516.752
28,290.768	29,525.688
28,289.633	29,534.551
28,288.583	29,546.403
28,288.035	29,555.331
28,287.783	29,564.309
28,287.909	29,576.266
28,288.240	29,585.294

Northing	Easting
28,288.778	29,594.177
28,289.957	29,606.242
28,291.121	29,615.187
28,292.530	29,624.104
28,294.830	29,635.814
28,296.857	29,644.655
28,299.093	29,653.331
28,302.434	29,664.741
28,305.202	29,673.364
28,308.153	29,681.860
28,311.909	29,691.227
28,316.751	29,702.180
28,320.679	29,710.418
28,324.761	29,718.301
28,330.347	29,728.768
28,334.631	29,736.812
28,339.071	29,744.630
28,344.998	29,755.060
28,349.449	29,762.919
28,353.847	29,770.663
28,359.742	29,781.089
28,364.208	29,788.978
28,368.630	29,796.768
28,374.561	29,807.247
28,379.015	29,815.090
28,383.481	29,822.974
28,389.232	29,833.618
28,393.251	29,841.690

Informal Consolidation - version in force from 28/12/2020

Northing	Easting
28,396.958	29,849.819
28,401.728	29,860.845
28,405.176	29,869.131
28,408.404	29,877.492
28,411.556	29,886.317
28,415.369	29,897.567
28,417.918	29,906.246
28,420.767	29,916.774
28,420.658	29,917.023
28,382.205	30,005.821
28,381.488	30,005.599
28,370.914	30,029.930
27,341.159	30,031.019
27,341.122	29,995.624
27,341.447	29,991.642
27,285.471	29,930.011
27,112.430	30,086.125
27,111.065	30,086.485
27,110.223	30,086.136
27,109.371	30,085.124
27,110.173	30,084.349
27,030.637	29,996.286
27,031.421	29,995.579
27,031.529	29,995.161
27,030.853	29,994.363
27,029.943	29,991.865
27,029.860	29,988.866
27,031.261	29,986.731

Informal Consolidation - version in force from 28/12/2020

Northing	Easting
27,033.963	29,984.310
27,033.990	29,983.887
27,288.386	29,754.485
27,532.704	29,533.896
27,701.845	29,381.276
27,705.730	29,377.742
27,569.127	29,226.270
27,569.506	29,225.869
27,563.658	29,219.389
27,277.850	29,446.321
27,220.347	29,491.732
27,218.182	29,492.958
27,215.737	29,493.562
27,213.356	29,493.486
27,210.806	29,492.610
27,210.631	29,492.835
27,122.366	29,410.332
27,122.578	29,410.121
27,121.056	29,407.724
27,120.565	29,405.151
27,121.014	29,402.551
27,122.474	29,400.290
27,176.869	29,341.473
27,792.537	28,681.009
27,793.534	28,673.972
27,794.609	28,664.939
27,795.666	28,652.547
27,796.732	28,639.004

Northing	Easting
27,797.102	28,625.791
27,796.841	28,612.939
27,769.631	27,860.065
27,764.032	27,854.695
27,720.028	27,776.643
27,657.202	27,665.809
27,652.809	27,657.386
27,652.547	27,657.533
27,512.874	27,411.859
27,404.963	27,220.955
27,293.460	27,024.529
27,292.603	27,022.266
27,288.662	27,007.212
27,288.344	27,004.825
27,288.511	26,975.614

to the point of commencement. The boundary of "TANJONG PAGAR TERMINAL AND KEPPEL TERMINAL — FREE TRADE ZONE" is delineated in Plan I set out in the Second Schedule.

[S 1067/2020 wef 28/12/2020]

(2) Jurong Port (including Pulau Damar Laut)

All that area occupied by "JURONG PORT (including PULAU DAMAR LAUT) — FREE TRADE ZONE" at 37 Jurong Port Road, Singapore 619110, containing an area of about 1,244,221 square metres and comprising —

- (a) that area comprised in Lots 4113T, 3857K, 3854P, 3856A, 3855T, 2852P, 3845X, 3543T(PT), 4175T, 4112P, 1263L, 3850C(PT), 4177K, 1821A, 761A, 483X(PT), 4227W(PT), 766C(PT), 2523P(PT), 768W, 477A, 2177C, 4235K, 2528X, 4176A, 3782P and 4234A in Mukim No. 6; and
- (b) the bridge crossing Selat Damar Laut in Mukim 6.

Free Trade Zones (Declared Areas) Notification

FIRST SCHEDULE — continued

The boundary commences at a point 32,094.37 metres North and 16,049.21 metres East of the Singapore Land Authority SVY 21 Datum, and the boundaries run along successive lines of coordinates approximately as follows:

Northing	Easting
32,094.37	16,049.21
31,969.93	16,091.82
31,952.43	16,097.88
31,551.18	16,235.20
31,399.66	16,287.19
31,395.77	16,276.08
31,396.76	16,275.16
31,396.65	16,275.04
31,383.51	16,286.64
31,383.62	16,286.77
31,383.91	16,286.56
31,384.20	16,286.96
31,377.35	16,287.73
31,381.61	16,284.00
31,382.22	16,284.63
31,381.95	16,284.87
31,382.12	16,285.07
31,395.28	16,273.52
31,395.17	16,273.40
31,394.31	16,274.14
31,383.75	16,268.97
31,426.59	16,181.51
31,437.40	16,160.92
31,592.45	15,844.58
31,678.97	15,668.20

۲. <i>(</i> 1.•	
Northing	Easting
31,796.65	15,528.44
31,796.76	15,528.10
31,908.32	15,396.27
31,970.60	15,322.33
32,041.35	15,238.36
32,160.83	15,096.64
32,303.10	14,927.84
32,306.37	14,652.61
32,306.90	14,577.46
32,315.31	14,577.46
32,315.60	14,552.75
32,312.43	14,552.71
32,312.58	14,544.72
32,320.47	14,544.84
32,320.40	14,552.82
32,317.32	14,552.78
32,317.05	14,577.46
32,335.04	14,577.46
32,355.24	14,544.69
32,347.49	14,524.68
32,353.92	14,520.72
32,355.31	14,516.92
32,221.03	14,515.43
32,204.56	14,515.25
32,189.83	14,515.13
32,178.13	14,515.01
32,162.63	14,516.79
32,151.32	14,520.87

Northing	Easting
32,141.23	14,526.21
32,126.15	14,534.82
32,117.46	14,539.71
32,110.84	14,543.88
32,092.49	14,554.73
32,087.00	14,560.95
32,082.34	14,571.35
32,085.42	14,576.45
32,084.98	14,576.70
32,083.97	14,575.01
32,083.04	14,575.59
32,083.23	14,575.95
32,079.20	14,578.36
32,072.59	14,593.07
32,081.52	14,607.71
32,081.12	14,607.95
32,080.04	14,606.22
32,079.07	14,606.81
32,079.25	14,607.24
32,075.78	14,609.34
32,074.78	14,689.37
32,064.97	14,715.25
32,055.44	14,736.73
32,049.36	14,748.42
32,096.33	14,788.10
31,967.92	14,940.49
31,803.19	15,135.79
31,655.18	15,311.37

Free Trade Zones (Declared Areas) Notification

Northing	Easting
31,504.06	15,490.66
31,467.70	15,460.10
31,463.32	15,467.44
31,455.12	15,477.37
31,448.59	15,480.19
31,443.64	15,481.41
31,436.86	15,480.61
31,430.36	15,477.65
31,399.17	15,454.77
31,368.52	15,433.74
31,348.46	15,433.51
31,348.15	15,460.25
31,346.55	15,605.53
31,333.31	15,605.48
31,333.14	15,621.89
31,334.69	15,621.85
31,334.63	15,623.86
31,333.16	15,623.88
31,332.99	15,640.29
31,335.48	15,640.36
31,335.37	15,647.84
31,332.86	15,647.85
31,332.64	15,672.68
31,333.44	15,672.74
31,333.47	15,676.12
31,332.55	15,676.16
31,332.22	15,678.59
31,332.14	15,680.32

Northing	Easting
31,332.34	15,682.71
31,334.91	15,682.71
31,335.07	15,690.03
31,327.63	15,690.26
31,327.45	15,682.87
31,329.78	15,682.79
31,329.66	15,679.41
31,330.06	15,676.69
31,330.33	15,647.86
31,327.89	15,647.72
31,327.97	15,640.28
31,330.43	15,640.26
31,330.81	15,605.46
31,317.61	15,605.20
31,319.41	15,439.65
31,321.30	15,267.24
31,323.03	15,106.63
31,325.17	14,911.23
31,327.25	14,715.73
31,328.46	14,607.85
31,329.87	14,486.05
31,485.95	14,486.79
31,678.32	14,488.86
31,680.08	14,489.06
31,680.16	14,491.35
31,682.70	14,491.31
31,685.43	14,490.27
31,693.03	14,490.53

Nouthing	Easting
<i>Northing</i> 31,694.51	14,491.10
31,694.54	14,496.14
	,
31,697.28	14,497.09
31,701.96	14,498.63
31,709.00	14,500.83
31,709.76	14,501.09
31,716.81	14,503.34
31,717.56	14,503.59
31,724.63	14,505.81
31,725.39	14,506.06
31,732.44	14,508.32
31,733.22	14,508.57
31,740.28	14,510.81
31,741.53	14,511.23
31,742.70	14,512.19
31,744.51	14,514.06
31,746.78	14,516.86
31,748.37	14,518.81
31,749.98	14,520.78
31,750.05	14,520.85
31,751.24	14,521.54
31,752.27	14,522.05
31,759.50	14,524.43
31,771.56	14,528.41
31,783.62	14,532.38
31,795.66	14,536.35
31,810.15	14,541.12
31,819.80	14,544.31

Northing	Easting
31,825.74	14,549.01
31,830.44	14,552.68
31,835.52	14,552.86
31,848.21	14,553.19
31,860.90	14,553.52
31,871.06	14,553.79
31,878.47	14,553.96
31,888.57	14,552.97
31,898.69	14,551.97
31,908.07	14,551.10
31,909.66	14,551.09
31,928.40	14,551.57
31,938.60	14,551.88
31,945.34	14,552.04
31,948.72	14,551.99
31,952.13	14,551.63
31,955.46	14,550.95
31,958.73	14,549.99
31,972.82	14,545.53
31,983.48	14,542.18
31,984.84	14,541.91
31,986.02	14,541.18
31,990.02	14,537.10
31,993.57	14,533.49
32,006.11	14,531.46
32,023.66	14,528.62
32,031.88	14,527.31
32,034.38	14,526.89

Informal Consolidation - version in force from 28/12/2020

Free Trade Zones (Declared Areas) Notification

Northing	Easting
32,049.42	14,522.38
32,066.46	14,517.23
32,081.05	14,512.83
32,100.52	14,506.96
32,117.56	14,501.84
32,124.86	14,499.69
32,134.60	14,496.93
32,144.36	14,494.11
32,146.79	14,493.40
32,148.85	14,492.97
32,151.81	14,492.59
32,154.26	14,492.27
32,157.70	14,491.98
32,166.62	14,490.93
32,169.36	14,490.42
32,169.60	14,490.40
32,201.98	14,484.09
32,220.53	14,483.43
32,220.56	14,493.06
32,221.31	14,492.98
32,355.56	14,494.52
32,367.30	14,491.73
32,373.16	14,490.22
32,373.73	14,489.48
32,374.16	14,485.82
32,374.32	14,484.42
32,375.11	14,475.19
32,377.25	14,474.27

Northing	Easting
32,377.48	14,470.68
32,378.53	14,467.09
32,381.04	14,464.99
32,383.20	14,464.56
32,383.42	14,472.23
32,383.25	14,472.67
32,382.97	14,473.20
32,380.69	14,474.77
32,379.65	14,476.11
32,378.78	14,477.39
32,377.41	14,480.04
32,376.70	14,482.95
32,376.12	14,485.88
32,376.06	14,497.56
32,381.33	14,498.32
32,389.64	14,502.76
32,393.18	14,505.76
32,395.86	14,509.05
32,397.53	14,512.00
32,478.60	14,512.54
32,478.52	14,514.21
32,522.22	14,514.49
32,532.34	14,695.88
32,543.72	14,732.50
32,729.00	14,734.57
32,727.44	14,910.09
32,725.64	15,040.94
32,725.77	15,040.96

Northing	Easting
32,725.54	15,060.09
32,713.27	15,057.62
32,688.70	15,052.81
32,598.44	15,034.84
32,563.89	15,027.82
32,529.44	15,020.90
32,502.54	15,015.53
32,493.84	15,013.78
32,494.23	15,011.40
32,479.34	15,011.26
32,464.75	15,014.51
32,441.80	15,009.88
32,438.20	15,009.13
32,404.34	15,002.50
32,396.31	15,042.78
32,410.74	15,046.55
32,409.17	15,054.11
32,404.04	15,053.10
32,388.57	15,071.20
32,399.78	15,080.79
32,411.16	15,090.25
32,424.54	15,101.50
32,434.22	15,109.60
32,449.47	15,116.10
32,467.29	15,123.00
32,483.17	15,129.27
32,492.74	15,131.67
32,499.74	15,134.50

Nouthing	Faction
Northing	<i>Easting</i> 15,137.55
32,506.31	
32,510.42	15,139.79
32,507.56	15,143.17
32,503.29	15,148.26
32,460.85	15,198.16
32,459.04	15,200.29
32,463.81	15,204.29
32,461.12	15,207.48
32,475.16	15,219.17
32,480.96	15,221.54
32,482.64	15,222.64
32,522.80	15,251.88
32,521.44	15,256.78
32,475.00	15,311.20
32,474.90	15,313.74
32,475.40	15,315.17
32,471.55	15,319.54
32,401.96	15,401.97
32,412.53	15,411.13
32,411.89	15,411.88
32,500.47	15,486.48
32,528.13	15,509.80
32,528.80	15,510.97
32,478.60	15,543.50
32,456.89	15,556.22
32,441.37	15,562.49
32,433.49	15,565.30
32,427.98	15,566.56

Northing	Easting
32,416.98	15,568.45
32,410.50	15,569.47
32,396.45	15,569.75
32,388.14	15,569.67
32,379.69	15,568.47
32,371.41	15,567.29
32,365.86	15,566.09
32,355.14	15,562.80
32,347.62	15,560.40
32,346.39	15,559.57
32,331.47	15,552.15
32,326.56	15,549.66
32,326.03	15,549.46
32,325.42	15,550.45
32,321.57	15,547.76
32,324.38	15,544.29
32,321.02	15,541.47
32,319.52	15,540.25
32,316.59	15,544.21
32,306.62	15,537.08
32,299.04	15,546.10
32,120.10	15,395.57
32,119.93	15,395.74
32,118.76	15,394.91
32,119.12	15,394.49
32,107.62	15,385.63
32,089.54	15,370.39
32,030.93	15,440.14

Northing	Easting
32,162.39	15,551.17
32,217.01	15,596.82
32,218.23	15,595.99
32,232.45	15,607.87
32,199.76	15,646.75
32,241.29	15,664.45
32,205.27	15,749.12
32,169.19	15,832.91
32,099.89	15,803.50
32,011.92	15,765.84
31,965.98	15,746.19
31,886.67	15,844.39
31,958.23	16,053.54
32,081.40	16,011.36
32,081.73	16,012.30
32,081.59	16,012.34
32,093.96	16,048.51
32,094.11	16,048.46
31,683.49	14,531.57
31,692.47	14,531.67
31,692.78	14,522.20
31,812.37	14,571.42
31,809.38	14,846.04
31,579.87	14,843.52
31,581.89	14,658.14
31,365.16	14,655.78
31,359.76	14,655.71
31,364.33	14,731.14

Northing	Easting
31,327.22	14,730.74
31,359.81	14,651.28
31,357.63	14,651.26
31,357.71	14,643.49
31,359.89	14,643.52
31,329.22	14,541.84
31,348.77	14,542.04
31,348.76	14,543.07
31,353.44	14,543.13
31,353.30	14,555.41
31,360.84	14,555.49
31,629.05	14,488.34
31,628.96	14,500.94
31,667.77	14,505.17
31,667.80	14,501.86
31,653.46	14,501.71
31,651.50	14,502.19
31,649.19	14,503.03
31,647.57	14,506.85
31,647.40	14,522.39
31,636.60	14,522.33
31,623.64	14,522.03
31,623.66	14,520.93
31,660.43	14,844.41
31,660.43	14,843.87
31,655.55	14,843.81
31,655.55	14,844.35

to the point of commencement. The boundary of "JURONG PORT (including PULAU DAMAR LAUT) — FREE TRADE ZONE" is delineated in Plan II set out in the Second Schedule.

(3) Sembawang Wharves

All that area occupied by "SEMBAWANG WHARVES — FREE TRADE ZONE" containing an area of approximately 312,500 square metres and bounded by Fiji Road, Jamaica Road, Sembawang Shipyard, H M Dockyard, Stores Road, Stores Basin, Sembawang Park and Deptford Road.

The boundary commences at the western-most corner of the aforesaid "SEMBAWANG WHARVES — FREE TRADE ZONE" which point's coordinates are North 49,342.274 metres and East 27,216.569 metres of the Singapore Land Authority SVY 21 Datum and runs approximately as follows:

Northing	Easting
49,342.274	27,216.569
49,383.623	27,239.331
49,386.861	27,240.369
49,406.042	27,251.743
49,408.954	27,256.526
49,439.994	27,314.658
49,470.282	27,370.933
49,478.734	27,386.622
49,485.217	27,398.838
49,490.240	27,408.064
49,489.903	27,407.978
49,486.849	27,412.203
49,495.094	27,426.829
49,506.771	27,447.666
49,522.803	27,476.531
49,558.642	27,542.619
49,584.126	27,589.381
49,563.317	27,625.639

Northing	Easting
49,545.591	27,656.885
49,524.579	27,693.334
49,512.606	27,714.162
49,506.148	27,720.383
49,498.448	27,723.726
49,490.251	27,723.287
49,367.320	27,654.402
49,327.834	27,633.993
49,324.491	27,634.413
49,324.480	27,634.615
49,321.503	27,639.675
49,319.456	27,642.940
49,318.621	27,644.951
49,306.532	27,666.063
49,309.041	27,667.707
49,362.714	27,698.153
49,352.393	27,716.567
49,345.243	27,729.151
49,337.805	27,742.036
49,336.487	27,741.436
49,335.211	27,742.644
49,332.835	27,746.785
49,335.447	27,748.622
49,328.286	27,761.364
49,323.858	27,769.138
49,299.424	27,811.861
49,298.193	27,814.483
49,298.921	27,816.904

N7	Enstine
Northing	Easting
49,294.152	27,826.134
49,418.344	27,896.971
49,436.914	27,907.607
49,432.845	27,915.070
49,428.228	27,923.827
49,409.221	27,957.193
49,402.618	27,953.432
49,397.173	27,962.990
49,403.777	27,966.751
49,394.125	27,983.695
49,331.379	27,947.978
49,310.869	27,936.303
49,270.023	27,913.052
49,144.539	27,840.798
49,135.868	27,855.999
49,120.928	27,847.477
49,060.531	27,953.363
49,204.882	28,035.533
49,490.843	28,198.423
49,523.064	28,216.814
49,523.813	28,217.620
49,524.347	28,218.694
49,534.917	28,277.248
49,532.348	28,277.649
49,531.656	28,282.298
49,531.189	28,292.387
49,530.623	28,302.471
49,528.379	28,312.319

Free Trade Zones (Declared Areas) Notification

FIRST SCHEDULE — continued

Northing	Easting
49,526.356	28,322.520
49,524.826	28,332.200
49,524.009	28,341.565
49,512.554	28,332.037
49,505.888	28,331.358
49,502.035	28,329.033
49,494.968	28,331.228
49,464.222	28,319.241
49,459.292	28,316.802
49,456.660	28,316.198
49,443.757	28,311.595
49,411.690	28,318.489
49,391.358	28,325.782
49,320.824	28,294.648
49,287.256	28,262.325
49,216.070	28,194.101
49,206.827	28,190.555
49,190.406	28,184.503
49,170.057	28,176.685
49,119.571	28,157.523
49,039.203	28,127.767
49,038.474	28,125.064
49,034.967	28,121.225
49,019.994	28,114.291
48,997.663	28,103.972
48,986.153	28,096.359
48,946.197	28,086.729
48,891.087	28,037.195

Informal Consolidation - version in force from 28/12/2020

Northing	Easting
48,890.310	28,015.309
48,890.263	28,012.609
48,918.562	27,977.621
48,958.734	27,896.637
48,959.885	27,894.195
48,960.848	27,891.672
48,968.830	27,868.403
49,031.306	27,761.988
49,089.903	27,718.284
49,093.244	27,712.477
49,065.978	27,696.904
49,078.106	27,676.425
49,094.024	27,685.852
49,101.529	27,688.623
49,107.770	27,687.208
49,125.633	27,656.414
49,127.151	27,654.182
49,130.745	27,650.018
49,132.107	27,647.687
49,132.977	27,645.131
49,133.531	27,642.488
49,144.421	27,623.487
49,151.382	27,611.341
49,146.732	27,605.203
49,114.757	27,587.394
49,116.313	27,585.187
49,154.850	27,517.487
49,180.186	27,473.456

Northing	Easting
49,191.550	27,463.665
49,195.567	27,459.344
49,200.601	27,451.763
49,203.512	27,443.565
49,207.536	27,431.836
49,214.886	27,419.105
49,236.372	27,382.089
49,258.798	27,374.738
49,299.275	27,306.430
49,318.316	27,273.429
49,332.545	27,235.404

to the point of commencement. The boundary of "SEMBAWANG WHARVES — FREE TRADE ZONE" is delineated in Plan III set out in the Second Schedule.

- (4) [Deleted by S 568/2009]
- (5) Changi Airport Cargo Terminal Complex

All that area comprised in part of Lot Nos. 1288Cpt, 3363Kpt, 4288Tpt, 4289Apt, 4290Ppt and 4294Npt and Lot Nos. 1246V and 1273L occupied by "CHANGI AIRPORT CARGO TERMINAL COMPLEX — FREE TRADE ZONE" containing an area of about 474,784 square metres and bounded approximately as follows:

The boundary commences at the eastern-most corner of "CHANGI AIRPORT CARGO TERMINAL COMPLEX — FREE TRADE ZONE" which point is 40,701.9 metres North and 46,632.8 metres East of the Survey Department origin of co-ordinates, the boundary runs along successive lines of fence of bearings and distances as follows:

Bearing	Distance in metres
196° 02'	8.6
197° 00'	7.2
196° 26'	29.7
196° 40'	28.4

Informal Consolidation – version in force from 28/12/2020

Bearing	Distance in metres
196° 20'	91.2
196° 28'	47.8
202° 56'	38.8
203° 00'	26.8

to a point where it meets a line, thence along that and other successive lines of bearings and distances as follows:

Bearing	Distance in metres
219° 22'	35.5
254° 02'	7.2
239° 14'	6.1
227° 28'	4.4
217° 35'	4.5
203° 08'	7.7
184° 37'	7.9
219° 22'	15

to a point where it meets a fence, thence along successive lines of fence of bearings and distances as follows:

Bearing	Distance in metres
289° 45'	8.9
283° 44'	14.8
281° 53'	20.6
282° 06'	22.9
357° 15'	14.1
356° 41'	20.2
292° 28'	16.1
263° 47'	15.1
249° 19'	12

Free Trade Zones (Declared Areas) Notification

FIRST SCHEDULE — continued

Bearing	Distance in metres
237° 43'	9.1
226° 17'	9.1
218° 14'	6
203° 05'	667.1
113° 11'	79.5
112° 59'	63.4

to a point where it meets a line, thence along the line on a bearing of 203° 01' for a distance of 118.1 metres to a point where it meets a fence, thence along successive lines of fence of bearings and distances as follows:

Bearing	Distance in metres
113° 04'	82.4
203° 03'	205.4

to a point where it meets a line, thence along that and other successive lines of bearings and distances as follows:

Bearing	Distance in metres
203° 03'	19.4
113° 01'	9.6
203° 01'	288.5
293° 02'	34
203° 02'	22
293° 02'	46.3
203° 02'	75.3
293° 01'	49.2
23° 08'	49.3

to a point where it meets a fence, thence along successive lines of fence of bearings and distances as follows:

Bearing	Distance in metres
23° 18'	26.5
292° 53'	35.1

to meet a line, thence along the line of a bearing 286° 56' and distance of 2 metres to the corner of a wall, thence along a line of bearing 293° 01' and distance of 90.7 metres which follows closely a series of walls and fence, thence along that and other successive lines of wall of bearings and distances as follows:

Bearing	Distance in metres
203° 01'	93.4
293° 04'	152.5
23° 04'	10.6
113° 04'	14
23° 04'	57.1
293° 04'	2
23° 04'	3.4
293° 04'	12.1
23° 04'	22.2
293° 01'	2.2

to a point where it meets a line, thence along that and other successive lines of bearings and distances as follows:

Bearing	Distance in metres
23° 02'	577.1
23° 02'	129.5
23° 02'	713.4
113° 02'	2.5

to a point where it meets a fence, thence along successive lines of fence of bearings and distances as follows:

Bearing	Distance in metres
111° 20'	3

Informal Consolidation - version in force from 28/12/2020

FIRST SCHEDULE — continued

Bearing	Distance in metres
113° 57'	11.2
112° 52'	77.7
203° 05'	20
112° 56'	62.7
23° 02'	146
86° 31'	5.6
23° 10'	21.4

to a point where it meets a line, thence along successive lines of fence of bearings and distances as follows:

Bearing	Distance in metres
19° 45'	2.5
354° 08'	2.5
113° 04'	11.4
23° 02'	121.8

to a point where it meets a fence, thence along successive lines of fence of bearings and distances as follows:

Bearing	Distance in metres
23° 02'	57
20° 25'	6.1
13° 07'	6
5° 10'	6
356° 55'	6
350° 40'	3.1
347° 01'	3
342° 49'	3
342° 10'	24
342° 18'	21

Distance in metres
2.9
2.9
2.9
2.9
2.9
2.9
12
21.6
27.2
36.9
38
29.1
30
29.6
29.9

to the point of commencement. The boundary of "CHANGI AIRPORT CARGO TERMINAL COMPLEX — FREE TRADE ZONE" is delineated in Plan V set out in the Second Schedule.

(6) Brani Terminal

All that area occupied by "BRANI TERMINAL — FREE TRADE ZONE" containing an area of approximately 861,550 square metres and bounded by Keppel Channel and Selat Sengkir.

The boundary commences at the northwestern-most corner of the aforesaid "BRANI TERMINAL — FREE TRADE ZONE" which point's co-ordinates are North 27,282.754 metres and East 26,954.037 metres of the Singapore Land Authority SVY 21 Datum and runs approximately as follows:

Northing	Easting
27,282.671	26,974.813
27,143.905	26,971.892

Northing	Easting
27,098.134	26,973.362
27,054.962	26,979.408
27,004.854	26,992.499
26,965.480	27,007.922
27,346.614	27,676.713
27,348.670	27,684.214
27,372.258	28,306.732
27,367.908	28,318.637
26,715.732	29,018.546
26,711.540	29,018.687
26,703.631	29,011.312
26,568.339	28,738.715
26,625.258	28,716.742
26,640.101	28,711.007
26,649.390	28,700.920
26,510.506	28,410.419
26,510.031	28,409.534
26,684.759	28,222.272
26,734.009	28,268.294
26,843.412	28,150.950
26,858.152	28,152.300
26,879.854	28,152.007
26,906.040	28,092.816
26,918.169	28,079.219
26,980.779	28,032.001
27,001.006	28,014.544
27,003.125	28,012.535
27,005.077	28,010.363

Northing	Easting
27,006.413	28,007.876
27,007.614	28,005.101
27,009.514	27,999.595
27,010.299	27,996.778
27,012.020	27,987.919
27,012.625	27,984.956
27,015.805	27,979.841
27,017.559	27,977.380
27,019.459	27,975.031
27,021.509	27,972.952
27,023.786	27,971.127
27,028.521	27,967.577
27,030.889	27,966.053
27,035.134	27,963.379
27,047.805	27,955.510
27,060.791	27,947.970
27,071.501	27,942.308
27,087.484	27,933.997
27,098.340	27,928.621
27,114.201	27,920.078
27,138.605	27,903.120
27,159.632	27,882.831
27,192.922	27,838.645
27,194.952	27,727.938
27,208.999	27,709.952
27,195.263	27,699.415
27,170.613	27,681.265
27,172.023	27,679.296

Northing	Easting
27,168.680	27,676.734
27,167.810	27,673.945
27,155.978	27,662.569
27,161.009	27,652.201
27,161.403	27,649.708
27,147.469	27,642.903
27,135.424	27,627.167
27,118.144	27,632.846
27,112.386	27,633.479
27,109.451	27,631.953
27,059.091	27,639.291
26,985.829	27,648.927
26,947.180	27,654.087
26,947.299	27,656.260
26,927.086	27,658.074
26,916.067	27,662.260
26,920.548	27,673.584
26,920.189	27,683.253
26,914.099	27,685.491
26,913.937	27,687.058
26,913.491	27,688.569
26,912.139	27,691.221
26,910.730	27,693.843
26,909.217	27,696.407
26,906.532	27,700.359
26,903.935	27,703.505
26,899.559	27,707.726
26,841.036	27,749.978

Northing	Easting
26,786.606	27,744.569
26,784.233	27,751.868
26,782.890	27,751.460
26,783.129	27,750.671
26,778.261	27,749.137
26,778.041	27,749.881
26,764.045	27,745.374
26,764.829	27,742.870
26,763.810	27,740.898
26,761.233	27,740.080
26,766.284	27,724.136
26,753.655	27,719.951
26,751.593	27,720.684
26,749.897	27,720.069
26,627.574	27,676.337
26,666.293	27,575.810
26,594.677	27,548.619
26,593.337	27,548.991
26,576.685	27,542.690
26,599.144	27,484.123
26,616.362	27,490.598
26,624.662	27,488.309
26,631.078	27,481.968
26,636.879	27,472.832
26,636.573	27,470.327
26,631.044	27,467.291
26,642.331	27,446.767
26,647.921	27,449.867

Informal Consolidation - version in force from 28/12/2020

Northing	Easting
26,648.975	27,448.635
26,653.155	27,440.078
26,660.638	27,421.505
26,670.114	27,393.015
26,685.407	27,356.027
26,691.076	27,336.822
26,696.656	27,317.590
26,701.472	27,298.462
26,704.458	27,278.560
26,707.946	27,258.842
26,712.614	27,239.369
26,714.657	27,229.759
26,740.345	27,188.240
26,760.431	27,158.096
26,782.017	27,129.633
26,808.932	27,097.493
26,836.945	27,068.912
26,858.297	27,049.555
26,883.156	27,030.838
26,923.059	27,005.782
26,955.682	26,989.603
26,998.826	26,971.958
27,049.137	26,959.172
27,097.206	26,952.664
27,144.382	26,951.034
27,282.754	26,954.037

to the point of commencement. The boundary of "BRANI TERMINAL — FREE TRADE ZONE" is delineated in Plan VI set out in the Second Schedule.

(7) Keppel Distripark

All that area occupied by "KEPPEL DISTRIPARK — FREE TRADE ZONE" containing an area of approximately 17.1 hectares and bounded by Keppel Road, Kampong Bahru Road and Ayer Rajah Expressway.

The boundary commences at the northern-most corner of the aforesaid "KEPPEL DISTRIPARK — FREE TRADE ZONE" which point's adopted co-ordinates are North 28,573.4 metres and East 27,517.9 metres. The point of commencement is 1,426.6 metres South and 2,482.1 metres West of the Survey Department's origin (30,000 metres North, 30,000 metres East) of co-ordinates and runs approximately as follows:

Bearings	Distance in metres
132° 20'	15.0
144° 19'	1.7
133° 37'	253.3
133° 55'	109.0
181° 31'	5.5
196° 08'	10.9
220° 06'	18.9
218° 40'	22.6
227° 17'	234.1
227° 29'	78.6
227° 01'	114.4
230° 14'	105.7
228° 59'	10.3
140° 14'	2.2
229° 51'	2.1
316° 55'	2.2
229° 58'	103.4
221° 10'	12.7
281° 34'	14.7
316° 12'	36.7

Raavinas	Distance in metres
<i>Bearings</i> 324° 38'	9.9
333° 42'	7.7
340° 56'	5.9
344° 43'	85.1
351° 23'	34.3
01° 59'	29.4
09° 36'	58.6
05° 42'	6.0
352° 41'	6.5
343° 21'	4.6
335° 45'	4.8
328° 55'	2.5
316° 45'	2.2
303° 40'	7.6
292° 07'	10.7
336° 16'	7.5
66° 10'	23.3
64° 56'	15.6
62° 22'	23.3
66° 41'	21.2
65° 12'	11.8
55° 15'	10.9
48° 38'	11.8
43° 23'	27.8
49° 01'	27.8
49° 06'	22.2
49° 11'	21.2
58° 14'	2.9

Bearings	Distance in metres
68° 51'	2.7
79° 27'	2.8
89° 58'	2.7
100° 37'	2.8
105° 57'	15.0
122° 01'	12.0
227° 15'	2.7
136° 57'	11.9
47° 15'	2.5
137° 15'	92.6
47° 15'	81.7
317° 15'	108.8
322° 28'	3.6
348° 42'	5.8
342° 55'	2.9
349° 28'	2.6
356° 49'	3.0
03° 38'	2.5
10° 33'	3.1
17° 45'	2.5
24° 42'	3.1
31° 25'	2.4
38° 58'	3.4
45° 51'	2.4
49° 05'	56.4
45° 43'	4.5
42° 13'	5.8
37° 45'	12.0

Bearings	Distance in metres
47° 08'	7.9
30° 41'	9.1
22° 51'	10.1
13° 48'	13.0
07° 25'	9.5
359° 49'	9.8
353° 56'	6.4
347° 13'	6.4
354° 00'	23.2
335° 08'	29.5
343° 24'	36.3
342° 39'	6.6
353° 46'	5.5
05° 44'	8.0
17° 26'	5.5
28° 32'	7.9
42° 15'	20.4

to the point of commencement and are delineated in Plan VII set out in the Second Schedule.

(8) Keppel Distripark Linkbridge

All that area across Keppel Road occupied by "KEPPEL DISTRIPARK LINKBRIDGE — FREE TRADE ZONE" containing an area of approximately 1,126.114 square metres and bounded by Keppel Distripark and Keppel Terminal.

The boundary commences at the northern-most point of the aforesaid "KEPPEL DISTRIPARK LINKBRIDGE — FREE TRADE ZONE" which point's coordinates are North 27,903.074 metres and East 27,364.688 metres of the Singapore Land Authority SVY 21 Datum and runs approximately as follows:

Northing	Easting
27,903.074	27,364.688

Northing	Easting
27,860.798	27,403.783
27,859.669	27,405.011
27,858.099	27,406.980
27,857.359	27,408.039
27,856.265	27,409.812
27,855.543	27,411.158
27,854.925	27,412.460
27,854.369	27,413.796
27,853.909	27,415.066
27,853.586	27,416.084
27,852.899	27,418.881
27,852.641	27,420.413
27,852.587	27,420.812
27,838.901	27,404.912
27,838.828	27,404.855
27,841.129	27,402.248
27,843.772	27,399.725
27,849.253	27,394.688
27,893.477	27,353.816

to the point of commencement. The boundary of "KEPPEL DISTRIPARK LINKBRIDGE — FREE TRADE ZONE" is delineated in Plan VIII set out in the Second Schedule.

(9) Pasir Panjang Terminal

All that area occupied by "PASIR PANJANG TERMINAL — FREE TRADE ZONE" containing an area of approximately 5,880,620 square metres and bounded approximately as follows:

The boundary commences at the north-west corner of the aforesaid "PASIR PANJANG TERMINAL — FREE TRADE ZONE" which point is 30,310.960 metres North and 19,958.452 metres East of the Singapore Land Authority SVY

FIRST SCHEDULE — *continued*

21 Datum, and the boundary runs along successive lines of coordinates approximately as follows:

Northing	Easting
30,310.960	19,958.452
30,379.671	19,999.428
30,381.413	20,006.311
30,342.539	20,071.497
30,339.635	20,091.384
30,351.646	20,107.502
30,546.550	20,223.557
30,551.091	20,240.407
29,906.306	21,320.624
29,869.758	21,365.527
29,821.876	21,398.075
29,817.741	21,400.081
29,785.465	21,421.246
29,759.801	21,450.075
29,733.778	21,493.712
29,729.466	21,492.073
29,727.543	21,495.291
29,689.185	21,472.434
29,682.480	21,476.318
29,662.431	21,480.608
29,654.066	21,482.524
29,653.109	21,482.220
29,650.346	21,481.723
29,650.450	21,482.235
29,631.330	21,486.135
29,630.348	21,485.807

FIRST SCHEDULE —	continued
29,624.709	21,487.028
29,622.976	21,483.066
29,617.831	21,487.275
29,613.691	21,492.476
29,611.201	21,498.090
29,610.071	21,504.127
29,610.517	21,509.957
29,612.301	21,515.525
29,615.343	21,520.407
29,617.460	21,522.826
29,622.191	21,526.419
29,652.877	21,544.645
29,675.925	21,558.468
29,676.280	21,558.676
29,665.669	21,576.687
29,665.949	21,576.976
29,664.318	21,579.712
29,670.700	21,588.051
29,671.148	21,598.540
29,534.343	21,827.941
29,531.511	21,826.251
29,530.164	21,820.918
29,533.076	21,820.182
29,530.381	21,809.517
29,539.109	21,807.310
29,537.738	21,801.880
29,540.650	21,801.144
29,537.930	21,790.382
29,539.969	21,789.866

Free Trade Zones (DeclaredCAP. 114, N 3]Areas) Notification[2014 Ed. p. 51]			
FIR	ST SCHEDULE — continued		
29,537.004	21,77	8.135	
29,563.642	21,73	2.080	
29,560.167	21,71	0.639	
29,556.630	21,69	6.631	
29,559.497	21,69	5.661	
29,563.525	21,69	1.779	
29,563.137	21,69	1.541	
29,566.543	21,68	5.904	
29,571.593	21,67	7.302	
29,577.882	21,66	6.673	
29,577.105	21,66	3.675	
29,576.812	21,66	3.745	
29,572.225	21,64	5.593	
29,578.306	21,64	4.062	
29,577.489	21,64	0.817	
29,536.871	21,65	0.882	
29,522.222	21,65	1.559	
29,513.636	21,65	4.323	
29,510.741	21,65	6.273	
29,507.470	21,65	8.212	
29,407.108	21,83	0.001	
29,411.735	21,83	2.843	
29,408.390	21,83	8.506	
29,403.955	21,83	5.785	
29,402.728	21,83	7.875	
29,405.950	21,85	0.841	
29,413.074	21,85	5.226	
29,412.472	21,85	6.315	
29,411.420	21,85	8.059	

FIRST SCHEDULE — continued		
29,408.958	21,862.754	
29,407.754	21,864.930	
29,405.016	21,863.329	
29,400.361	21,871.056	
29,387.562	21,863.290	
29,294.250	22,016.307	
29,218.414	22,147.586	
29,222.146	22,150.102	
29,204.892	22,179.398	
29,180.287	22,220.587	
29,178.722	22,223.078	
29,177.055	22,225.696	
29,175.468	22,228.168	
29,173.795	22,230.574	
29,172.072	22,233.062	
29,170.336	22,235.561	
29,168.648	22,237.965	
29,166.888	22,240.319	
29,165.081	22,242.708	
29,163.185	22,245.030	
29,161.286	22,247.351	
29,132.166	22,281.163	
29,126.257	22,287.869	
29,120.315	22,294.601	
29,114.358	22,301.397	
29,064.008	22,359.130	
29,057.995	22,366.075	
29,054.107	22,370.618	
29,046.369	22,379.625	

Cap. 114 , N 3]	Free Trade Zones (Declar Areas) Notification	[2014 Ed.	p. 53
FI	IRST SCHEDULE — contin	nued	
29,043.159)	22,384.063	
29,036.320)	22,395.736	
29,030.131		22,406.122	
28,939.515	;	22,558.028	
28,933.749)	22,568.649	
28,929.401		22,576.548	
28,923.804	ļ	22,587.169	
28,918.374	Ļ	22,597.900	
28,913.191		22,608.697	
28,908.040)	22,619.508	
28,899.581		22,638.627	
28,893.798		22,652.523	
28,888.199)	22,666.463	
28,882.886)	22,680.560	
28,877.845	5	22,694.568	
28,873.173	;	22,708.842	
28,868.655	5	22,723.177	
28,864.374	ļ	22,737.629	
28,860.345	5	22,752.093	
28,856.721		22,766.543	
28,852.682	2	22,784.098	
28,849.498	3	22,798.770	
28,846.622	2	22,813.445	
28,844.114	ļ	22,828.275	
28,841.786)	22,843.109	
28,839.783	5	22,858.030	
28,837.779)	22,872.837	
28,835.325	,	22,887.643	
28,832.377	7	22,902.403	

Free Trade Zones (Declared

Informal Consolidation - version in force from 28/12/2020

FIRST SCHEDULE —	- continued
28,829.050	22,916.973
28,825.202	22,931.528
28,820.932	22,945.843
28,816.384	22,960.068
28,811.654	22,974.398
28,806.970	22,988.657
28,802.259	23,002.914
28,797.439	23,017.644
28,788.668	23,033.375
28,783.094	23,043.412
28,776.966	23,057.060
28,770.512	23,070.578
28,763.359	23,083.775
28,761.866	23,086.303
28,760.329	23,088.832
28,759.016	23,090.958
28,757.129	23,093.310
28,755.057	23,095.443
28,752.631	23,097.254
28,750.051	23,098.697
28,747.252	23,099.776
28,744.326	23,100.537
28,741.349	23,101.013
28,735.355	23,101.851
28,731.841	23,102.223
28,657.904	23,058.140
28,582.584	23,184.414
28,582.041	23,184.115
28,582.275	23,183.725

Free Trade Zones (DeclaredCAP. 114, N 3]Areas) Notification[2014 Ed. p. 55]				p. 55
	RST SCHEDULE —			<u>p</u>
28,575.758		23,179.8	53	
28,574.770		23,181.5	10	
28,569.282		23,178.2	34	
28,545.556		23,217.9	91	
28,541.331		23,238.0	39	
28,522.919		23,268.9	11	
28,529.142		23,272.7	06	
28,533.321		23,265.6	76	
28,534.287		23,266.2	53	
28,534.933		23,265.1	69	
28,605.246		23,307.0	62	
28,590.722		23,331.4	09	
28,590.879		23,331.5	01	
28,544.792		23,408.8	34	
28,543.203		23,411.3	79	
28,541.453		23,413.8	15	
28,539.538		23,416.1	25	
28,537.478		23,418.3	06	
28,535.277		23,420.3	44	
28,532.921		23,422.2	01	
28,530.433		23,423.8	78	
28,527.828		23,425.3	65	
28,525.122		23,426.6	61	
28,522.327		23,427.7	51	
28,519.460		23,428.6	32	
28,516.535		23,429.3	00	
28,513.572		23,429.7	68	
28,510.582		23,430.0	16	
28,507.582		23,430.0	40	

FIRST SCHEDULE –	– continued
28,504.588	23,429.842
28,501.618	23,429.423
28,498.687	23,428.784
28,495.812	23,427.928
28,493.005	23,426.868
28,490.282	23,425.609
28,487.656	23,424.159
28,485.150	23,422.531
28,482.683	23,420.659
28,464.292	23,405.314
28,459.239	23,402.035
28,445.769	23,393.987
28,426.171	23,426.843
28,428.382	23,430.991
28,429.950	23,433.175
28,431.927	23,435.397
28,434.626	23,437.548
28,480.883	23,465.140
28,461.362	23,497.447
28,427.255	23,477.189
28,341.820	23,620.794
28,328.067	23,619.999
28,235.996	23,774.460
27,904.506	23,576.635
27,902.328	23,580.285
26,394.500	22,680.447
26,858.325	21,903.227
28,363.965	22,801.758
28,982.213	21,765.775

Cap. 114, N 3]	Free Trade Zones (Deci Areas) Notification		[2014 Ed.	p. 57
	FIRST SCHEDULE — con	ntinued		
29,011.2	264	21,717.8	54	
27,859.4	193	21,030.8	55	
29,219.5	594	18,748.7	91	
29,747.8	365	19,063.8	11	
29,809.2	217	19,453.7	40	

to the point of commencement. The boundary of "PASIR PANJANG TERMINAL — FREE TRADE ZONE" is delineated in Plan IX set out in the Second Schedule.

[S 417/2016 wef 13/09/2016]

20,856.100

21,208.277

(10) Airport Logistics Park of Singapore

28,973.974

29,565.507

All that area comprised in Lots 4359P, 4350A, 4200K, 4565M, 4112N, 4269V, 4285W, 4837A, 4360W, 4836T, 4348K, 4110A, 4111K, 4274T and 4793V and part of Lot 4795T in Mukim No. 31 (Changi) occupied by "AIRPORT LOGISTICS PARK OF SINGAPORE — FREE TRADE ZONE" containing an area of approximately 279,934 square metres and bounded approximately as follows:

The boundary commences at a point 39,618.821 metres North and 47,009.438 metres East of the Singapore Land Authority SVY 21 Datum, and the boundary runs along successive lines of coordinates approximately as follows:

Northing	Easting
39,618.821	47,009.438
39,630.450	46,982.441
39,634.425	46,976.753
39,667.671	46,899.575
39,679.222	46,875.541
39,697.089	46,833.814
39,699.892	46,826.689
39,659.770	46,802.861
39,597.978	46,776.916

Northing	Easting
39,596.165	46,776.337
39,557.253	46,770.025
39,547.140	46,829.407
39,537.283	46,887.284
39,372.684	46,886.865
39,372.684	46,698.167
39,382.052	46,688.847
39,550.101	46,689.276
39,552.306	46,602.631
39,622.438	46,601.920
39,727.283	46,600.248
39,836.055	46,598.533
39,912.374	46,597.249
39,949.172	46,596.663
39,995.433	46,595.914
40,005.139	46,595.757
40,032.456	46,530.991
40,098.627	46,532.368
40,159.117	46,533.627
40,158.701	46,553.635
40,306.451	46,556.711
40,317.183	46,556.312
40,329.723	46,554.414
40,341.953	46,550.202
40,349.596	46,546.432
40,377.291	46,563.015
40,379.618	46,559.653
40,379.849	46,559.324

Informal Consolidation - version in force from 28/12/2020

Northing	Easting
40,381.513	46,560.398
40,384.714	46,555.203
40,383.598	46,554.236
40,384.280	46,538.642
40,385.012	46,531.052
40,386.420	46,523.556
40,388.495	46,516.218
40,391.218	46,509.095
40,393.291	46,504.331
40,398.362	46,506.497
40,401.929	46,509.243
40,404.904	46,512.486
40,408.025	46,517.730
40,410.007	46,524.656
40,412.266	46,528.359
40,418.337	46,538.234
40,425.188	46,541.418
40,409.989	46,548.977
40,409.013	46,567.738
40,422.294	46,575.928
40,418.478	46,582.213
40,420.317	46,583.401
40,419.780	46,584.813
40,447.777	46,601.448
40,586.115	46,636.271
40,588.748	46,637.144
40,591.077	46,638.428
40,593.632	46,641.419

Northing	Easting
40,590.221	46,642.392
40,574.729	46,647.104
40,559.501	46,652.713
40,460.282	46,692.191
40,448.519	46,696.843
40,431.325	46,703.688
40,316.237	46,749.466
40,245.504	46,777.601
40,133.253	46,822.239
40,049.894	46,855.429
40,041.118	46,858.923
39,971.414	46,886.673
39,831.263	46,942.473
39,812.662	46,895.761
39,770.167	46,912.672
39,757.544	46,940.212
39,767.619	46,965.658

to the point of commencement, but excludes these areas delineated by the following coordinates:

Area (1)

Northing	Easting
39,435.664	46,765.028
39,435.664	46,773.028
39,420.424	46,773.028
39,420.424	46,765.028

FIRST SCHEDULE — continued

Northing	Easting
39,499.084	46,713.443
39,499.084	46,719.443
39,497.084	46,719.443
39,497.084	46,713.443

Area (3)

Northing	Easting
39,498.234	46,771.138
39,498.234	46,773.138
39,496.234	46,773.138
39,496.234	46,771.138

The boundary of "AIRPORT LOGISTICS PARK OF SINGAPORE — FREE TRADE ZONE" is delineated in Plan X set out in the Second Schedule.

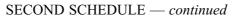
[S 727/2015 wef 01/12/2015]

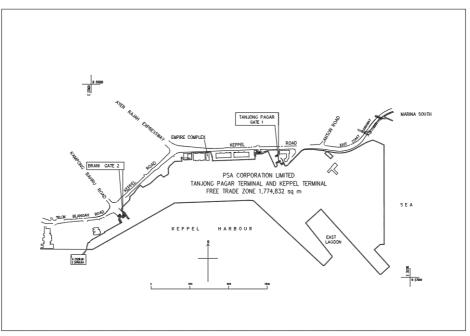
(11) [Deleted by S 417/2016 wef 13/09/2016]

SECOND SCHEDULE

PLAN I

TANJONG PAGAR TERMINAL AND KEPPEL TERMINAL — FREE TRADE ZONE



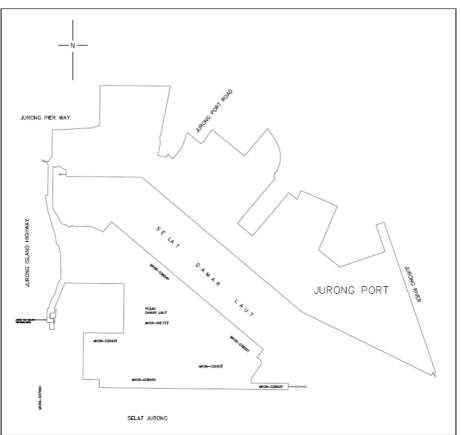


[S 1067/2020 wef 28/12/2020]

PLAN II

JURONG PORT (INCLUDING PULAU DAMAR LAUT) — FREE TRADE ZONE





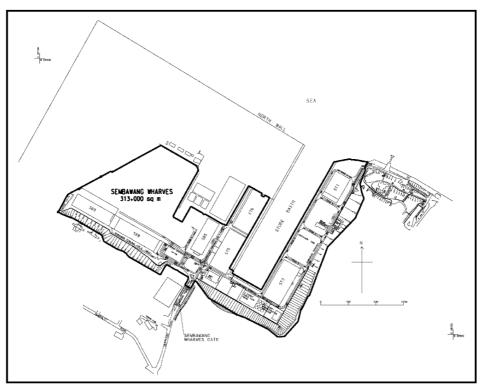
[S 362/2019 wef 06/05/2019]

PLAN III

SEMBAWANG WHARVES — FREE TRADE ZONE

[CAP. 114, N 3

${\tt SECOND} \; {\tt SCHEDULE} - {\it continued}$





[Deleted by S 568/2009]

PLAN V

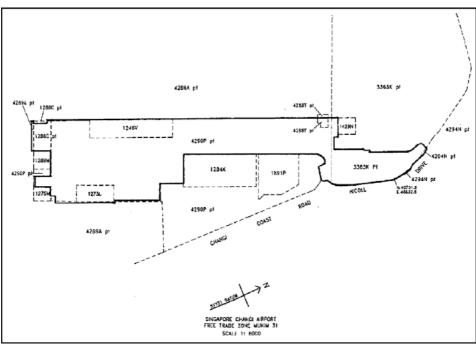
CHANGI AIRPORT CARGO TERMINAL COMPLEX — FREE TRADE ZONE

CAP. 114, N 3]

Free Trade Zones (Declared Areas) Notification

[2014 Ed. p. 65

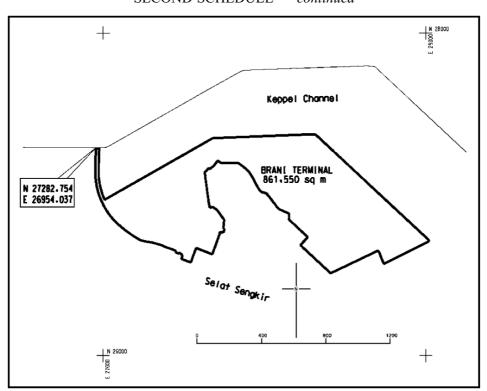




PLAN VI

BRANI TERMINAL — FREE TRADE ZONE

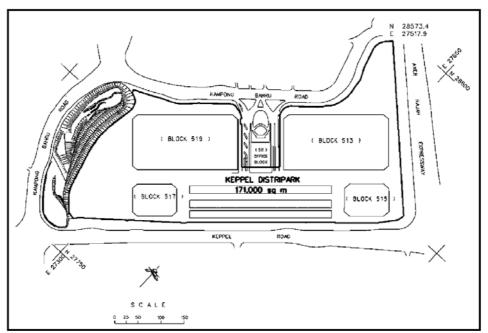
SECOND SCHEDULE — continued



PLAN VII

KEPPEL DISTRIPARK — FREE TRADE ZONE

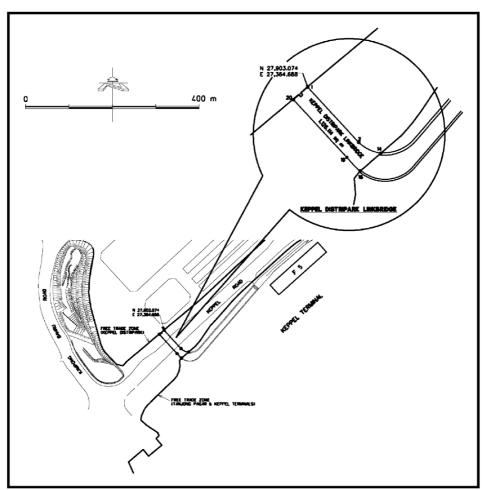
SECOND SCHEDULE — continued



PLAN VIII

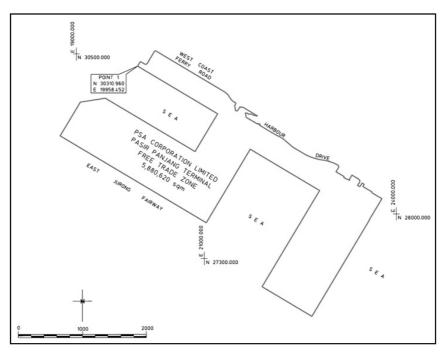
KEPPEL DISTRIPARK LINKBRIDGE — FREE TRADE ZONE





PLAN IX PASIR PANJANG TERMINAL — FREE TRADE ZONE

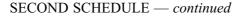
SECOND SCHEDULE — continued

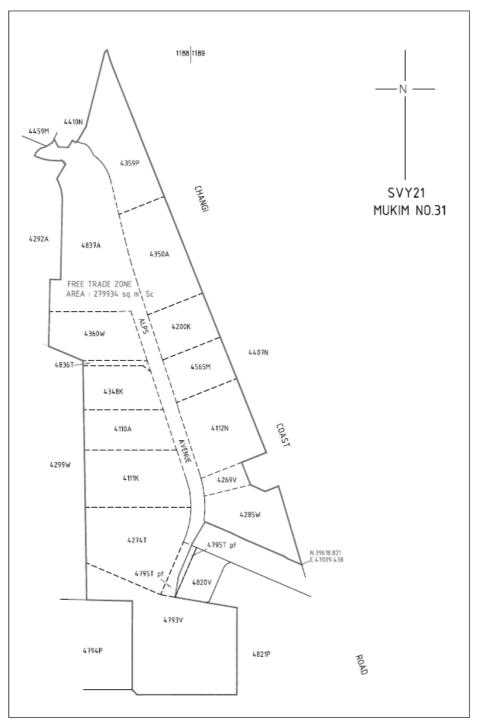


[S 417/2016 wef 13/09/2016]

PLAN X

AIRPORT LOGISTICS PARK OF SINGAPORE — FREE TRADE ZONE





[S 727/2015 wef 01/12/2015]

SECOND SCHEDULE — continued

Plan XI

[Deleted by S 417/2016 wef 13/09/2016]

 $\begin{bmatrix} G.N. Nos. S \, 462/91; S \, 217/92; S \, 429/92; S \, 7/93; S \, 258/93; \\ S \, 390/93; S \, 518/93; S \, 108/95; S \, 435/97; S \, 600/98; \\ S \, 443/99; S \, 535/2000; S \, 596/2000; S \, 598/2000; \\ S \, 199/2001; S \, 282/2001; S \, 383/2001; S \, 208/2002; \\ S \, 334/2002; S \, 529/2002; S \, 37/2003; S \, 106/2003; \\ S \, 33/2004; S \, 45/2004; S \, 64/2004; S \, 283/2004; \\ S \, 626/2005; S \, 272/2006; S \, 490/2007; S \, 602/2008; \\ S \, 4/2009; S \, 127/2009; S \, 477/2009; S \, 568/2009; \\ S \, 336/2010; S \, 637/2011; S \, 259/2012; S \, 705/2013; \\ S \, 317/2014; S \, 412/2014 \end{bmatrix}$

LEGISLATIVE HISTORY

FREE TRADE ZONES (DECLARED AREAS) NOTIFICATION (CHAPTER 114, N 3)

This Legislative History is provided for the convenience of users of the Free Trade Zones (Declared Areas) Notification. It is not part of this Notification.

1.	G.N. No	. S	462/91 —	Free [Trade	Zones	(Declared	Areas)
				Notifi	cation	1991		

	Date of commenceme	ent :	11 October	1991
2.	G.N. No. S 217/92 —	Free Trade Zones Notification 1992	Declared Ar	reas) (Amendment)
	Date of commenceme	ent :	20 May 199	2
3.	G.N. No. S 429/92 —	Free Trade Zones No. 2) Notification		reas) (Amendment
	Date of commenceme	ent :	20 October	1992
4.	G.N. No. S 7/93 — F	ree Trade Zones (D otification 1993	clared Area	ns) (Amendment)
	Date of commenceme	ent :	27 January	1993
5.	1993 Revised Edition	— Free Trade Zon (N 3)	(Declared	Areas) Notification
	Date of operation	:	1 April 1993	3
6.	G.N. No. S 258/93 —	Free Trade Zones Notification 1993	Declared Ar	reas) (Amendment)
	Date of commenceme	ent :	15 July 1993	3
7.	G.N. No. S 390/93 —	Free Trade Zones No. 2) Notification		reas) (Amendment
	Date of commenceme	ent :	15 October	1993
8.	G.N. No. S 518/93 —	Free Trade Zones No. 3) Notification		reas) (Amendment
	Date of commenceme	ent :	24 Decembe	er 1993
9.	G.N. No. S 108/95 —	Free Trade Zones Notification 1995	Declared Ar	reas) (Amendment)
	Date of commenceme	ent :	17 March 19	995

10. G.N. No. S 435/97 — Free Trade Zo Notification 19				
Date of commencement	: 1 October 1997			
11. G.N. No. S 600/98 — Free Trade Zo Notification 19				
Date of commencement	: 31 December 1998			
12. G.N. No. S 598/2000 — Free Trade Z No. 2) Notifi				
Date of commencement	: 1 February 1999 (paragraphs 2(<i>a</i>) and 3(<i>a</i>))			
13. G.N. No. S 598/2000 — Free Trade Z No. 2) Notifi				
Date of commencement	: 6 December 1999 (paragraphs 2(b) and 3(b))			
14. 2000 Revised Edition — Free Trade Zones (Declared Areas) Notification (N 3)				
Date of operation	: 31 January 2000			
15. G.N. No. S 535/2000 — Free Trade Zones (Declared Areas) (Amendment) Notification 2000				
Date of commencement	: 1 December 2000			
16. G.N. No. S 199/2001 — Free Trade Zones (Declared Areas) (Amendment) Notification 2001				
Date of commencement	: 2 April 2001			
17. G.N. No. S 282/2001 — Free Trade Zones (Declared Areas) (Amendment No. 2) Notification 2001				
Date of commencement	: 1 June 2001			
18. G.N. No. S 383/2001 — Free Trade Zones (Declared Areas) (Amendment No. 3) Notification 2001				
Date of commencement	: 17 August 2001			
19. G.N. No. S 208/2002 — Free Trade Z Notification 2				
Date of commencement	: 8 May 2002			

20.	G.N. No. S 334/2002 — Free Trade Zones (Declared Areas) (Amendment No. 2) Notification 2002		
	Date of commencement	nt :	8 July 2002
21.	G.N. No. S 529/2002 —	- Free Trade Zones No. 3) Notificatio	s (Declared Areas) (Amendment on 2002
	Date of commencement	nt :	1 October 2002
22.		Free Trade Zones Notification 2003	(Declared Areas) (Amendment)
	Date of commencement	nt :	24 January 2003
23.	G.N. No. S 106/2003 —	- Free Trade Zones No. 2) Notificatio	s (Declared Areas) (Amendment on 2003
	Date of commencement	nt :	17 March 2003
24.		Free Trade Zones Notification 2004	(Declared Areas) (Amendment)
	Date of commencement	nt :	1 February 2004
25.	G.N. No. S 45/2004 —	Free Trade Zones No. 2) Notification	(Declared Areas) (Amendment n 2004
	Date of commencement	nt :	1 February 2004
26.	G.N. No. S 64/2004 —	Free Trade Zones No. 3) Notification	(Declared Areas) (Amendment n 2004
	Date of commencement	nt :	16 February 2004
27.	G.N. No. S 283/2004 —	- Free Trade Zones No. 4) Notificatio	s (Declared Areas) (Amendment on 2004
	Date of commencement	nt :	17 May 2004
28.	G.N. No. S 626/2005 —	Free Trade Zones Notification 2005	(Declared Areas) (Amendment)
	Date of commencement	nt :	1 October 2005
29.	G.N. No. S 272/2006 —	Free Trade Zones Notification 2006	(Declared Areas) (Amendment)
	Date of commencement	nt :	1 May 2006
30.	G.N. No. S 490/2007 —	Free Trade Zones Notification 2007	(Declared Areas) (Amendment)
	Date of commencement	nt :	20 September 2007

	ee Trade Zones (Declared Areas) (Amendment) tification 2008	
Date of commencement	: 1 December 2008	
32. G.N. No. S 4/2009 — Free Trade Zones (Declared Areas) (Amendment) Notification 2009		
Date of commencement	: 6 January 2009	
33. G.N. No. S 127/2009 — Free Trade Zones (Declared Areas) (Amendment No. 2) Notification 2009		
Date of commencement	: 30 March 2009	
34. G.N. No. S 477/2009 — Free Trade Zones (Declared Areas) (Amendment No. 3) Notification 2009		
Date of commencement	: 9 October 2009	
35. G.N. No. S 568/2009 — Free Trade Zones (Declared Areas) (Amendment No. 4) Notification 2009		
Date of commencement	: 20 November 2009	
36. G.N. No. S 336/2010 — Free Trade Zones (Declared Areas) (Amendment) Notification 2010		
Date of commencement	: 1 July 2010	
37. G.N. No. S 637/2011 — Free Trade Zones (Declared Areas) (Amendment) Notification 2011		
Date of commencement	: 1 December 2011	
38. G.N. No. S 259/2012 — Free Trade Zones (Declared Areas) (Amendment) Notification 2012		
Date of commencement	: 4 June 2012	
	ee Trade Zones (Declared Areas) (Amendment) tification 2013	
Date of commencement	: 1 January 2014	
40. G.N. No. S 317/2014 — Free Trade Zones (Declared Areas) (Amendment) Notification 2014		
Date of commencement	: 30 April 2014	
41. G.N. No. S 412/2014 — Free Trade Zones (Declared Areas) (Amendment No. 2) Notification 2014		
Date of commencement	: 24 June 2014	

42. 2014 Revised Edition — Free Trade Zones (Declared Areas) Notification (N 3)		
Date of operation	: 31 October 2014	
43. G.N. No. S 727/2015 — Free Trade Zones (Declared Areas) (Amendment) Notification 2015		
Date of commencement	: 1 December 2015	
44. G.N. No. S 417/2016 — Free Trade Zones (Declared Areas) (Amendment) Notification 2016		
Date of commencement	: 13 September 2016	
45. G.N. No. S 362/2019 — Free Trade Zones (Declared Areas) (Amendment) Notification 2019		
Date of commencement	: 6 May 2019	
46. G.N. No. S 1067/2020 — Free Trade Zones (Declared Areas) (Amendment) Notification 2020		

Date of commencement : 28 December 2020