First published in the Government Gazette, Electronic Edition, on 13 July 2017 at 5 pm.

### No. S 390

# HOUSING AND DEVELOPMENT ACT (CHAPTER 129)

# HOUSING AND DEVELOPMENT (PRECINCTS FOR LIFT UPGRADING WORKS) (NO. 4) ORDER 2017

#### ARRANGEMENT OF PARAGRAPHS

#### Paragraph

- 1. Citation and commencement
- 2. Declaration of precincts for lift upgrading works The Schedule

In exercise of the powers conferred by section 65B(1) of the Housing and Development Act, the Minister for National Development, after consulting the Housing and Development Board, makes the following Order:

### Citation and commencement

**1.** This Order is the Housing and Development (Precincts for Lift Upgrading Works) (No. 4) Order 2017 and comes into operation on 14 July 2017.

#### **Declaration of precincts for lift upgrading works**

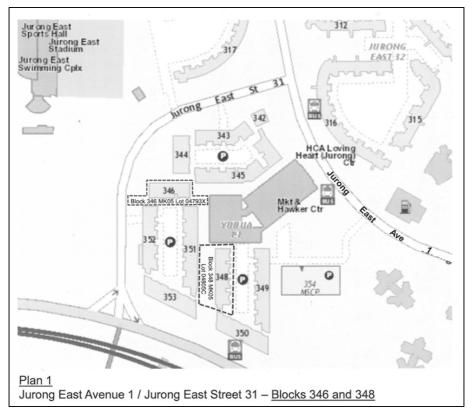
**2.** The parts of the housing estates of the Board described in the Schedule are declared to be precincts for the purpose of carrying out lift upgrading works.

### THE SCHEDULE

1. All that part of the housing estate of the Board bounded by Jurong East Street 31 and Jurong East Avenue 1, comprised in Lot numbers 04793X and 04805C in Mukim 05 and on which Apartment Blocks 346 and 348 are erected, and which is more particularly delineated in Plan 1.

#### PLAN 1

#### JURONG EAST AVENUE 1/JURONG EAST STREET 31

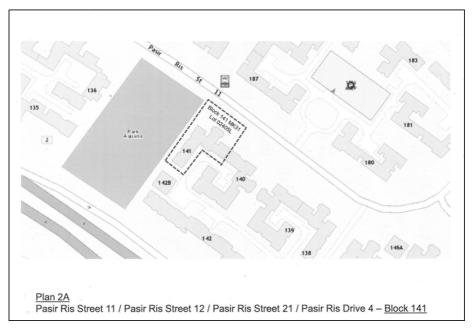


- 2. All that part of the housing estate of the Board:
  - (*a*) at Pasir Ris Street 11 comprised in Lot number 02405L in Mukim 31 and on which Apartment Block 141 is erected, and which is more particularly delineated in Plan 2A;

#### PLAN 2A

#### PASIR RIS STREET 11/PASIR RIS STREET 12/ PASIR RIS STREET 21/PASIR RIS DRIVE 4

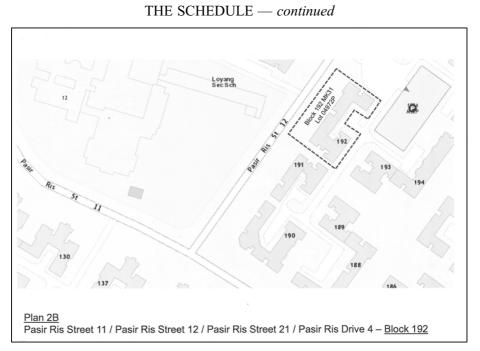




(b) at Pasir Ris Street 12 comprised in Lot number 04972P in Mukim 31 and on which Apartment Block 192 is erected, and which is more particularly delineated in Plan 2B;

#### PLAN 2B

PASIR RIS STREET 11/PASIR RIS STREET 12/ PASIR RIS STREET 21/PASIR RIS DRIVE 4

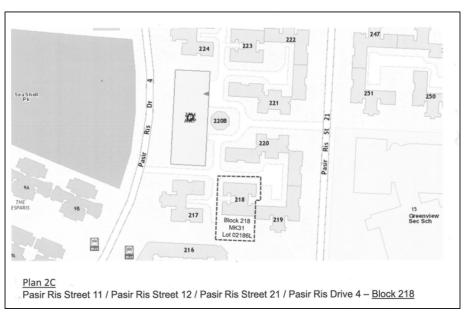


(c) bounded by Pasir Ris Drive 4 and Pasir Ris Street 21, comprised in Lot number 02186L in Mukim 31 and on which Apartment Block 218 is erected, and which is more particularly delineated in Plan 2C;

PLAN 2C

## PASIR RIS STREET 11/PASIR RIS STREET 12/ PASIR RIS STREET 21/PASIR RIS DRIVE 4

Informal Consolidation – version in force from 14/7/2017

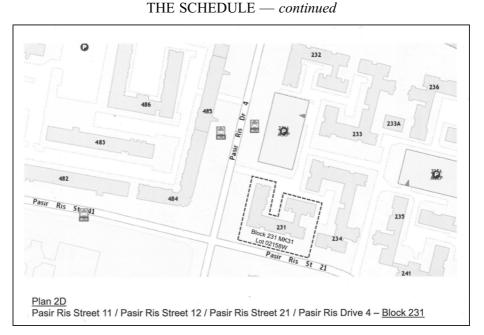


(*d*) bounded by Pasir Ris Drive 4 and Pasir Ris Street 21, comprised in Lot number 02158W in Mukim 31 and on which Apartment Block 231 is erected, and which is more particularly delineated in Plan 2D; and

### PLAN 2D

## PASIR RIS STREET 11/PASIR RIS STREET 12/ PASIR RIS STREET 21/PASIR RIS DRIVE 4

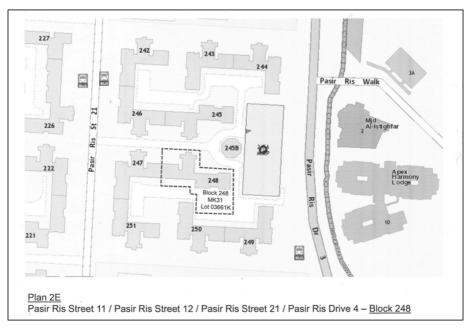
THE SCHEDULE — continued



(e) bounded by Pasir Ris Drive 3 and Pasir Ris Street 21, comprised in Lot number 03661K in Mukim 31 and on which Apartment Block 248 is erected, and which is more particularly delineated in Plan 2E.

### PLAN 2E

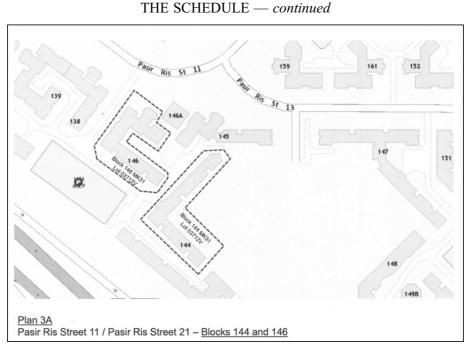
PASIR RIS STREET 11/PASIR RIS STREET 12/ PASIR RIS STREET 21/PASIR RIS DRIVE 4



- 3. All that part of the housing estate of the Board:
  - (a) bounded by Pasir Ris Street 11 and Pasir Ris Street 13, comprised in Lot number 03712V in Mukim 31 and on which Apartment Blocks 144 and 146 are erected, and which is more particularly delineated in Plan 3A; and

#### PLAN 3A

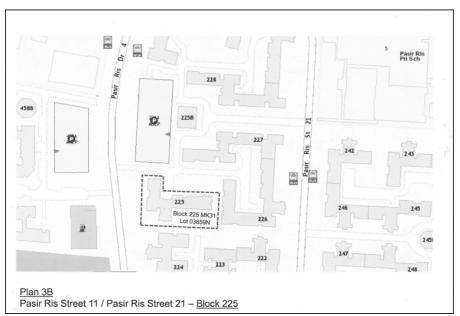
#### PASIR RIS STREET 11/PASIR RIS STREET 21



(*b*) bounded by Pasir Ris Drive 4 and Pasir Ris Street 21, comprised in Lot number 03659N in Mukim 31 and on which Apartment Block 225 is erected, and which is more particularly delineated in Plan 3B.

PLAN 3B

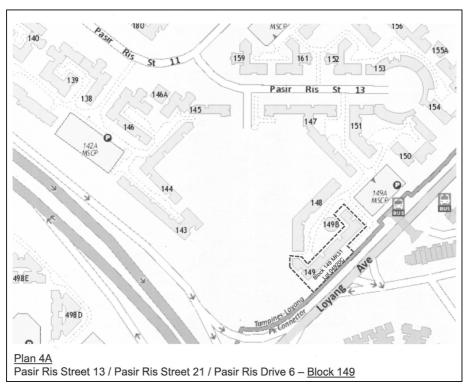
## PASIR RIS STREET 11/PASIR RIS STREET 21



- 4. All that part of the housing estate of the Board:
  - (*a*) bounded by Pasir Ris Street 13 and Loyang Avenue, comprised in Lot number 04920C in Mukim 31 and on which Apartment Block 149 is erected, and which is more particularly delineated in Plan 4A;

# PLAN 4A

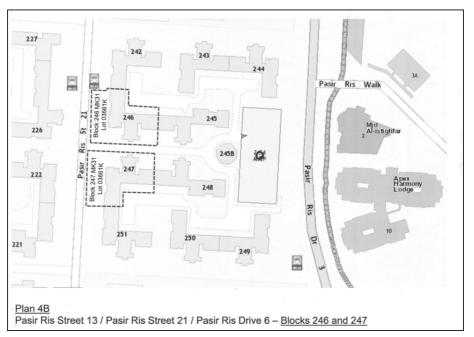
### PASIR RIS STREET 13/PASIR RIS STREET 21/ PASIR RIS DRIVE 6



(*b*) at Pasir Ris Street 21 comprised in Lot number 03661K in Mukim 31 and on which Apartment Blocks 246 and 247 are erected, and which is more particularly delineated in Plan 4B; and

#### PLAN 4B

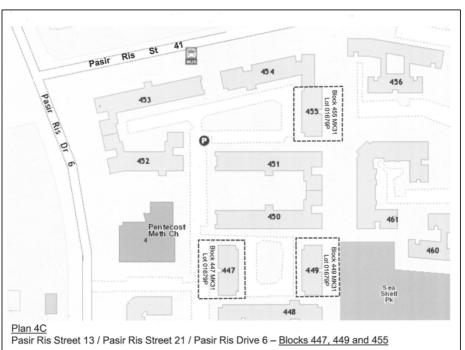
PASIR RIS STREET 13/PASIR RIS STREET 21/ PASIR RIS DRIVE 6



(c) bounded by Pasir Ris Drive 6 and Pasir Ris Street 41, comprised in Lot number 01679P in Mukim 31 and on which Apartment Blocks 447, 449 and 455 are erected, and which is more particularly delineated in Plan 4C.

#### PLAN 4C

### PASIR RIS STREET 13/PASIR RIS STREET 21/ PASIR RIS DRIVE 6



THE SCHEDULE — continued

Made on 7 July 2017.

OW FOONG PHENG Permanent Secretary, Ministry of National Development, Singapore.

[440-40-02-0003; AG/LEGIS/SL/129/2015/1 Vol. 1]