PROTECTED AREAS AND PROTECTED PLACES ACT (CHAPTER 256, SECTION 5(1))

PROTECTED PLACES (CONSOLIDATION) ORDER

ARRANGEMENT OF PARAGRAPHS

Paragraph

- 1. Citation
- 2. Protected places, permits and authorised officers The Schedule

Citation

1. This Order may be cited as the Protected Places (Consolidation) Order.

Protected places, permits and authorised officers

2. The premises described in the second column of the Schedule are declared to be protected places for the purposes of the Protected Areas and Protected Places Act, and no person shall be in those premises unless he is in possession of a pass-card or permit issued by the authority specified in the first column of the Schedule or has received the permission of an authorised officer on duty at the premises to enter the premises.

THE SCHEDULE

First column
The Authority
Protected Place

- (1) S 319/91 [26.7.91]
 The Director,
 Electricity
 Department, Public
 Utilities Board.
- (1) Deleted by S 124/2008, wef 14/03/2008.
- (2) PUBLIC UTILITIES BOARD 230 KV SUBSTATION AT UPPER JURONG ROAD.

First column
The Authority

Second column
Protected Place

All that area comprised wholly on part of Lot 2271 MK No. 16 occupied by "PUB 230 kv Substation" containing an area of about 15,624.4 square metres and bounded approximately as follows:

Commencing at a point on the south-eastern corner of the perimeter fence of the aforesaid "PUB 230 kv Substation" which point is 34,475.152 metres North and 11,468.205 metres East of the Survey Department origin of co-ordinates, the boundaries run along successive lines of fences of bearings and distances as under:

Bearing	Distance in metres
270° 07′	88.6 (along fence)
347° 42′	4.7 (along fence)
331° 34′	8.9
0° 00′	154.6
90° 25′	1.7
157° 08′	5.0
168° 47′	2.6
178° 00′	5.2
88° 48′	1.0 (at pillar of gate)
89° 33′	7.2 (along pillars of gate)
89° 54′	1.2 (along pillars of side gate)
90° 18′	1.0 (along fence)
2° 25′	7.8
16° 35′	2.7
25° 32′	2.8
87° 50′	56.4

First column		Second column Protected Place
The Authority		Flotected Flace
	150° 13′	3.8
	90° 58′	1.3 (at pillar of side gate)
	90° 45′	1.1
	91° 03′	7.2 (along pillars of main gate)
	91° 06′	1.0 (along fence)
	19° 00′	4.2
	87° 46′	6.6
	180° 02′	170.8

to the point of Commencement.

- (3) Deleted by S 124/2008, wef 14/03/2008.
- (4) PUBLIC UTILITIES BOARD 230 KV SUBSTATION AT WEST ADMIRALTY ROAD.

All that area comprised partly in Lot 1680 and partly in Lot 1681Pt MK No. 13 occupied by "PUB 230/66 KV Substation" containing an area of 6,968.2 square metres and bounded approximately as follows:

Commencing at a point on the south-western corner of the perimeter fence of the aforesaid "PUB Substation" which point is 49,254.244 metres North and 25,466.347 metres East of the Survey Department of origin of co-ordinates, the boundaries run along successive lines of fences of bearings and distances as under:

Bearing	Distance in metres
333° 54′	10.1 (along fence fronting Sembawang)
52° 32′	0.4
334° 00′	32.1

First column	S	econd column
The Authority	P	rotected Place
	333° 31′	12.6
	330° 01′	16.1
	48° 34′	0.5
	329° 41′	18.5
	329° 33′	3.3
	37° 14′	17.7
	64° 13′	26.8 (along fence fronting Admiralty Road West)
	154° 22′	7.4
	62° 56′	0.9
	63° 57′	10.2 (along a gate)
	66° 57′	0.6 (along a fence)
	335° 08′	7.4
	64° 04′	18.1
	154° 22′	41.8
	154° 27′	25.0
	154° 17′	22.5
	63° 35′	0.5
	155° 14′	12.0
	244° 27′	44.4
	244° 38′	25.6

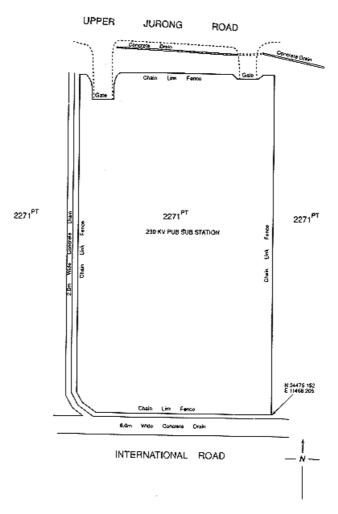
to the point of commencement.

The boundaries of the Public Utilities Board 230 KV Substations at Pasir Panjang Road, Upper Jurong Road, Ubi Avenue 3 and West Admiralty Road are delineated in the Plans set out hereunder.

- (1) Form 1 Deleted by S 124/2008, wef 14/03/2008.
- (2) Public Utilities Board 230 KV Substation at Upper Jurong Road

First column
The Authority

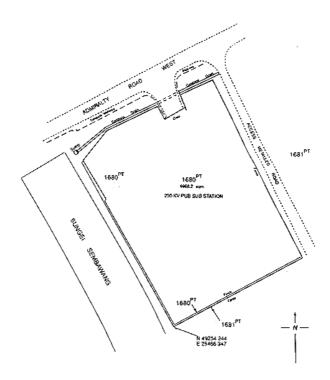
Second column
Protected Place



- (3) Form 3 Deleted by S 124/2008, wef 14/03/2008.
- (4) Public Utilities Board 230 KV Substation at West Admiralty Road

First column The Authority

Second column Protected Place



First column The Authority Second column Protected Place

(2) S 330/91 General & Engineering Limited.

[2.8.91] SINGAPORE **SHIPBUILDING** Manager, ENGINEERING LIMITED PREMISES, NO. Singapore Shipbuilding 16 BENOI ROAD SINGAPORE 2262.

> All that area comprised wholly in Lot 203 MK No. 7 (TUAS) occupied by the "SINGAPORE **SHIPBUILDING ENGINEERING** & LIMITED" containing an of about area 20,224.2 bounded square metres and approximately as follows:

First column
The Authority

Second column
Protected Place

Commencing at the southern-most corner of the perimeter fence of the aforesaid "SINGAPORE SHIPBUILDING & ENGINEERING LIMITED" which point is 31,480.060 metres North and 10,772.082 metres East of the Survey Department origin of co-ordinates, the boundaries run along successive lines of fences of bearings and distances as under:

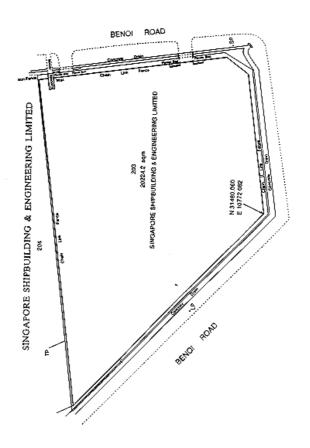
Bearing	Distance in metres
315° 17′	76.6 (along bottom of slope)
315° 15′	87.4 (along bottom of slope)
82° 52′	36.2
49° 12′	0.1
82° 54′	60.8
82° 46′	51.9
82° 44′	53.5
172° 35′	5.3
262° 56′	4.8 (along concrete access)
187° 24′	0.2
173° 03′	2.6 (at bin centre)
157° 52′	0.3
83° 31′	4.4
172° 22′	4.9 (along a wall)
173° 00′	8.0 (across an access road)
172° 53′	4.9 (along a wall)
84° 32′	0.3

First column The Authority		Second column Protected Place
The Authority	172° 48′	
	1/2 48	55.1
	265° 47′	0.3
	172° 33′	6.1 (partly along a wall)
	172° 33′	7.7 (across an access)
	172° 46′	6.2 (partly along a wall)
	88° 38′	0.3
	172° 52′	13.8 (along bottom of slope)
	177° 12′	3.6 (along bottom of slope)
	219° 29′	16.2 (along bottom of slope)
	258° 39′	3.6
	262° 52′	45.4
	262° 41′	41.5

to the point of commencement.

The boundaries of "SINGAPORE SHIP-BUILDING & ENGINEERING LIMITED" are delineated in the Plan set out hereunder.

First column The Authority Second column Protected Place



First column The Authority

Second column Protected Place

The Director, Electricity

(3) S 345/91 (1) [8.8.91] (1) PUBLIC UTILITIES BOARD 230/66/22KV SUBSTATION AT KALLANG BASIN.

Department.

All that area comprised wholly in Lots 6541,5241 and 6535 MK No. 24 occupied by "PUB 230/66/22KV substation" containing an area of 17,417.2 square metres and bounded approximately as follows:

First column
The Authority

Second column
Protected Place

Commencing at the southern-west point of the perimeter fence of the aforesaid "PUB substation" which point is 33,514.518 metres North and 32,160.033 metres East of the Survey Department of origin of co-ordinates, the boundaries run along successive lines of fences of bearings and distances as under:

Bearing	Distance in metres
275° 14′	37.6 (along fence beside a concrete drain)
327° 10′	8.5
310° 30′	4.9
327° 14′	26.1
328° 50′	38.0
14° 51′	7.3 (along fence)
57° 49′	28.9 (along fence fronting Kallang Bahru)
54° 32′	0.2
58° 11′	20.3
58° 19′	1.2 (along a side gate)
58° 12′	9.5 (to another side gate)
59° 55′	1.2 (along a side gate)
57° 38′	18.2 (along fence)
59° 32′	2.8
82° 25′	2.8
32° 16′	0.1
58° 08′	3.4 (along a gate)
97° 30′	0.1
57° 16′	14.2 (along a fence)

First column	Se	cond column
The Authority	Pro	otected Place
	7° 06′	0.1
	55° 01′	2.1
	58° 05′	5.3 (along a gate)
	58° 24′	46.8
	110° 12′	11.4
	148° 15′	30.7 (along fence fronting Geylang Bahru)
	148° 30′	36.0
	149° 46′	5.6
	151° 23′	6.1
	152° 54′	18.0 (across a concrete drain)
	238° 02′	58.7
	238° 15′	19.4
	237° 04′	2.5
	238° 26′	44.0
	239° 28′	7.8
	238° 51′	0.2
	255° 59′	2.9 (across a concrete drain)

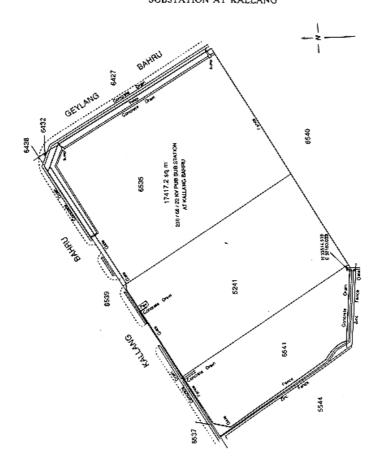
to the point of commencement.

The boundaries of the "PUB 230/66/22KV substation" are more particularly delineated in the Plan set out hereunder.

First column
The Authority

Second column
Protected Place

PUBLIC UTILITIES BOARD SUBSTATION AT KALLANG



The Director, Electricity Department.

(2) PUBLIC UTILITIES BOARD 230/66/22KV SUBSTATION AT AYER RAJAH CRESCENT.

All that area comprised wholly in Lot 1711 MK No. 3 occupied by "PUB 230/66/22KV substation" containing an area of 13,518.6 square metres and bounded approximately as follows:

First column
The Authority

Second column
Protected Place

Commencing at the south-easterly corner of the perimeter fence of the aforesaid "PUB substation" which point is 30,997.930 metres North and 23,042.284 metres East of the Survey Department of origin of co-ordinates, the boundaries run along successive lines of fences of bearings and distances as under:

Bearing	Distance in metres
292° 17′	2.7 (along fence)
293° 40′	0.8 (concrete gate pillar)
20° 31′	0.6
292° 47′	5.9 (along gate)
204° 24′	0.6 (concrete gate pillar)
293° 32′	0.8
305° 21′	5.8 (along fence)
303° 26′	32.5
292° 53′	64.8
342° 04′	2.9
339° 53′	9.8
22° 25′	15.5
22° 55′	1.3 (along small gate)
22° 36′	9.2 (along big gate)
22° 25′	1.2 (along small gate)
23° 28′	0.2 (across concrete gate pillar)
292° 52′	0.1 (along brick wall)
22° 52′	23.0 (along outer face of brick wall fronting Ayer Rajah Crescent)
112° 38′	4.3

First column The Authority		Second column Protected Place
	21° 23′	0.9
	22° 28′	7.3 (along big gate)
	22° 12′	0.8 (across concrete gate pillar)
	22° 32′	1.0 (along small gate)
	292° 41′	4.4 (along outer face of brick wall)
	23° 01′	0.4
	74° 10′	0.1 (along fence)
	22° 55′	31.5
	68° 33′	13.0

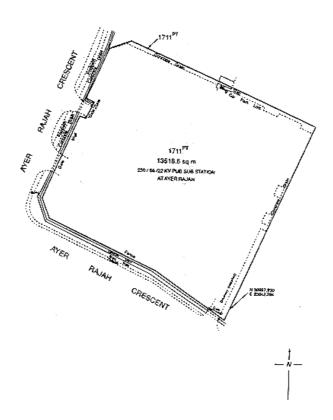
to the point of commencement.

The boundaries of the "PUB 230/66/22KV substation" are more particularly delineated in the Plan set out hereunder.

First column The Authority

Second column Protected Place

PUBLIC UTILITIES BOARD SUBSTATION AT AYER RAJAH CRESCENT



Department.

The Director, Electricity (3) PUBLIC UTILITIES BOARD 230/66/22KV SUBSTATION AT TAMPINES ROAD.

All that area comprised wholly in Lot 999 MK No. 29 occupied by "PUB 230/66/22KV substation" containing an area of 14,828.7 square metres and bounded approximately as follows:

Commencing at the south-easterly corner of the perimeter fence of the aforesaid "PUB substation" which point is 39,107.490 metres North and 39,971.614 metres East of the Survey Department of origin of co-ordinates, the boundaries run along

First column		Second column
The Authority		Protected Place
	successive lines as under:	s of fences of bearings and distances
	Bearing	Distance in metres
	278° 01′	32.3 (along fence)
	278° 11′	26.9
	278° 06′	33.0
	278° 11′	26.8
	278° 10′	36.1
	8° 06′	32.8
	8° 07′	24.0
	8° 12′	36.2
	87° 48′	7.1 (along fence fronting Tampines Road)
	185° 09′	1.0
	186° 17′	3.8 (along a gate)
	97° 33′	13.0 (along fence)
	98° 20′	1.2
	98° 34′	3.8
	98° 03′	7.8 (along a gate)
	95° 44′	1.1
	7° 18′	9.7
	87° 35′	11.6
	89° 25′	30.5
	101° 19′	29.1
	111° 57′	6.3
	125° 17′	9.3
	140° 18′	33.0

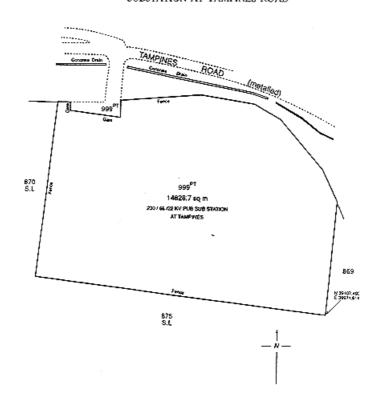
THE SCHEDULE — continued

First column		Second column
The Authority		Protected Place
	157° 26′	6.1
	146° 00′	12.8
	188° 05′	32.1
	188° 09′	29.8

to the point of commencement.

The boundaries of the "PUB 230/66/22KV substation" are more particularly delineated in the Plan set out hereunder:

PUBLIC UTILITIES BOARD
SUBSTATION AT TAMPINES ROAD



First column The Authority Second column Protected Place

Department.

The Director, Electricity (4) PUBLIC UTILITIES BOARD 230/66/22KV SUBSTATION AT CHOA CHU KANG ROAD.

> All that area comprised wholly in Lot 1529 MK No. 10 occupied by "PUB 230/66/22KV substation" containing an area of 8,313.9 square metres and bounded approximately as follows:

> Commencing at the south-westerly corner of the perimeter fence of the aforesaid "PUB substation" which point is 39,750.911 metres North and 19,303.460 metres East of the Survey Department of origin of co-ordinates, the boundaries run along successive lines of fences of bearings and distances as under:

Bearing	Distance in metres
1° 42′	33.9 (along fence)
1° 44′	34.7
1° 57′	33.2
80° 01′	10.3 (along fence fronting Choa Chu Kang Road)
73° 22′	13.0
68° 05′	15.8
183° 44′	5.3
91° 01′	0.6
91° 30′	11.5 (along a gate)
92° 12′	2.0 (along a fence)
1° 43′	8.8
66° 42′	15.9
67° 12′	11.3
181° 25′	23.0
181° 57′	32.8

First column		Second column
The Authority		Protected Place
	181° 58′	27.7
	182° 33′	42.1
	271° 12′	33.8
	271° 28′	23.0
	252° 43′	9.7
	271° 25′	9.0

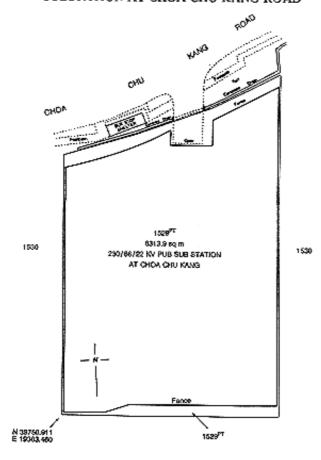
to the point of commencement.

The boundaries of the "PUB 230/66/22KV substation" are more particularly delineated in the Plan set out hereunder:

First column
The Authority

Second column
Protected Place

PUBLIC UTILITIES BOARD SUBSTATION AT CHOA CHU KANG ROAD



- (4) [Deleted by S 789/2019 wef 01/12/2019]
- (5) [Deleted by S 408/2020 wef 30/05/2020]

First column
The Authority

Second column
Protected Place

(6) S 399/91 [13.9.91] (1) KHALSA CRESCENT PRISON Director of Prisons.

All that area comprised in part of State Land Lots 932 and 2006 Mukim No. 13 (Sembawang) occupied by KHALSA CRESCENT PRISON containing an area of about 27,499 square metres and bounded approximately as follows:

Commencing at the northern-most corner of the perimeter fence of the aforesaid KHALSA CRESCENT PRISON which point is 48,265.1 metres North and 22,421.1 metres East of the Survey Department origin of co-ordinates (30,000 metres North, 30,000 metres East), the boundary runs along successive lines of fences of bearings and distances as under:

Bearing	Distance in metres
163° 11′	140.3
257° 23′	8.5
259° 39′	56.9 (partly along a gate)
306° 04′	18.0
206° 50′	8.8
200° 08′	5.6
285° 29′	6.1 (along a gate)
196° 26′	14.0 (partly along a gate)
286° 32′	127.1
238° 23′	4.0
267° 22′	5.4
11° 19′	4.8 (along a gate)
286° 26′	42.5
21° 50′	66.1
73° 36′	114.6

First column
The Authority

Second column
Protected Place

79° 43′

91.3

to the point of commencement.

The boundaries of KHALSA CRESCENT PRISON are more particularly delineated and edged pink on Survey Plan No. S.P. 20013 filed in the office of the Chief Surveyor, Singapore.

Director of Prisons.

(2) FALKLAND CENTRE AND ANCILLARIES (PASSAGEWAY AND PARADE SQUARE)

All those areas comprised in parts of State Land Lot 1300 Mukim No 13 (Sembawang) occupied by "FALKLAND CENTRE" and its ancillary facilities namely "PASSAGEWAY" and "PARADE SQUARE" containing areas of about 5,826 square metres, 228 square metres and 3,926 square metres, respectively, and bounded approximately as follows:

(a) FALKLAND CENTRE

Commencing at a northern-most corner of the perimeter fence of the aforesaid "FALKLAND CENTRE" which point is 49,258.3 metres North and 27,240.2 metres East of the Survey Department origin of co-ordinates (30,000 metres North, 30,000 metres East), the boundaries run along successive lines of fences of bearings and distances as under:

Bearing	Distance in metres
119° 06′	41.4
209° 34′	5.9
119° 19′	36.1
37° 52′	3.4
119° 58′	23.5
206° 46′	2.9

First column		Second column
The Authority		Protected Place
	117° 44′	11.9
	202° 20′	21.7
	204° 10′	1.2 (along a gate)
	202° 35′	4.0 (along a gate)
	297° 51′	5.7
	210° 55′	42.9
	301° 33′	56.6
	297° 28′	0.9 (along a gate)
	302° 57′	1.9
	18° 40′	39.2
	9° 59′	7.8
	299° 28′	43.0
	34° 22′	26.9

to the point of commencement.

(b) PASSAGEWAY ANCILLARY TO FALKLAND CENTRE

Commencing at a northern-most corner of the perimeter fence of the aforesaid "PASSAGEWAY ANCILLARY" to "FALKLAND CENTRE" which point is 49,166.6 metres North and 27,246.6 metres East of the Survey Department origin of coordinates (30,000 metres North, 30,000 metres East), the boundaries run along successive lines of fences of bearings and distances as under:

Bearing	Distance in metres	
124° 42′	0.3	
114° 49′	2.4 (along a gate)	
109° 22′	0.8	
199° 46′	33.8	

THE SCHEDULE — continued

First column		Second column
The Authority		Protected Place
	190° 02′	17.6
	208° 16′	1.1 (along a gate)
	211° 23′	0.7
	294° 23′	0.8
	300° 09′	2.4 (along a gate)
	300° 06′	0.6
	298° 10′	2.8
	19° 47′	51.2
	35° 12′	1.1

to the point of commencement; and

(c) PARADE SQUARE ANCILLARY TO FALKLAND CENTRE

Commencing at a northern-most corner of perimeter fence of the aforesaid "PARADE SQUARE ANCILLARY TO FALKLAND CENTRE" which point is 49,116.3 metres North and 27,231.1 metres East of the Survey Department origin of co-ordinates (30,000 metres North, 30,000 metres East), the boundaries run along successive lines of fences of bearings and distances as under:

Bearing	Distance in metres	
124° 06′	0.6	
120° 09′	2.4 (along a gate)	
114° 23′	0.8	
119° 57′	83.4	
211° 18′	45.4	
300° 07′	86.2	
30° 08′	45.1	

to the point of commencement.

First column
The Authority

Second column
Protected Place

The boundaries of "FALKLAND CENTRE" together with those of the "PASSAGEWAY" and "PARADE SQUARE ANCILLARY" to the "FALKLAND CENTRE" are more particularly delineated and edged pink on Survey Plan No. 20015 filed in the office of the Chief Surveyor, Singapore.

Director of Prisons

(3) SELARANG PARK CENTRE

All that area comprised in part of State Land Lot 1610 MUKIM NO. 31 (CHANGI) occupied by "SELARANG PARK CENTRE" containing an area of about 1,549 square metres and bounded approximately as follows:

Commencing at the northern-most point of the aforesaid "SELARANG PARK CENTRE" which point is 39,445.7 metres North and 44,150.4 metres East of the Survey Department origin of co-ordinates (30,000 metres North, 30,000 metres East), the boundary runs along successive lines of fences of bearings and distances as under:

Bearing	Distance in metres
108° 39′	30.0 (partly along a gate)
103° 28′	10.1 (along building wall)
184° 17′	0.1 (along building wall)
105° 35′	1.8 (along a gate)
103° 15′	17.7
157° 17′	20.2 (partly along a gate)
158° 29′	3.4
165° 14′	2.4
182° 47′	3.3
277° 45′	33.3

First column The Authority		Second column Protected Place	
	283° 05′	2.0	
	283° 29′	10.1 (along building wall)	
	10° 32′	0.8 (along building wall)	
	319° 38′	36.9	
	13° 47′	7.9	

to the point of commencement.

The boundary of "SELARANG PARK CENTRE" are more particularly delineated and edged pink on Survey Plan No. S.P. 30016 filed in the office of the Chief Surveyor, Singapore.

(4) [Deleted by S 19/2013 wef 16/01/2013]

(5) TANAH MERAH CENTRE

All that area comprised in part of State Land Lot 341-2 MUKIM NO. 31 (CHANGI) occupied by "TANAH MERAH CENTRE" containing an area of about 10,819 square metres and bounded approximately as follows:

Commencing at the northern-most point of the aforesaid "TANAH MERAH CENTRE" which point is 39,098.0 metres North and 44,308.9 metres East of the Survey Department origin of co-ordinates (30,000 metres North, 30,000 metres East), the boundaries run along successive lines of fences of bearings and distances as under:

Bearing	Distance in metres	
146° 53′	26.2	
236° 02′	46.5	
325° 49′	3.6	
236° 50′	18.4	
165° 03′	50.9	

Director of Prisons.

First column The Authority		Second column Protected Place
The Audionty	174° 22′	3.6
	161° 03′	8.7
	179° 11′	30.2
	94° 49′	
		32.3
	184° 31′	63.9
	226° 17′	58.7
	323° 45′	12.4
	325° 53′	5.9
	331° 22′	3.0
	340° 04′	3.0
	345° 04′	3.0
	350° 38′	3.1
	359° 59′	6.0
	6° 32′	3.0
	13° 51′	3.1
	15° 24′	40.0
	7° 07′	6.0
	359° 03′	11.2
	21° 25′	2.8
	1° 36′	7.4 (along a gate)
	339° 03′	4.5
	272° 44′	3.5
	2° 39′	5.6
	322° 10′	44.3
	320° 16′	14.0
	326° 57′	13.5
	236° 38′	3.0

First column		Second column
The Authority		Protected Place
	314° 57′	3.7
	319° 59′	4.0 (along a gate)
	330° 17′	3.2
	322° 35′	6.2
	55° 57′	10.2
	48° 35′	4.2
	36° 20′	5.0
	43° 59′	2.0
	47° 23′	2.6
	55° 28′	2.5
	59° 59′	1.9
	58° 48′	16.7
	48° 28′	15.1
	47° 45′	7.2
	57° 50′	32.9
	61° 42′	11.9
	64° 52′	13.1

to the point of commencement.

The boundaries of "TANAH MERAH CENTRE" are more particularly delineated and edged pink on Survey Plan No. S.P.30013 filed in the office of the Chief Surveyor, Singapore.

Director of Prisons.

(6) PRISON HEADQUARTERS

All that areas comprised in part of State Land Lots 341-1, 341-2, 341-4, 365, 1312 and part of UPPER CHANGI ROAD NORTH Mukim No. 31 (CHANGI), occupied by "PRISON HEADQUARTERS" containing an area of about 42,236 square metres and bounded approximately as follows:

First column
The Authority

Second column
Protected Place

Commencing at the northern-most point of the aforesaid "PRISON HEADQUARTERS" which point is 39,224.7 metres North and 44,614.2 metres East of the Survey Department origin of co-ordinates (30,000 metres North, 30,000 metres East), the boundaries run along successive lines of fences of bearings and distances as under:

Bearing	Distance in metres
122° 52′	3.1
169° 51′	20.0
211° 38′	5.2 (along a gate)
124° 53′	5.2
160° 07′	32.4
88° 09′	11.7
170° 13′	21.2
193° 33′	52.5
114° 27′	4.7
202° 25′	2.8
187° 21′	54.3
238° 31′	25.2
203° 04′	42.3
202° 59′	100.9
293° 02′	86.7
315° 32′	28.2
226° 44′	11.4
315° 48′	44.9
47° 16′	37.7
318° 21′	17.9

First column		Second column
The Authority		Protected Place
	1° 01′	10.0 (across a gap)
	58° 08′	15.9
	38° 31′	23.4
	327° 17′	76.4
	68° 34′	5.8

to meet a point at the corner of a garden wall, thence along the outer face of the garden wall on successive lines of fences of bearings and distances as under:

Bearing	Distance in metres
340° 15′	0.2
70° 57′	3.7
159° 34′	0.6
68° 51′	0.4
158° 23′	0.3

to meet a gate, thence along the said gate on a line of bearing of 85° 34′ for a distance of 9.1 metres to meet a point at the corner of a pillar on successive lines of fences of bearings and distances as under:

Bearing	Distance in metres
351° 04′	0.3
79° 27′	0.3

to meet a point along another garden wall, thence partly along the outer face of the said garden wall on a line of bearing of 9° 39′ for a distance of 0.8 metres to meet another point, thence across the garden wall on a line of bearing of 83° 55′ for a distance of 0.1 metre to meet a fence, thence along successive lines of fences of bearings and distances as under:

First column		Second column
The Authority		Protected Place
	Bearing	Distance in metres
	83° 55′	26.7
	80° 46′	24.1
	78° 30′	19.7
	70° 09′	7.3
	61° 29′	31.4
	45° 18′	21.0
	355° 55′	3.0
	47° 50′	13.7
	43° 34′	21.2
	37° 27′	47.8
	54° 58′	4.9

to the point of commencement.

The boundaries of "PRISON HEADQUARTERS" are more particularly delineated and edged pink on Survey Plan No. S.P.30014 filed in the office of the Chief Surveyor, Singapore.

Director of Prisons.

(7) CLEMENTI CENTRE

All that area comprised in part of State Land Lot 79-4 MUKIM No. 3 (PASIR PANJANG) occupied by "CLEMENTI CENTRE" containing an area of about 5,195 square metres and bounded approximately as follows:

Commencing at the northern-most point of the aforesaid "CLEMENTI CENTRE" which point is 30,372.2 metres North and 21,556.0 metres East of the Survey Department origin of coordinates (30,000 metres North, 30,000 metres East), the boundaries run along successive lines of fences of bearings and distances as under:

First column The Authority		Second column Protected Place
The Humority	Bearing	Distance in metres
	<u> </u>	Distance in metres
	112° 46′	36.0
	195° 06′	42.5
	195° 58′	63.7
	288° 09′	17.3
	288° 40′	5.1 (along a gate)
	288° 26′	36.1
	23° 38′	39.5
	42° 10′	6.7
	28° 25′	64.3

to the point of commencement.

The boundaries of "CLEMENTI CENTRE" are more particularly delineated and edged pink on Survey Plan No. S.P. 40011 filed in the office of the Chief Surveyor, Singapore.

[S 19/2013 wef 16/01/2013]

First column

The Authority

Protected Place

(7) S 422/91 [27.9.91] Chief SINGAPORE ELECTRONIC & Executive Officer ENGINEERING (PRIVATE) LIMITED (VP/GM), Singapore PREMISES.
Electronic & Engineering (Private) Limited

All that area comprised in part of Lot 8882 No. 18 (ANG MO KIO), occupied by "SINGAPORE ELECTRONIC & ENGINEERING (PRIVATE) LIMITED PREMISES" containing an area of about 14,760 square metres and bounded approximately as follows:

First column

Second column

The Authority

Protected Place

Commencing at a point on the northern-most corner of the perimeter fence of the aforesaid "SINGAPORE ELECTRONIC & ENGINEERING (PRIVATE) LIMITED PREMISES" which point is 41,566.9 metres North and 29,828.7 metres East of the Survey Department origin of co-ordinates (N 30,000m, E. 30,000 m), the boundaries run along successive lines of fence of bearings and distances as under:

Bearing	Distance in metres
94° 47′	6.0
100° 08′	6.0
111° 08′	6.2
120° 01′	6.0
126° 29′	5.7
135° 50′	5.8
142° 49′	6.0
150° 14′	5.9
162° 53′	6.0
169° 54′	6.2
179° 00′	6.2
184° 50′	63.6
267° 19′	32.6
267° 33′	107.6 (along two successive gates)
353° 41′	2.0
356° 03′	6.6 (along a gate)
359° 28′	0.9

First column	Second column

The Authority Protected Place

to meet a building wall, thence along successive lines following the building wall of bearings and distances as under:

Bearing	Distance in metres
269° 06′	0.1
359° 06′	0.1
272° 19′	0.1
352° 11′	0.3
82° 11′	0.1
357° 11′	2.5 (successively along a wall, a gate and a wall)
269° 59′	0.1
356° 14′	0.1

to meet a fence, thence along successive lines of fence of bearings and distances as under:

Bearing	Distance in metres
267° 47′	1.7
353° 59′	18.8
351° 32′	21.1

to meet a wall, thence along successive lines following the wall of bearings and distances as under:

Bearing	Distance in metres	
258° 14′	0.2	
348° 14′	6.5	

to meet a gate, thence along a line following the gate on an approximate bearing of 347° 56′ and for a distance of approximately 10.7 metres to meet a wall, thence along successive lines

First column	Second column
The Authority	Protected Place

following the wall of bearings and distances as under:

Bearing	Distance in metres
347° 03′	12.8
31° 31′	10.3
83° 51′	2.5
173° 51′	0.1

to meet a fence, thence along successive lines of fence of bearings and distances as under:

Bearing	Distance in metres
83° 36′	33.3
166° 25′	0.6
78° 31′	15.3
351° 01′	0.7
72° 56′	36.5
80° 58′	13.0
82° 46′	15.4

to the point of commencement.

The boundaries of "SINGAPORE ELECTRONIC & ENGINEERING (PRIVATE) LIMITED PREMISES" are more particularly delineated and edged pink on survey Plan No. 20009 filed in the office of the Chief Surveyor, Singapore.

First column

Second column

(8) [Deleted by S 399/2017 wef 19/07/2017]

First column

Second column

The Authority

Protected Place

(9) S 525/91 [29.11.91]

Senior Terminals Security Manager, PSA Corporation Limited 1. [Deleted by S 585/2018 wef 26/09/2018]

Director (Corporate Development), PSA Corporation Limited 2. [Deleted by S 620/2009 wef 15/12/2009]

Senior Terminals Security Manager, PSA Corporation Limited 3. SEMBAWANG WHARVES.

All that area occupied by "SEMBAWANG WHARVES" containing an area of approximately 312,500 square metres and bounded by Fiji Road, Jamaica Road, Sembawang Shipyard, H M Dockyard, Stores Road, Stores Basin, Sembawang Park and Deptford Road.

The boundary commences at the westernmost corner of the aforesaid "SEMBAWANG WHARVES" which point bears the coordinates North 49,342.274 metres and East 27,216.569 metres of the Singapore Land Authority SVY 21 Datum and runs approximately as follows:

Northing	Easting
49,342.274	27,216.569
49,383.623	27,239.331
49,386.861	27,240.369
49,406.042	27,251.743
49,408.954	27,256.526
49,439.994	27,314.658
49,470.282	27,370.933
49,478.734	27,386.622

First column	Second	column
The Authority	Protecte	ed Place
	49,485.217	27,398.838
	49,490.240	27,408.064
	49,489.903	27,407.978
	49,486.849	27,412.203
	49,495.094	27,426.829
	49,506.771	27,447.666
	49,522.803	27,476.531
	49,558.642	27,542.619
	49,584.126	27,589.381
	49,563.317	27,625.639
	49,545.591	27,656.885
	49,524.579	27,693.334
	49,512.606	27,714.162
	49,506.148	27,720.383
	49,498.448	27,723.726
	49,490.251	27,723.287
	49,367.320	27,654.402
	49,327.834	27,633.993
	49,324.491	27,634.413
	49,324.480	27,634.615
	49,321.503	27,639.675
	49,319.456	27,642.940
	49,318.621	27,644.951
	49,306.532	27,666.063
	49,309.041	27,667.707
	49,362.714	27,698.153
	49,352.393	27,716.567

	THE SCHEDULE commuca	
First column	Second colu	nn
The Authority	Protected Pla	ice
	49,345.243	27,729.151
	49,337.805	27,742.036
	49,336.487	27,741.436
	49,335.211	27,742.644
	49,332.835	27,746.785
	49,335.447	27,748.622
	49,328.286	27,761.364
	49,323.858	27,769.138
	49,299.424	27,811.861
	49,298.193	27,814.483
	49,298.921	27,816.904
	49,294.152	27,826.134
	49,418.344	27,896.971
	49,436.914	27,907.607
	49,432.845	27,915.070
	49,428.228	27,923.827
	49,409.221	27,957.193
	49,402.618	27,953.432
	49,397.173	27,962.990
	49,403.777	27,966.751
	49,394.125	27,983.695
	49,331.379	27,947.978
	49,310.869	27,936.303
	49,270.023	27,913.052
	49,144.539	27,840.798
	49,135.868	27,855.999
	49,120.928	27,847.477

First column	Second colum	nn
The Authority	Protected Place	
	49,060.531	27,953.363
	49,204.882	28,035.533
	49,490.843	28,198.423
	49,523.064	28,216.814
	49,523.813	28,217.620
	49,524.347	28,218.694
	49,534.917	28,277.248
	49,532.348	28,277.649
	49,531.656	28,282.298
	49,531.189	28,292.387
	49,530.623	28,302.471
	49,528,379	28,312.319
	49,526.356	28,322.520
	49,524.826	28,332.200
	49,524.009	28,341.565
	49,512.554	28,332.037
	49,505.888	28,331.358
	49,502.035	28,329.033
	49,494.968	28,331.228
	49,464.222	28,319.241
	49,459.292	28,316.802
	49,456.660	28,316.198
	49,443.757	28,311.595
	49,411.690	28,318.489
	49,391.358	28,325.782
	49,320.824	28,294.648
	49,287.256	28,262.325

	THE SCHEDULE communica	
First column	Second colum	nn
The Authority	Protected Pla	ice
	49,216.070	28,194.101
	49,206.827	28,190.555
	49,190.406	28,184.503
	49,170.057	28,176.685
	49,119.571	28,157.523
	49,039.203	28,127.767
	49,038.474	28,125.064
	49,034.967	28,121.225
	49,019.994	28,114.291
	48,997.663	28,103.972
	48,986.153	28,096.359
	48,946.197	28,086.729
	48,891.087	28,037.195
	48,890.310	28,015.309
	48,890.263	28,012.609
	48,918.562	27,977.621
	48,958.734	27,896.637
	48,959.885	27,894.195
	48,960.848	27,891.672
	48,968.830	27,868.403
	49,031.306	27,761.988
	49,089.903	27,718.284
	49,093.244	27,712.477
	49,065.978	27,696.904
	49,078.106	27,676.425
	49,094.024	27,685.852
	49,101.529	27,688.623

	THE SCHEDOLE communica	
First column	Second colu	mn
The Authority	Protected Pl	ace
	49,107.770	27,687.208
	49,125.633	27,656.414
	49,127.151	27,654.182
	49,130.745	27,650.018
	49,132.107	27,647.687
	49,132.977	27,645.131
	49,133.531	27,642.488
	49,144.421	27,623.487
	49,151.382	27,611.341
	49,146.732	27,605.203
	49,114.757	27,587.394
	49,116.313	27,585.187
	49,154.850	27,517.487
	49,180.186	27,473.456
	49,191.550	27,463.665
	49,195.567	27,459.344
	49,200.601	27,451.763
	49,203.512	27,443.565
	49,207.536	27,431.836
	49,214.886	27,419.105
	49,236.372	27,382.089
	49,258.798	27,374.738
	49,299.275	27,306.430
	49,318.316	27,273.429
	49,332.545	27,235.404

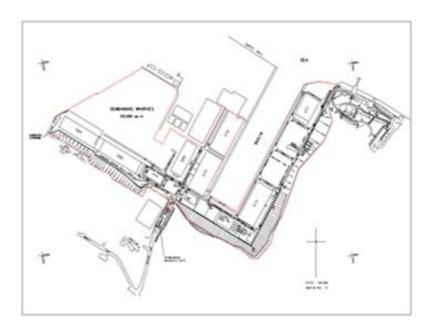
to the point of commencement and are delineated in the Plan set out below.

First column

Second column

The Authority

Protected Place



Senior Terminals Security Manager, PSA Corporation Limited

4. BRANI TERMINAL.

All that area occupied by "BRANI TERMINAL" containing an area of approximately 861,550 square metres and bounded by Keppel Channel and Selat Sengkir.

The boundary commences at the north-westernmost corner of the aforesaid "BRANI TERMINAL" which point's co-ordinates are North 27,282.754 metres and East 26,954.037 metres of the Singapore Land Authority SVY 21 Datum and runs approximately as follows:

Northing	Easting
27,282.671	26,974.813
27,143.905	26,971.892
27 098 134	26 973 362

First column	Second colun	ın
The Authority Protected Place		
	27,054.962	26,979.408
	27,004.854	26,992.499
	26,965.480	27,007.922
	27,346.614	27,676.713
	27,348.670	27,684.214
	27,372.258	28,306.732
	27,367.908	28,318.637
	26,715.732	29,018.546
	26,711.540	29,018.687
	26,703.631	29,011.312
	26,568.339	28,738.715
	26,625.258	28,716.742
	26,640.101	28,711.007
	26,649.390	28,700.920
	26,510.506	28,410.419
	26,510.031	28,409.534
	26,684.759	28,222.272
	26,734.009	28,268.294
	26,843.412	28,150.950
	26,858.152	28,152.300
	26,879.854	28,152.007
	26,906.040	28,092.816
	26,918.169	28,079.219
	26,980.779	28,032.001
	27,001.006	28,014.544
	27,003.125	28,012.535
	27,005.077	28,010.363

First column	Second	column
The Authority	Protecte	ed Place
	27,006.413	28,007.876
	27,007.614	28,005.101
	27,009.514	27,999.595
	27,010.299	27,996.778
	27,012.020	27,987.919
	27,012.625	27,984.956
	27,015.805	27,979.841
	27,017.559	27,977.380
	27,019.459	27,975.031
	27,021.509	27,972.952
	27,023.786	27,971.127
	27,028.521	27,967.577
	27,030.889	27,966.053
	27,035.134	27,963.379
	27,047.805	27,955.510
	27,060.791	27,947.970
	27,071.501	27,942.308
	27,087.484	27,933.997
	27,098.340	27,928.621
	27,114.201	27,920.078
	27,138.605	27,903.120
	27,159.632	27,882.831
	27,192.922	27,838.645
	27,194.952	27,727.938
	27,208.999	27,709.952
	27,195.263	27,699.415
	27,170.613	27,681.265

	THE SCHEDOLE commuca	
First column	Second colu	nn
The Authority	Protected Pla	ice
	27,172.023	27,679.296
	27,168.680	27,676.734
	27,167.810	27,673.945
	27,155.978	27,662.569
	27,161.009	27,652.201
	27,161.403	27,649.708
	27,147.469	27,642.903
	27,135.424	27,627.167
	27,118.144	27,632.846
	27,112.386	27,633.479
	27,109.451	27,631.953
	27,059.091	27,639.291
	26,985.829	27,648.927
	26,947.180	27,654.087
	26,947.299	27,656.260
	26,927.086	27,658.074
	26,916.067	27,662.260
	26,920.548	27,673.584
	26,920.189	27,683.253
	26,914.099	27,685.491
	26,913.937	27,687.058
	26,913.491	27,688.569
	26,912.139	27,691.221
	26,910.730	27,693.843
	26,909.217	27,696.407
	26,906.532	27,700.359
	26,903.935	27,703.505

First column	Secon	d column
The Authority	Protected Place	
	26,899.559	27,707.726
	26,841.036	27,749.978
	26,786.606	27,744.569
	26,784.233	27,751.868
	26,782.890	27,751.460
	26,783.129	27,750.671
	26,778.261	27,749.137
	26,778.041	27,749.881
	26,764.045	27,745.374
	26,764.829	27,742.870
	26,763.810	27,740.898
	26,761.233	27,740.080
	26,766.284	27,724.136
	26,753.655	27,719.951
	26,751.593	27,720.684
	26,749.897	27,720.069
	26,627.574	27,676.337
	26,666.293	27,575.810
	26,594.677	27,548.619
	26,593.337	27,548.991
	26,576.685	27,542.690
	26,599.144	27,484.123
	26,616.362	27,490.598
	26,624.662	27,488.309
	26,631.078	27,481.968
	26,636.879	27,472.832
	26,636.573	27,470.327

First column	Second colum	nn
The Authority	Protected Pla	
·	26,631.044	27,467.291
	26,642.331	27,446.767
	26,647.921	27,449.867
	26,648.975	27,448.635
	26,653.155	27,440.078
	26,660.638	27,421.505
	26,670.114	27,393.015
	26,685.407	27,356.027
	26,691.076	27,336.822
	26,696.656	27,317.590
	26,701.472	27,298.462
	26,704.458	27,278.560
	26,707.946	27,258.842
	26,712.614	27,239.369
	26,714.657	27,229.759
	26,740.345	27,188.240
	26,760.431	27,158.096
	26,782.017	27,129.633
	26,808.932	27,097.493
	26,836.945	27,068.912
	26,858.297	27,049.555
	26,883.156	27,030.838
	26,923.059	27,005.782
	26,955.682	26,989.603
	26,998.826	26,971.958
	27,049.137	26,959.172
	27,097.206	26,952.664

First column

Second column

The Authority

Protected Place

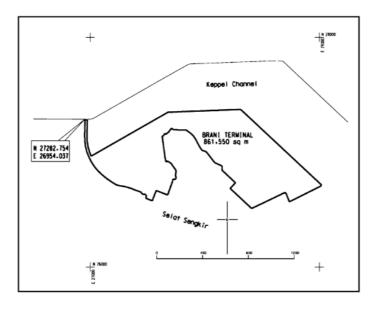
27,144.382

26,951.034

27,282.754

26,954.037

to the point of commencement and are delineated in the Plan set out below.



Senior Terminals Security Manager, PSA Corporation Limited

5. PSA Corporation Limited (KEPPEL DISTRIPARK).

All that area occupied by "PSA Corporation Limited (KEPPEL DISTRIPARK) — PROTECTED PLACE" containing an area of approximately 170, 769 square metres and bounded by Keppel Road, Kampong Bahru Road and Ayer Rajah Expressway.

The boundary commences at the northern-most corner of the aforesaid "PSA Corporation Limited (KEPPEL DISTRIPARK) — PROTECTED PLACE" which point's adopted co-ordinates are North 28,573.4 metres and East 27,517.9 metres. The point of commencement is

First column	Second column
The Authority	Protected Place

1,426.6 metres south and 2,482.1 metres west of the Survey Department origin (30,000 metres North, 30,000 metres East) of co-ordinates and runs approximately as under:

The second of th	
Bearing.	Distance in metres.
133° 02′	15.0
133° 36′	255.0
133° 55′	50.0
134° 01′	58.8
180° 34′	5.5
196° 38′	10.9
220° 05′	18.9
218° 40′	22.5
227° 17′	73.6
227° 16′	160.3
227° 28′	78.6
228° 33′	220.0
228° 35′	136.7
316° 11′	49.3
331° 42′	23.3
344° 43′	85.1
356° 16′	63.5
09° 35′	58.5
348° 23′	23.8
299° 04′	20.2
339° 49′	7.3
65° 31′	33.9
62° 39′	27.7

First column		Second column
The Authority		Protected Place
	65° 53′	33.1
	55° 38′	11.1
	48° 36′	11.3
	43° 23′	27.8
	49° 03′	54.5
	49° 31′	17.7
	78° 01′	10.9
	104° 15′	16.7
	123° 37′	13.0
	137° 27′	103.4
	47° 14′	81.7
	317° 19′	108.3
	337° 02′	9.6
	354° 16′	11.9
	22° 00′	9.9
	48° 23′	61.0
	43° 46′	12.1
	37° 45′	11.1
	47° 07′	7.8
	21° 46′	32.1
	357° 57′	31.8
	353° 40′	24.3
	335° 06′	28.4
	343° 23′	35.3
	343° 28′	8.2
	01° 04′	12.9
	25° 23′	13.5

First column

Second column

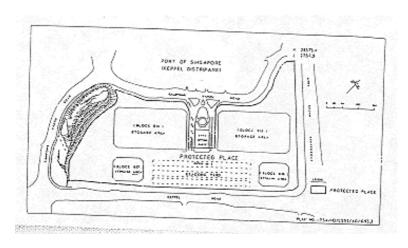
The Authority

Protected Place

41° 49′

19.9

to the point of commencement and are delineated in the Plan set out hereunder.



Senior Terminals Security Manager, PSA Corporation Limited 6. [Deleted by S 295/2017 wef 09/06/2017]

Senior Terminal Security and Safety Manager,

7. [Deleted by s 620/2009, wef 15/12/2009]

PSA Corporation Limited

[S 585/2018 wef 26/09/2018] [S 295/2017 wef 09/06/2017] [S 486/2014 wef 24/07/2014] [S 61/2012 wef 13/02/2012] [S 506/93 wef 17/12/1993] [S 40/1998 wef 23/01/1998] [S 591/2009 wef 01/12/2009] [S 552/2011 wef 29/09/2011]

First column
The Authority
Protected Place

(10) S 580/91 [27.12.91] SHELL INSTALLATION AT PANDAN ROAD.

Marketing Director,
Shell Companies
(Pte.) Ltd.

All those areas comprised in PRIVATE LOT A10269 and PRIVATE LOT A10270 (also known as part of Government survey Lot 4789 Mukim No. 5 Pandan) containing areas of about 10,438.8 square metres and 51,707 square metres, respectively, and bounded approximately as follows:

Private Lot A10269

Commencing at a point which is 31,087.5 metres North and 18,286.8 metres North and 18,286.8 metres East of the Survey Department origin of coordinates (N. 30,000m, E. 30,000m) the boundaries run along successive lines of bearings and distances as under:

Bearing	Distance in metres
15° 07′ 30″	213.786
285° 08′ 30″	48.020
195° 09′ 00″	214.992

and bounded at the shoreline by rubble wall along successive lines of bearings and distances as under:

Bearing	Distance in metres
109° 53′ 21″	16.587
119° 24′ 03″	14.438
105° 52′ 16″	8.508
57° 45′ 44″	8.552
106° 06′ 34″	3.285

to the point of commencement.

First	column
The A	uthority

Second column
Protected Place

Private Lot A10270

Commencing at a point which is 31,119.9 metres North and 18,172.7 metres East of the Survey Department origin of co-ordinates (N. 30,000m E. 30,000m) the boundaries run along successive lines of bearings and distances as under:

Bearing	Distance in metres
15° 09′ 00″	101.219
105° 09′ 00″	43.5
15° 09′ 00″	113.0
285° 09′ 00″	15.208
236° 09′ 00″	9.29
285° 08′ 40″	24.384
15° 07′ 12″	36.545
18° 41′ 18″	111.696
272° 57′ 10″	110.197
262° 22′ 10″	11.87

and bounded at the shoreline by rubble wall along successive lines of bearings and distances as under:

211° 33′ 23″	28.230
204° 59′ 52″	29.610
205° 13′ 08″	117.393
220° 58′ 58″	45.554
188° 08′ 36″	44.442
163° 56′ 27″	31.635
141° 06′ 13″	30.691
134° 55′ 48″	16.281
122° 47′ 37″	30.918

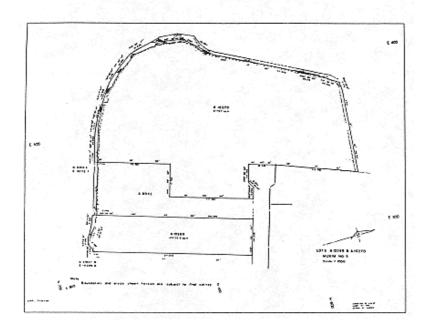
THE SCHEDULE — continued

First column		Second column
The Authority		Protected Place
	120° 55′ 01″	22.416
	113° 05′ 48″	17.243
	106° 01′ 23″	20.860
	102° 09′ 13″	17.634

to the point of commencement.

The boundaries of "SHELL INSTALLATION AT PANDAN ROAD" are more particularly delineated in the Plan set out hereunder.

SHELL INSTALLATION AT PANDAN ROAD



First column
The Authority
Protected Place

(11) S 31/92 [17.1.92] PUBLIC UTILITIES BOARD GAS TURBINE President and Chief GENERATING PLANT AT SENOKO POWER Executive Officer of STATION.

First column

Second column

Senoko Energy Pte. Ltd.

All that area comprised in land Lot 1985, Mukim 13 (Sembawang) at Senoko Road, surrounded by a fencing containing an area of about 23,016.0 square metres and bounded approximately as follows:

Commencing at the south-western corner of the chain link fence which point is 49,699.619 metres North and 24,377.873 metres East of the Survey Department origin of co-ordinates 30,000 metres North, 30,000 metres East, the boundaries run along successive lines of fences of bearings and distances as under:

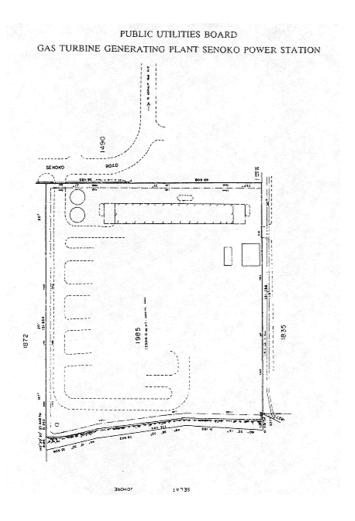
Distance in metres
151.766
3.229
52.057
59.920
23.434
11.051
15.263
151.834
56.499
88.808

to the point of commencement.

The boundaries of the "PUBLIC UTILITIES BOARD GAS TURBINE GENERATING PLANT at Senoko Power Station" are more particularly delineated in the Plan set out hereunder.

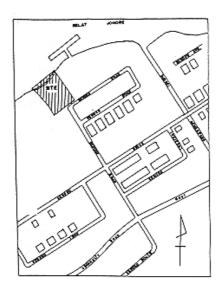
First column

Second column



First column

Second column



Location Plan Approx Scale 1:10,000 Geotex Surveyors Ptc. Ltd. 1 Goldbill Plaza #03-29, Podium Block Singapore 11:30 Tel: 2537422 (2 lines) Fax: 2531700

Job Title Survey and Preparation of Plans and Descriptions for Gazetting of Gas Turbine Plant Site at Senoko Mukim No. 13 Name: Sembawang Seale = 1:500 Co-ordinates of Origin: N. 30,000 m E. 30,000 m

- es: Horizontal datum adopted from Government Cadastral Plan All grid values, dimensions and levels shown are in metres Date of survey:— October 1991. H.W.M. = High Water Mark

[S 490/2014 wef 25/07/2014]

First column Second column The Authority Protected Place

(12) S 71/92 [28.2.92] MANDAI RANGE

Assistant Chief of General Staff (Training).

> All that area comprised in State Land being part of Lot 60-15 and part of Lot 60-20, MUKIM NO.

First column

Second column

14 (MANDAI) occupied by "MANDAI RANGE" containing an area of about 84,248 square metres and bounded approximately as follows:

Commencing at the northern-most gate post of the aforesaid "MANDAI RANGE" which point is 42,771.1 metres North and 21,931.7 metres East of the Survey Department origin of co-ordinates (30,000 metres North and 30,000 metres East), the boundaries run along successive lines of bearings and distances as under:

Bearing	Distance in metres
5° 05′	2.2
91° 46′	7.2
19° 33′	2.0
97° 39′	2.7
90° 01′	149.1
84° 12′	16.9
89° 41′	29.8
104° 29′	10.3
130° 05′	6.0
157° 11′	6.2
178° 53′	43.2
180° 44′	83.8
173° 48′	47.2
164° 46′	12.0
182° 31′	8.9
190° 14′	8.9
210° 41′	8.7
222° 11′	3.0
225° 52′	5.9

	THE SCHEDULE	commuca
First column		Second column
	240° 46′	9.1
	248° 03′	3.0
	250° 59′	3.2
	260° 25′	8.8
	268° 54′	28.1
	268° 57′	30.0
	176° 12′	34.8
	184° 15′	17.8
	186° 02′	47.8
	178° 07′	14.9
	168° 27′	8.9
	153° 39′	9.1
	157° 11′	2.9
	163° 42′	3.0
	166° 30′	6.0
	184° 52′	24.1
	191° 43′	2.9
	196° 06′	3.0
	200° 14′	3.1
	204° 53′	2.9
	213° 24′	5.9
	222° 57′	6.0
	232° 02′	6.1
	240° 18′	6.0
	248° 18′	6.0
	261° 19′	9.1
	269° 55′	98.9
	273° 33′	9.0

First column	Sec	cond column
	285° 47′	6.0
	291° 19′	6.0
	300° 37′	3.1
	307° 36′	5.9
	322° 39′	9.0
	338° 25′	8.9
	357° 14′	6.0
	19° 13′	20.5
	14° 12′	23.8
	79° 52′	4.4
	0° 49′	206.3
	63° 33′	5.1
	62° 34′	4.6 (across a drain)
	334° 11′	8.9
	346° 27′	5.9
	355° 02′	3.0
	0° 47′	6.0
	4° 40′	47.1
	20° 11′	32.9
	12° 41′	31.5
	284° 53′	11.4
	294° 05′	6.1
	5° 05′	4.1
	5° 05′	6.4 (along a gate)

to the point of commencement.

The boundaries of "MANDAI RANGE" are more particularly delineated and edged pink on Survey Plan No. LE/91/59 GAZETTE filed in the

First column

Second column

office of the Director, Lands and Estates Organisation, Ministry of Defence, Singapore.

First column

Second column

The Authority

Protected Place

(13) S 80/92 [6.3.92] TUAS NAVAL BASE Officer

Commanding, Tuas

Naval Base.

All that area comprised in part of State Land Lots 46-4, 46-5, 46-7, 46-8, 54-1, 54-3, 838, State Land Lot 46-6, part of reclaimed land Lot 987 and part of the sea, Mukim No. 7 (TUAS), containing an area of about 774,092 square metres and bounded approximately as follows:

Commencing at the northern-most corner of the boundary of the aforesaid "TUAS NAVAL BASE" which point is 31,423.2 metres North and 8,496.8 metres East of the Survey Department origin of coordinates (30,000 metres North and 30,000 metres East), the boundaries run along successive lines of bearings and distances as under:

Bearing	Distance in metres
133° 23′	15.3
125° 55′	116.7
141° 19′	267.1
155° 29′	39.6
156° 27′	128.5
150° 53′	23.8
139° 44′	24.0
128° 35′	24.0
117° 28′	21.9
110° 44′	29.4

First column		Second column
The Authority		Protected Place
	108° 25′	27.3
	106° 06′	27.3
	103° 46′	27.3
	101° 26′	27.2
	99° 06′	27.4
	92° 27′	23.3
	88° 08′	23.2
	83° 48′	23.2
	79° 30′	23.2
	75° 12′	23.2
	70° 53′	23.2
	66° 34′	23.2
	62° 16′	23.2
	57° 41′	18.5
	52° 42′	18.5
	47° 51′	12.4
	140° 28′	347.2
	230° 28′	5.0
	140° 28′	134.0
	230° 28′	331.4
	230° 28′	19.9
	239° 31′	537.1 (across the sea)
	190° 07′	177.0 (across the sea)
	319° 41′	726.7 (across the sea)
	354° 47′	225.4 (across the sea)
	50° 26′	301.0 (across the sea)
	50° 26′	60.9

First column		Second column
The Authority		Protected Place
	50° 26′	228.3
	336° 25′	40.2
	335° 27′	36.8
	321° 18′	261.6
	305° 54′	114.6
	313° 25′	17.3
	43° 23′	21.6

to the point of commencement.

The boundaries of "TUAS NAVAL BASE" are more particularly delineated and edged pink on Survey Print No. LE/91/60 GAZETTE filed in the office of the Director, Lands and Estates Organisation, Ministry of Defence, Singapore.

First column

The Authority

Protected Place

(14) S 105/92 [20.3.92] TUAS JETTY Singapore Technologies Logistics Pte. Ltd.

All that area comprised in part of Lot 1502, Mukim No. 7 (TUAS) part of foreshore and part of seabed to the south-west of the mainland occupied by "TUAS JETTY" containing an area of about 1.60 hectares and bounded approximately as follows:

Commencing at the northern-most corner of the perimeter fence of the aforesaid "TUAS JETTY" which point's co-ordinates are 30,416.2 metres North and 4,204.5 metres East of the Survey Department origin of co-ordinates (30,000 metres North and 30,000 metres East), the boundaries run along successive lines of bearings and distances as under:

	THE SCHEDULE	commuca
First column		Second column
The Authority		Protected Place
	Bearing	Distance in metres
	149° 23′	52.0 (along chain link fence and gates)
	239° 20′	52.1 (along chain link fence)
	328° 22′	10.8 (along chain link fence)
	229° 24′	48.0 (about one metre offset from slipway)
	319° 04′	9.0 (along slipway)
	49° 28′	50.1 (about one metre offset from slipway)
	239° 23′	854.8 (about one metre offset from jetty)
	202° 39′	13.5 (about one metre offset from jetty)
	157° 29′	50.6 (about one metre offset from jetty)
	247° 31′	18.0 (about one metre offset from jetty)
	337° 29′	132.0 (about 2 metres offset from jetty)
	67° 39′	18.0 (about one metre offset from jetty)
	157° 28′	50.6 (about one metre offset from jetty)
	111° 58′	13.2 (about one metre offset from jetty)
	59° 23′	852.5 (about one metre offset from jetty)
	330° 39′	20.0 (along chain link fence)

First column		Second co	olumn		
The Authority		Protected	Place		
	59° 24′	52.1	(along	chain	link

to the point of commencement.

The boundaries of "TUAS JETTY" are more particularly delineated and edged pink on Survey Plan No. LE/92/1/GAZETTE filed in the office of the Director, Lands and Estates Organisation, Ministry of Defence, Singapore.

fence)

First column	Second column
The Authority	Protected Place

(15) S 144/92 [27.3.92] Commander, HQ 2 PDF Command. NEE SOON WAREHOUSE

All that area comprised in part of State Land Lots 15, 17 and part of State Reserve (Old Sembawang Road), Mukim No. 19 (NORTH SELETAR) occupied by "NEE SOON WAREHOUSE" containing an area of about 7,406 square metres and bounded approximately as follows:

Commencing at the southern-most corner of the perimeter fence of the aforesaid "NEE SOON WAREHOUSE" which point is 43,516.7 metres North and 26,683.2 metres East of the Survey Department origin of co-ordinates (30,000 metres North and 30,000 metres East), the boundaries run along successive lines of fence of bearings and distances as under:

Bearing	Distance in metres
276° 49′	25.0
296° 13′	39.9
330° 17′	4.2
26° 05′	36.8

First column		Second column
The Authority		Protected Place
	19° 18′	23.8
	21° 16′	31.4
	44° 14′	18.1
	116° 06′	60.4
	207° 03′	6.0
	196° 16′	38.1
	205° 59′	32.0
	207° 26′	1.4 (across gate)
	206° 11′	12.2 (across gate)
	206° 14′	13.9

to the point of commencement.

The boundaries of "NEE SOON WAREHOUSE" are more particularly delineated and edged pink on Survey Plan No. LE/92/3/GAZETTE filed in the office of the Director, Lands and Estates Organisation, Ministry of Defence, Singapore.

First column

Second column

The Authority

Protected Place

(16) S 146/92 [27.3.92] S 212/92 The Director, Electricity Department, Public Utilities Board.

(16) S 146/92 [27.3.92] PUBLIC UTILITIES BOARD 230/66/22/6.6 KV S 212/92 The Director, SUBSTATION AT KAMPONG JAVA ROAD.

All that area comprised in part of Lot 801 TS No. 28 occupied by "PUB 230/66/22/6.6 KV SUBSTATION" containing an area of about 11,005 square metres and bounded approximately as follows:

Commencing at a point on the northernmost corner of the perimeter fence of the aforesaid "PUB SUBSTATION", which point is 32,866.4 metres North and 29,286.6 metres East of the Survey Department origin of co-ordinates (30,000 metres North, 30,000 metres East), the boundaries

First column	Second column
The Authority	Protected Place

run along successive lines of fence of bearings and distances as under:

ce in metres
ong a gate)

to a point where it meets a wall, thence along successive lines which follow a series of walls, gates and fence of bearings and distances as under:

Bearing	Distance in metres
82° 45′	4.7 (along a wall)
83° 06′	9.0 (along a gate)
83° 11′	4.7 (along a wall)

First column		Second column
The Authority		Protected Place
	83° 15′	15.4 (along a fence)
	82° 05′	4.7 (along a wall)
	82° 55′	8.3 (along a gate)
	83° 03′	4.7 (along a wall)
	84° 16′	3.8 (along a fence)

to the point of commencement.

The boundaries of the "PUB 230/66/22/6.6 KV SUBSTATION" are more particularly delineated and edged pink on Survey Plan No. 30017 filed in the office of the Chief Surveyor, Singapore.

First column

The Authority

Protected Place

(17) S 351/92 The TOPPAN LEEFUNG PTE. LTD. UBI PLANT, 97
President and Chief UBI AVENUE 4, SINGAPORE 408754
Executive Officer,
Toppan Leefung Pte.
Ltd.

All that area comprised in part of Lot 3134 Pt, Mukim 23, Paya Lebar, occupied by Toppan Leefung Pte. Ltd. and Toppan Security Printing Pte. Ltd. containing an area of approximately 5,501.7 square metres and bounded approximately as follows:

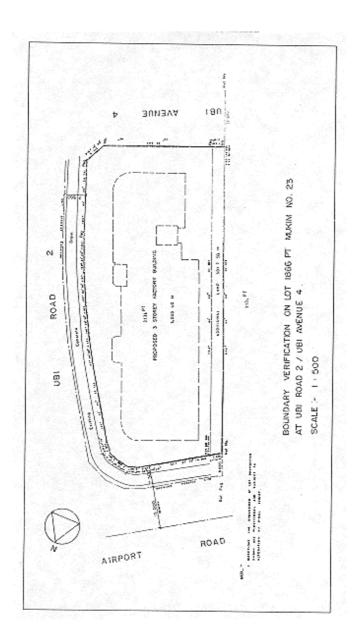
Commencing at a point on the southern corner of the perimeter fence of the aforesaid Toppan Leefung Pte. Ltd. and Toppan Security Printing Pte. Ltd., which is approximately 35,149.244 metres North and 34,761.004 metres East of the Survey Department origin of co-ordinates, the boundary runs along a fence on a bearing of 66° 44′ 44″ for a distance of 43.784 metres (partly across the main entrance gate), thence along

successive lines of fences of bearings and distances as under:

Bearing	Distance in metres
25° 12′ 30″	8.712
338° 05′ 30″	28.701
336° 34′ 20″	11.921
333° 32′ 00″	11.921
330° 30′ 20″	11.923
327° 28′ 00″	11.922
325° 56′ 20″	26.724
317° 37′ 10″	3.946
292° 34′ 50″	3.991
270° 13′ 50″	3.988
246° 19′ 40″	3.987
236° 43′ 20″	6.841
237° 07′ 40″	19.366
237° 51′ 14″	4.555
156° 44′ 40″	111.125

to the point of commencement.

The boundaries of Toppan Leefung Pte. Ltd. and Toppan Security Printing Pte. Ltd. are more particularly delineated in the Plan set out hereunder.



[S 637/2015 wef 04/11/2015]

PULAU TEKONG M203 RANGE

First column
The Authority
Second column
Protected Place

(18) S 505/92 [11.12.92] Assistant Chief of General Staff (Training).

All that area comprised in parts of State Land Lots 482, 49, 503, 533, 545, 298, part of foreshore, part of seabed, part of Sungei Seminei and part of State Reserve, Mukim No. 33 (PULAU TEKONG) occupied by "PULAU TEKONG M203 RANGE" containing an area of about 168,078 square metres

and bounded approximately as follows:

Commencing at a point on the northern-most corner of the boundary of the aforesaid "PULAU TEKONG M203 RANGE" which point is 42,884.0 metres North and 50,435.6 metres East of the Survey Department origin of co-ordinates (30,000 metres North and 30,000 metres East), the boundaries run along successive lines of bearings and distances as under:

Bearing	Distance in metres
109° 15′	170.0 (partly across Sungei Seminei)
176° 53′	17.7 (to meet the northern edge of cattle fence)
176° 53′	39.3 (along cattle fence)
175° 21′	50.4 (along cattle fence)
167° 22′	22.9 (along cattle fence)
162° 29′	27.7 (along cattle fence)
158° 34′	25.1 (along cattle fence)
143° 50′	32.0 (along cattle fence)
183° 58′	12.7 (along cattle fence)
200° 13′	14.9 (along cattle fence)
189° 49′	85.2 (along cattle fence)

First column		Second column
The Authority		Protected Place
	189° 49′	277.5 (partly across the sea)
	295° 43′	410.0 (across the sea)
	26° 02′	520.0 (partly across the sea)
	to the point of commencement	

to the point of commencement.

The boundaries of "PULAU TEKONG M203 RANGE" are more particularly delineated and edged pink on Survey Plan No. LE/92/16 GAZETTE filed in the office of the Director, Lands and Estates Organisation, Ministry of Defence, Singapore.

[S 506/93 wef 17/12/1993] [S 458/96 wef 01/01/1995]

LEGISLATIVE HISTORY

PROTECTED PLACES (CONSOLIDATION) ORDER (CHAPTER 256, O 4)

This Legislative History is provided for the convenience of users of the Protected Places (Consolidation) Order. It is not part of this Order.

1. G. N. No. S 319/1991 — Protected Places (Consolidation) Order 1991

Date of commencement : Date not available

2. G. N. No. S 366/1993 — Protected Places (Consolidation) (Amendment No. 3) Order 1993

Date of commencement : 10 September 1993

3. G. N. No. S 506/1993 — Protected Places (Consolidation) (Amendment No. 4) Order 1993

Date of commencement : 17 December 1993

4. 1993 Revised Edition — Protected Places (Consolidation) Order

Date of operation : 1 April 1993

5. G. N. No. S 458/1996 — Protected Places (Consolidation) (Amendment)
Order 1996

Date of commencement : 1 January 1995

6. G. N. No. S 40/1998 — Protected Places (Consolidation) (Amendment)
Order 1998

Date of commencement : 23 January 1998

7. G. N. No. S 418/2000 — Protected Places (Consolidation) (Amendment)
Order 2000

Date of commencement : 20 September 2000

8. G. N. No. S 75/2005 — Protected Places (Consolidation) (Amendment)
Order 2005

Date of commencement : 15 February 2005

9. G. N. No. S 344/2005 — Protected Places (Consolidation) (Amendment No. 2) Order 2005

Date of commencement : 3 June 2005

10. G. N. No. S 298/2006 — Protected Places (Consolidation) (Amendment) Order 2006

Date of commencement : 8 June 2006

11. G. N. No. S 124/2008 — Protected Places (No. 2) Order 2008

Date of commencement : 14 March 2008

12. G. N. No. S 591/2009 — Protected Places (Consolidation) (Amendment)
Order 2009

Date of commencement : 1 December 2009

13. G. N. No. S 620/2009 — Protected Places (Consolidation) (Amendment No. 2) Order 2009

Date of commencement : 15 December 2009

14. G. N. No. S 611/2010 — Protected Places (Consolidation) (Amendment)
Order 2010

Date of commencement : 26 October 2010

15. G. N. No. S 552/2011 — Protected Places (Consolidation) (Amendment)
Order 2011

Date of commencement : 29 September 2011

16. G.N. No. S 61/2012 — Protected Places (Consolidation) (Amendment)
Order 2012

Date of commencement : 13 February 2012

17. G.N. No. S 19/2013 — Protected Places (Consolidation) (Amendment) Order 2013

Date of commencement : 16 January 2013

18. G.N. No. S 486/2014 — Protected Places (Consolidation) (Amendment No. 4) Order 2014

Date of commencement : 24 July 2014

19. G.N. No. S 490/2014 — Protected Places (Miscellaneous Amendments)
Order 2014

Date of commencement : 25 July 2014

20. G.N. No. S 637/2015 — Protected Places (Miscellaneous Amendments) (No. 2) Order 2015

Date of commencement : 4 November 2015

21. G.N. No. S 230/2016 — Protected Places (No. 3) Order 2016

Date of commencement : 24 May 2016

22. G.N. No. S 295/2017 — Protected Places (No. 3) Order 2017

Date of commencement : 9 June 2017

23. G.N. No. S 399/2017 — Protected Places (Miscellaneous Amendments)
Order 2017

Date of commencement : 19 July 2017

24. G.N. No. S 585/2018 — Protected Places (No. 9) Order 2018

Date of commencement : 26 September 2018

25. G.N. No. S 789/2019 — Infrastructure Protection (Protected Places) (No. 6) Order 2019

Date of commencement : 1 December 2019

26. G.N. No. S 408/2020 — Infrastructure Protection (Protected Places) (No. 11) Order 2020

Date of commencement : 30 May 2020