PROTECTED AREAS AND PROTECTED PLACES ACT (CHAPTER 256, SECTION 5(1))

PROTECTED PLACES (CONSOLIDATION) ORDER

ARRANGEMENT OF PARAGRAPHS

Paragraph

- 1. Citation
- 2. Protected places, permits and authorised officers The Schedule

Citation

1. This Order may be cited as the Protected Places (Consolidation) Order.

Protected places, permits and authorised officers

2. The premises described in the second column of the Schedule are declared to be protected places for the purposes of the Protected Areas and Protected Places Act, and no person shall be in those premises unless he is in possession of a pass-card or permit issued by the authority specified in the first column of the Schedule or has received the permission of an authorised officer on duty at the premises to enter the premises.

THE SCHEDULE

First column

Second column

The Authority

Protected Place

(1) S 319/91 [26.7.91] The Director.

Electricity

Department, Public

Utilities Board.

(1) Deleted by S 124/2008, wef 14/03/2008.

(2) PUBLIC UTILITIES BOARD 230 KV SUBSTATION AT UPPER JURONG ROAD.

First column
The Authority

Second column
Protected Place

All that area comprised wholly on part of Lot 2271 MK No. 16 occupied by "PUB 230 kv Substation" containing an area of about 15,624.4 square metres and bounded approximately as follows:

Commencing at a point on the south-eastern corner of the perimeter fence of the aforesaid "PUB 230 kv Substation" which point is 34,475.152 metres North and 11,468.205 metres East of the Survey Department origin of co-ordinates, the boundaries run along successive lines of fences of bearings and distances as under:

Bearing	Distance in metres
270° 07′	88.6 (along fence)
347° 42′	4.7 (along fence)
331° 34′	8.9
0° 00′	154.6
90° 25′	1.7
157° 08′	5.0
168° 47′	2.6
178° 00′	5.2
88° 48′	1.0 (at pillar of gate)
89° 33′	7.2 (along pillars of gate)
89° 54′	1.2 (along pillars of side gate)
90° 18′	1.0 (along fence)
2° 25′	7.8
16° 35′	2.7
25° 32′	2.8
87° 50′	56.4

First column The Authority		Second column Protected Place
	150° 13′	3.8
	90° 58′	1.3 (at pillar of side gate)
	90° 45′	1.1
	91° 03′	7.2 (along pillars of main gate)
	91° 06′	1.0 (along fence)
	19° 00′	4.2
	87° 46′	6.6
	180° 02′	170.8

to the point of Commencement.

- (3) Deleted by S 124/2008, wef 14/03/2008.
- (4) PUBLIC UTILITIES BOARD 230 KV SUBSTATION AT WEST ADMIRALTY ROAD.

All that area comprised partly in Lot 1680 and partly in Lot 1681Pt MK No. 13 occupied by "PUB 230/66 KV Substation" containing an area of 6,968.2 square metres and bounded approximately as follows:

Commencing at a point on the south-western corner of the perimeter fence of the aforesaid "PUB Substation" which point is 49,254.244 metres North and 25,466.347 metres East of the Survey Department of origin of co-ordinates, the boundaries run along successive lines of fences of bearings and distances as under:

Bearing	Distance in metres
333° 54′	10.1 (along fence fronting Sembawang)
52° 32′	0.4
334° 00′	32.1

First column	Se	cond column
The Authority	Protected Place	
	333° 31′	12.6
	330° 01′	16.1
	48° 34′	0.5
	329° 41′	18.5
	329° 33′	3.3
	37° 14′	17.7
	64° 13′	26.8 (along fence fronting Admiralty Road West)
	154° 22′	7.4
	62° 56′	0.9
	63° 57′	10.2 (along a gate)
	66° 57′	0.6 (along a fence)
	335° 08′	7.4
	64° 04′	18.1
	154° 22′	41.8
	154° 27′	25.0
	154° 17′	22.5
	63° 35′	0.5
	155° 14′	12.0
	244° 27′	44.4
	244° 38′	25.6

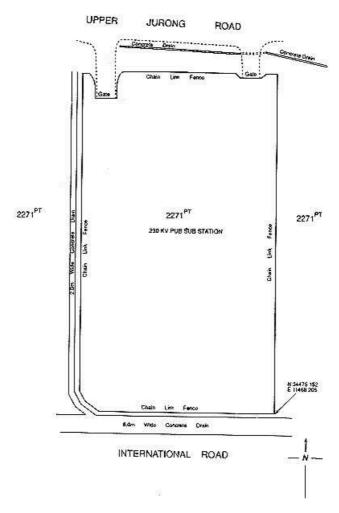
to the point of commencement.

The boundaries of the Public Utilities Board 230 KV Substations at Pasir Panjang Road, Upper Jurong Road, Ubi Avenue 3 and West Admiralty Road are delineated in the Plans set out hereunder.

- (1) Form 1 Deleted by S 124/2008, wef 14/03/2008.
- (2) Public Utilities Board 230 KV Substation at Upper Jurong Road

First column
The Authority

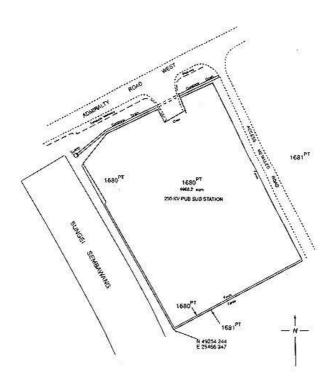
Second column
Protected Place



- (3) Form 3 Deleted by S 124/2008, wef 14/03/2008.
- (4) Public Utilities Board 230 KV Substation at West Admiralty Road

First column The Authority

Second column Protected Place



First column The Authority Second column Protected Place

(2) S 330/91 General & Engineering Limited.

[2.8.91] SINGAPORE SHIPBUILDING Manager, ENGINEERING LIMITED PREMISES, NO. Singapore Shipbuilding 16 BENOI ROAD SINGAPORE 2262.

> All that area comprised wholly in Lot 203 MK No. 7 (TUAS) occupied by the "SINGAPORE **SHIPBUILDING** & **ENGINEERING** LIMITED" containing an of about area 20,224.2 square bounded metres and approximately as follows:

First column
The Authority

Second column
Protected Place

Commencing at the southern-most corner of the perimeter fence of the aforesaid "SINGAPORE SHIPBUILDING & ENGINEERING LIMITED" which point is 31,480.060 metres North and 10,772.082 metres East of the Survey Department origin of co-ordinates, the boundaries run along successive lines of fences of bearings and distances as under:

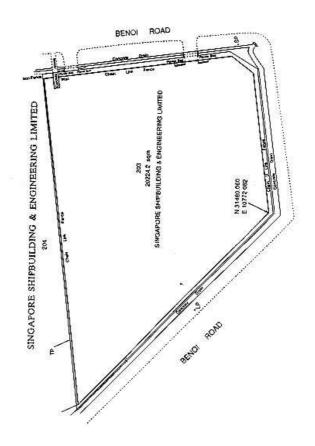
-	
Bearing	Distance in metres
315° 17′	76.6 (along bottom of slope)
315° 15′	87.4 (along bottom of slope)
82° 52′	36.2
49° 12′	0.1
82° 54′	60.8
82° 46′	51.9
82° 44′	53.5
172° 35′	5.3
262° 56′	4.8 (along concrete access)
187° 24′	0.2
173° 03′	2.6 (at bin centre)
157° 52′	0.3
83° 31′	4.4
172° 22′	4.9 (along a wall)
173° 00′	8.0 (across an access road)
172° 53′	4.9 (along a wall)
84° 32′	0.3

First column		Second column
The Authority		Protected Place
	172° 48′	55.1
	265° 47′	0.3
	172° 33′	6.1 (partly along a wall)
	172° 33′	7.7 (across an access)
	172° 46′	6.2 (partly along a wall)
	88° 38′	0.3
	172° 52′	13.8 (along bottom of slope)
	177° 12′	3.6 (along bottom of slope)
	219° 29′	16.2 (along bottom of slope)
	258° 39′	3.6
	262° 52′	45.4
	262° 41′	41.5

to the point of commencement.

The boundaries of "SINGAPORE SHIP-BUILDING & ENGINEERING LIMITED" are delineated in the Plan set out hereunder.

First column The Authority Second column Protected Place



First column The Authority

Second column Protected Place

The Director, Electricity

(3) S 345/91 (1) [8.8.91] (1) PUBLIC UTILITIES BOARD 230/66/22KV SUBSTATION AT KALLANG BASIN.

Department.

All that area comprised wholly in Lots 6541,5241 and 6535 MK No. 24 occupied by "PUB 230/66/22KV substation" containing an area of 17,417.2 bounded square metres and approximately as follows:

First column
The Authority

Second column
Protected Place

Commencing at the southern-west point of the perimeter fence of the aforesaid "PUB substation" which point is 33,514.518 metres North and 32,160.033 metres East of the Survey Department of origin of co-ordinates, the boundaries run along successive lines of fences of bearings and distances as under:

Bearing	Distance in metres
275° 14′	37.6 (along fence beside a concrete drain)
327° 10′	8.5
310° 30′	4.9
327° 14′	26.1
328° 50′	38.0
14° 51′	7.3 (along fence)
57° 49′	28.9 (along fence fronting Kallang Bahru)
54° 32′	0.2
58° 11′	20.3
58° 19′	1.2 (along a side gate)
58° 12′	9.5 (to another side gate)
59° 55′	1.2 (along a side gate)
57° 38′	18.2 (along fence)
59° 32′	2.8
82° 25′	2.8
32° 16′	0.1
58° 08′	3.4 (along a gate)
97° 30′	0.1
57° 16′	14.2 (along a fence)

First column		Second column
The Authority		Protected Place
	7° 06′	0.1
	55° 01′	2.1
	58° 05′	5.3 (along a gate)
	58° 24′	46.8
	110° 12′	11.4
	148° 15′	30.7 (along fence fronting Geylang Bahru)
	148° 30′	36.0
	149° 46′	5.6
	151° 23′	6.1
	152° 54′	18.0 (across a concrete drain)
	238° 02′	58.7
	238° 15′	19.4
	237° 04′	2.5
	238° 26′	44.0
	239° 28′	7.8
	238° 51′	0.2
	255° 59′	2.9 (across a concrete drain)

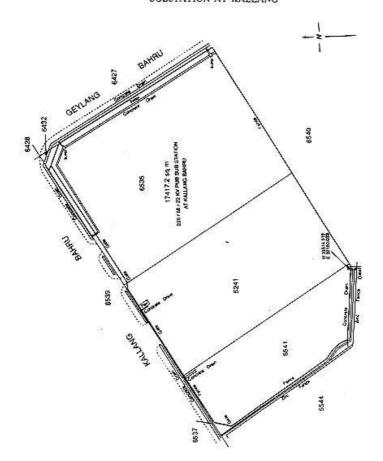
to the point of commencement.

The boundaries of the "PUB 230/66/22KV substation" are more particularly delineated in the Plan set out hereunder.

First column
The Authority

Second column
Protected Place

PUBLIC UTILITIES BOARD SUBSTATION AT KALLANG



The Director, Electricity Department.

(2) PUBLIC UTILITIES BOARD 230/66/22KV SUBSTATION AT AYER RAJAH CRESCENT.

All that area comprised wholly in Lot 1711 MK No. 3 occupied by "PUB 230/66/22KV substation" containing an area of 13,518.6 square metres and bounded approximately as follows:

First column
The Authority

Second column
Protected Place

Commencing at the south-easterly corner of the perimeter fence of the aforesaid "PUB substation" which point is 30,997.930 metres North and 23,042.284 metres East of the Survey Department of origin of co-ordinates, the boundaries run along successive lines of fences of bearings and distances as under:

Bearing	Distance in metres
292° 17′	2.7 (along fence)
293° 40′	0.8 (concrete gate pillar)
20° 31′	0.6
292° 47′	5.9 (along gate)
204° 24′	0.6 (concrete gate pillar)
293° 32′	0.8
305° 21′	5.8 (along fence)
303° 26′	32.5
292° 53′	64.8
342° 04′	2.9
339° 53′	9.8
22° 25′	15.5
22° 55′	1.3 (along small gate)
22° 36′	9.2 (along big gate)
22° 25′	1.2 (along small gate)
23° 28′	0.2 (across concrete gate pillar)
292° 52′	0.1 (along brick wall)
22° 52′	23.0 (along outer face of brick wall fronting Ayer Rajah Crescent)
112° 38′	4.3

First column The Authority		Second column Protected Place
	21° 23′	0.9
	22° 28′	7.3 (along big gate)
	22° 12′	0.8 (across concrete gate pillar)
	22° 32′	1.0 (along small gate)
	292° 41′	4.4 (along outer face of brick wall)
	23° 01′	0.4
	74° 10′	0.1 (along fence)
	22° 55′	31.5
	68° 33′	13.0

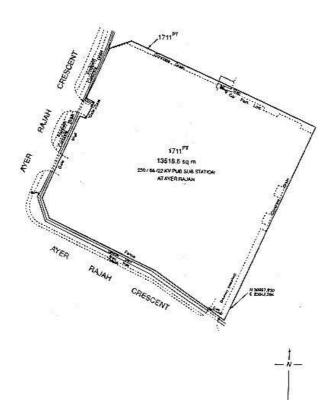
to the point of commencement.

The boundaries of the "PUB 230/66/22KV substation" are more particularly delineated in the Plan set out hereunder.

First column The Authority

Second column Protected Place

PUBLIC UTILITIES BOARD SUBSTATION AT AYER RAJAH CRESCENT



Department.

The Director, Electricity (3) PUBLIC UTILITIES BOARD 230/66/22KV SUBSTATION AT TAMPINES ROAD.

All that area comprised wholly in Lot 999 MK No. 29 occupied by "PUB 230/66/22KV substation" containing an area of 14,828.7 square metres and bounded approximately as follows:

Commencing at the south-easterly corner of the perimeter fence of the aforesaid "PUB substation" which point is 39,107.490 metres North and 39,971.614 metres East of the Survey Department of origin of co-ordinates, the boundaries run along

	THE SCHEDCEE	Communica
First column The Authority		Second column Protected Place
j	successive lines as under:	s of fences of bearings and distances
	Bearing	Distance in metres
	278° 01′	32.3 (along fence)
	278° 11′	26.9
	278° 06′	33.0
	278° 11′	26.8
	278° 10′	36.1
	8° 06′	32.8
	8° 07′	24.0
	8° 12′	36.2
	87° 48′	7.1 (along fence fronting Tampines Road)
	185° 09′	1.0
	186° 17′	3.8 (along a gate)
	97° 33′	13.0 (along fence)
	98° 20′	1.2
	98° 34′	3.8
	98° 03′	7.8 (along a gate)
	95° 44′	1.1
	7° 18′	9.7
	87° 35′	11.6
	89° 25′	30.5
	101° 19′	29.1
	111° 57′	6.3
	125° 17′	9.3
	140° 18′	33.0

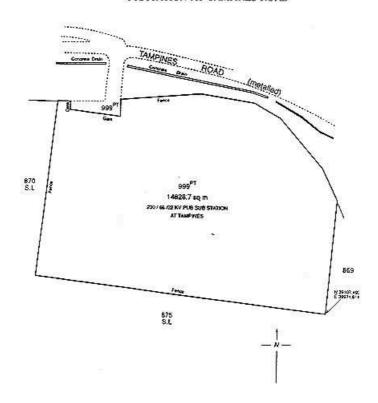
THE SCHEDULE — continued

First column		Second column
The Authority		Protected Place
	157° 26′	6.1
	146° 00′	12.8
	188° 05′	32.1
	188° 09′	29.8

to the point of commencement.

The boundaries of the "PUB 230/66/22KV substation" are more particularly delineated in the Plan set out hereunder:

PUBLIC UTILITIES BOARD
SUBSTATION AT TAMPINES ROAD



First column The Authority Second column Protected Place

Department.

The Director, Electricity (4) PUBLIC UTILITIES BOARD 230/66/22KV SUBSTATION AT CHOA CHU KANG ROAD.

> All that area comprised wholly in Lot 1529 MK No. 10 occupied by "PUB 230/66/22KV substation" containing an area of 8,313.9 square metres and bounded approximately as follows:

> Commencing at the south-westerly corner of the perimeter fence of the aforesaid "PUB substation" which point is 39,750.911 metres North and 19,303.460 metres East of the Survey Department of origin of co-ordinates, the boundaries run along successive lines of fences of bearings and distances as under:

Bearing	Distance in metres
1° 42′	33.9 (along fence)
1° 44′	34.7
1° 57′	33.2
80° 01′	10.3 (along fence fronting Choa Chu Kang Road)
73° 22′	13.0
68° 05′	15.8
183° 44′	5.3
91° 01′	0.6
91° 30′	11.5 (along a gate)
92° 12′	2.0 (along a fence)
1° 43′	8.8
66° 42′	15.9
67° 12′	11.3
181° 25′	23.0
181° 57′	32.8

First column		Second column
The Authority		Protected Place
	181° 58′	27.7
	182° 33′	42.1
	271° 12′	33.8
	271° 28′	23.0
	252° 43′	9.7
	271° 25′	9.0

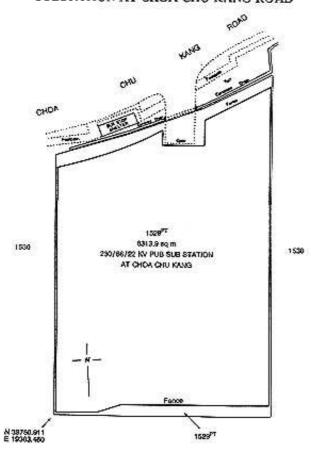
to the point of commencement.

The boundaries of the "PUB 230/66/22KV substation" are more particularly delineated in the Plan set out hereunder:

First column
The Authority

Second column
Protected Place

PUBLIC UTILITIES BOARD SUBSTATION AT CHOA CHU KANG ROAD



- (4) [Deleted by S 789/2019 wef 01/12/2019]
- (5) [Deleted by S 408/2020 wef 30/05/2020]
- (6) [Deleted by S 944/2020 wef 06/11/2020]

First column

Second column

The Authority

Protected Place

(7) S 422/91 [27.9.91] Chief SINGAPORE ELECTRONIC & Executive Officer ENGINEERING (PRIVATE) LIMITED (VP/GM), Singapore PREMISES. Electronic &

Electronic & Engineering (Private) Limited

All that area comprised in part of Lot 8882 No. 18 (ANG MO KIO), occupied by "SINGAPORE ELECTRONIC & ENGINEERING (PRIVATE) LIMITED PREMISES" containing an area of about 14,760 square metres and bounded approximately as follows:

Commencing at a point on the northern-most corner of the perimeter fence of the aforesaid "SINGAPORE ELECTRONIC & ENGINEERING (PRIVATE) LIMITED PREMISES" which point is 41,566.9 metres North and 29,828.7 metres East of the Survey Department origin of co-ordinates (N 30,000m, E. 30,000 m), the boundaries run along successive lines of fence of bearings and distances as under:

Bearing	Distance in metres
94° 47′	6.0
100° 08′	6.0
111° 08′	6.2
120° 01′	6.0
126° 29′	5.7
135° 50′	5.8
142° 49′	6.0
150° 14′	5.9
162° 53′	6.0
169° 54′	6.2

First column	Å	Second column
The Authority]	Protected Place
	179° 00′	6.2
	184° 50′	63.6
	267° 19′	32.6
	267° 33′	107.6 (along two successive gates)
	353° 41′	2.0
	356° 03′	6.6 (along a gate)
	359° 28′	0.9

to meet a building wall, thence along successive lines following the building wall of bearings and distances as under:

Bearing	Distance in metres
269° 06′	0.1
359° 06′	0.1
272° 19′	0.1
352° 11′	0.3
82° 11′	0.1
357° 11′	2.5 (successively along a wall, a gate and a wall)
269° 59′	0.1
356° 14′	0.1

to meet a fence, thence along successive lines of fence of bearings and distances as under:

Bearing	Distance in metres
267° 47′	1.7
353° 59′	18.8
351° 32′	21.1

T7.	1	
First	colu	mn

Second column

The Authority

Protected Place

to meet a wall, thence along successive lines following the wall of bearings and distances as under:

Bearing	Distance in metres
258° 14′	0.2
348° 14′	6.5

to meet a gate, thence along a line following the gate on an approximate bearing of 347° 56′ and for a distance of approximately 10.7 metres to meet a wall, thence along successive lines following the wall of bearings and distances as under:

Bearing	Distance in metres
347° 03′	12.8
31° 31′	10.3
83° 51′	2.5
173° 51′	0.1

to meet a fence, thence along successive lines of fence of bearings and distances as under:

Bearing	Distance in metres
83° 36′	33.3
166° 25′	0.6
78° 31′	15.3
351° 01′	0.7
72° 56′	36.5
80° 58′	13.0
82° 46′	15.4

to the point of commencement.

The boundaries of "SINGAPORE ELECTRONIC & ENGINEERING (PRIVATE)

First column

Second column

The Authority

Protected Place

LIMITED PREMISES" are more particularly delineated and edged pink on survey Plan No. 20009 filed in the office of the Chief Surveyor, Singapore.

First column

Second column

(8) [Deleted by S 399/2017 wef 19/07/2017]

First column

Second column

The Authority

Protected Place

(9) S 525/91 [29.11.91]

Senior Terminals Security Manager, PSA Corporation Limited 1. [Deleted by S 585/2018 wef 26/09/2018]

Director (Corporate Development), PSA Corporation Limited 2. [Deleted by S 620/2009 wef 15/12/2009]

Senior Terminals Security Manager, PSA Corporation Limited 3. SEMBAWANG WHARVES.

All that area occupied by "SEMBAWANG WHARVES" containing an area of approximately 312,500 square metres and bounded by Fiji Road, Jamaica Road, Sembawang Shipyard, H M Dockyard, Stores Road, Stores Basin, Sembawang Park and Deptford Road.

The boundary commences at the westernmost corner of the aforesaid "SEMBAWANG WHARVES" which point bears the coordinates North 49,342.274 metres and East 27,216.569 metres of the Singapore Land Authority SVY 21 Datum and runs approximately as follows:

First column	Second column	
The Authority	Protected Place	
	Northing	Easting
	49,342.274	27,216.569
	49,383.623	27,239.331
	49,386.861	27,240.369
	49,406.042	27,251.743
	49,408.954	27,256.526
	49,439.994	27,314.658
	49,470.282	27,370.933
	49,478.734	27,386.622
	49,485.217	27,398.838
	49,490.240	27,408.064
	49,489.903	27,407.978
	49,486.849	27,412.203
	49,495.094	27,426.829
	49,506.771	27,447.666
	49,522.803	27,476.531
	49,558.642	27,542.619
	49,584.126	27,589.381
	49,563.317	27,625.639
	49,545.591	27,656.885
	49,524.579	27,693.334
	49,512.606	27,714.162
	49,506.148	27,720.383
	49,498.448	27,723.726
	49,490.251	27,723.287
	49,367.320	27,654.402
	49,327.834	27,633.993

	THE SCHEDOLE — commueu	
First column	Second colu	
The Authority	Protected Plan	ace
	49,324.491	27,634.413
	49,324.480	27,634.615
	49,321.503	27,639.675
	49,319.456	27,642.940
	49,318.621	27,644.951
	49,306.532	27,666.063
	49,309.041	27,667.707
	49,362.714	27,698.153
	49,352.393	27,716.567
	49,345.243	27,729.151
	49,337.805	27,742.036
	49,336.487	27,741.436
	49,335.211	27,742.644
	49,332.835	27,746.785
	49,335.447	27,748.622
	49,328.286	27,761.364
	49,323.858	27,769.138
	49,299.424	27,811.861
	49,298.193	27,814.483
	49,298.921	27,816.904
	49,294.152	27,826.134
	49,418.344	27,896.971
	49,436.914	27,907.607
	49,432.845	27,915.070
	49,428.228	27,923.827
	49,409.221	27,957.193
	49,402.618	27,953.432

First column	Second	column	
The Authority	Protecte	tected Place	
	49,397.173	27,962.990	
	49,403.777	27,966.751	
	49,394.125	27,983.695	
	49,331.379	27,947.978	
	49,310.869	27,936.303	
	49,270.023	27,913.052	
	49,144.539	27,840.798	
	49,135.868	27,855.999	
	49,120.928	27,847.477	
	49,060.531	27,953.363	
	49,204.882	28,035.533	
	49,490.843	28,198.423	
	49,523.064	28,216.814	
	49,523.813	28,217.620	
	49,524.347	28,218.694	
	49,534.917	28,277.248	
	49,532.348	28,277.649	
	49,531.656	28,282.298	
	49,531.189	28,292.387	
	49,530.623	28,302.471	
	49,528,379	28,312.319	
	49,526.356	28,322.520	
	49,524.826	28,332.200	
	49,524.009	28,341.565	
	49,512.554	28,332.037	
	49,505.888	28,331.358	
	49,502.035	28,329.033	

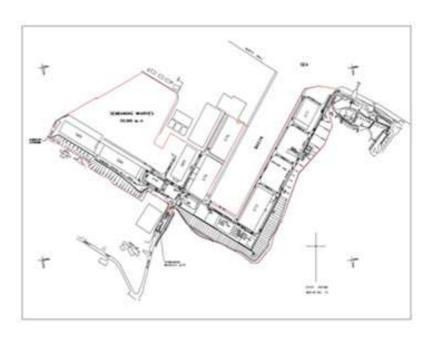
	THE SCHEDOLL commuca	
First column	Second colu	nn
The Authority	Protected Pla	ace
	49,494.968	28,331.228
	49,464.222	28,319.241
	49,459.292	28,316.802
	49,456.660	28,316.198
	49,443.757	28,311.595
	49,411.690	28,318.489
	49,391.358	28,325.782
	49,320.824	28,294.648
	49,287.256	28,262.325
	49,216.070	28,194.101
	49,206.827	28,190.555
	49,190.406	28,184.503
	49,170.057	28,176.685
	49,119.571	28,157.523
	49,039.203	28,127.767
	49,038.474	28,125.064
	49,034.967	28,121.225
	49,019.994	28,114.291
	48,997.663	28,103.972
	48,986.153	28,096.359
	48,946.197	28,086.729
	48,891.087	28,037.195
	48,890.310	28,015.309
	48,890.263	28,012.609
	48,918.562	27,977.621
	48,958.734	27,896.637
	48,959.885	27,894.195

First column	Second colun	nn
The Authority		
	48,960.848	27,891.672
	48,968.830	27,868.403
	49,031.306	27,761.988
	49,089.903	27,718.284
	49,093.244	27,712.477
	49,065.978	27,696.904
	49,078.106	27,676.425
	49,094.024	27,685.852
	49,101.529	27,688.623
	49,107.770	27,687.208
	49,125.633	27,656.414
	49,127.151	27,654.182
	49,130.745	27,650.018
	49,132.107	27,647.687
	49,132.977	27,645.131
	49,133.531	27,642.488
	49,144.421	27,623.487
	49,151.382	27,611.341
	49,146.732	27,605.203
	49,114.757	27,587.394
	49,116.313	27,585.187
	49,154.850	27,517.487
	49,180.186	27,473.456
	49,191.550	27,463.665
	49,195.567	27,459.344
	49,200.601	27,451.763
	49,203.512	27,443.565

THE SCHEDULE — continued

First column	Second	column
The Authority	Protected Place	
	49,207.536	27,431.836
	49,214.886	27,419.105
	49,236.372	27,382.089
	49,258.798	27,374.738
	49,299.275	27,306.430
	49,318.316	27,273.429
	49,332.545	27,235.404

to the point of commencement and are delineated in the Plan set out below.



Senior Terminals Security Manager, PSA Corporation Limited 4. [Deleted by S 420/2024 wef 17/05/2024]

Senior Terminals Security Manager, PSA Corporation Limited 5. PSA Corporation Limited (KEPPEL DISTRIPARK).

First column

Second column

The Authority

Protected Place

All that area occupied by "PSA Corporation Limited (KEPPEL DISTRIPARK) — PROTECTED PLACE" containing an area of approximately 170, 769 square metres and bounded by Keppel Road, Kampong Bahru Road and Ayer Rajah Expressway.

The boundary commences at the northern-most corner of the aforesaid "PSA Corporation Limited (KEPPEL DISTRIPARK) — PROTECTED PLACE" which point's adopted co-ordinates are North 28,573.4 metres and East 27,517.9 metres. The point of commencement is 1,426.6 metres south and 2,482.1 metres west of the Survey Department origin (30,000 metres North, 30,000 metres East) of co-ordinates and runs approximately as under:

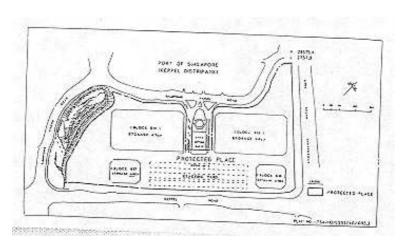
Bearing.	Distance in metres.
133° 02′	15.0
133° 36′	255.0
133° 55′	50.0
134° 01′	58.8
180° 34′	5.5
196° 38′	10.9
220° 05′	18.9
218° 40′	22.5
227° 17′	73.6
227° 16′	160.3
227° 28′	78.6
228° 33′	220.0
228° 35′	136.7
316° 11′	49.3

First column		Second column
The Authority		Protected Place
	331° 42′	23.3
	344° 43′	85.1
	356° 16′	63.5
	09° 35′	58.5
	348° 23′	23.8
	299° 04′	20.2
	339° 49′	7.3
	65° 31′	33.9
	62° 39′	27.7
	65° 53′	33.1
	55° 38′	11.1
	48° 36′	11.3
	43° 23′	27.8
	49° 03′	54.5
	49° 31′	17.7
	78° 01′	10.9
	104° 15′	16.7
	123° 37′	13.0
	137° 27′	103.4
	47° 14′	81.7
	317° 19′	108.3
	337° 02′	9.6
	354° 16′	11.9
	22° 00′	9.9
	48° 23′	61.0
	43° 46′	12.1
	37° 45′	11.1

THE SCHEDULE — continued

First column		Second column
The Authority		Protected Place
	47° 07′	7.8
	21° 46′	32.1
	357° 57′	31.8
	353° 40′	24.3
	335° 06′	28.4
	343° 23′	35.3
	343° 28′	8.2
	01° 04′	12.9
	25° 23′	13.5
	41° 49′	19.9

to the point of commencement and are delineated in the Plan set out hereunder.



Senior Terminals Security Manager, Corporation Limited

6. [Deleted by S 295/2017 wef 09/06/2017]

PSA

First column

Second column

The Authority

Protected Place

Senior Terminal Security and Safety Manager,

Senior Terminal Security and 7. [Deleted by s 620/2009, wef 15/12/2009]

ı

PSA Corporation Limited

[S 420/2024 wef 17/05/2024]

[S 585/2018 wef 26/09/2018]

[S 295/2017 wef 09/06/2017]

[S 486/2014 wef 24/07/2014]

[S 61/2012 wef 13/02/2012]

[S 506/93 wef 17/12/1993]

[S 40/1998 wef 23/01/1998]

[S 591/2009 wef 01/12/2009]

[S 552/2011 wef 29/09/2011]

First column
The Authority

Second column
Protected Place

(10) S 580/91 [27.12.91] SHELL INSTALLATION AT PANDAN ROAD.

Marketing Director,

Shell Companies

(Pte.) Ltd.

All those areas comprised in PRIVATE LOT A10269 and PRIVATE LOT A10270 (also known as part of Government survey Lot 4789 Mukim No. 5 Pandan) containing areas of about 10,438.8 square metres and 51,707 square metres, respectively, and bounded approximately as follows:

Private Lot A10269

Commencing at a point which is 31,087.5 metres North and 18,286.8 metres North and 18,286.8 metres East of the Survey Department origin of coordinates (N. 30,000m, E. 30,000m) the boundaries run along successive lines of bearings and distances as under:

Bearing

Distance in metres

First column		Second column
The Authority		Protected Place
	15° 07′ 30″	213.786
	285° 08′ 30″	48.020
	195° 09′ 00″	214.992

and bounded at the shoreline by rubble wall along successive lines of bearings and distances as under:

Bearing	Distance in metres
109° 53′ 21″	16.587
119° 24′ 03″	14.438
105° 52′ 16″	8.508
57° 45′ 44″	8.552
106° 06′ 34″	3.285

to the point of commencement.

Private Lot A10270

Commencing at a point which is 31,119.9 metres North and 18,172.7 metres East of the Survey Department origin of co-ordinates (N. 30,000m E. 30,000m) the boundaries run along successive lines of bearings and distances as under:

Bearing	Distance in metres
15° 09′ 00″	101.219
105° 09′ 00″	43.5
15° 09′ 00″	113.0
285° 09′ 00″	15.208
236° 09′ 00″	9.29
285° 08′ 40″	24.384
15° 07′ 12″	36.545
18° 41′ 18″	111.696
272° 57′ 10″	110.197

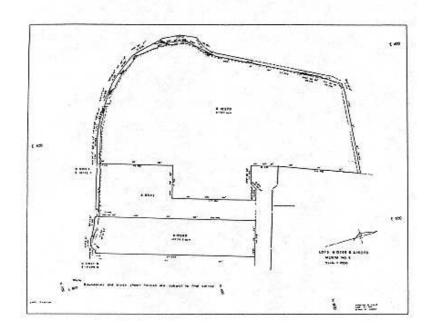
First column The Authority	Second column Protected Place	
·	262° 22′ 10″	11.87
		horeline by rubble wall along bearings and distances as
	211° 33′ 23″	28.230
	204° 59′ 52″	29.610
	205° 13′ 08″	117.393
	220° 58′ 58″	45.554
	188° 08′ 36″	44.442
	163° 56′ 27″	31.635
	141° 06′ 13″	30.691
	134° 55′ 48″	16.281
	122° 47′ 37″	30.918
	120° 55′ 01″	22.416
	113° 05′ 48″	17.243
	106° 01′ 23″	20.860
	102° 09′ 13″	17.634

to the point of commencement.

The boundaries of "SHELL INSTALLATION AT PANDAN ROAD" are more particularly delineated in the Plan set out hereunder.

First column The Authority Second column Protected Place

SHELL INSTALLATION AT PANDAN ROAD



First column

The Authority

(11) S 31/92 [17.1.92] President and Chief Executive Officer of STATION. Senoko Energy Pte. Ltd.

PUBLIC UTILITIES BOARD GAS TURBINE GENERATING PLANT AT SENOKO POWER

Second column Protected Place

All that area comprised in land Lot 1985, Mukim 13 (Sembawang) at Senoko Road, surrounded by a fencing containing an area of about 23,016.0 square metres and bounded approximately as follows:

Commencing at the south-western corner of the chain link fence which point is 49,699.619 metres North and 24,377.873 metres East of the Survey Department origin of co-ordinates 30,000 metres

First column

Second column

North, 30,000 metres East, the boundaries run along successive lines of fences of bearings and distances as under:

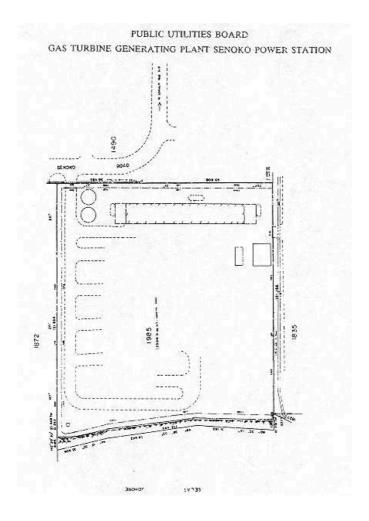
Bearing	Distance in metres
327° 19′ 50″	151.766
327° 19′ 50″	3.229
58° 17′ 24″	52.057
50° 19′ 39″	59.920
43° 52′ 09″	23.434
56° 42′ 18″	11.051
147° 20′ 30″	15.263
147° 20′ 30″	151.834
237° 21′ 27″	56.499
237° 21′ 27″	88.808

to the point of commencement.

The boundaries of the "PUBLIC UTILITIES BOARD GAS TURBINE GENERATING PLANT at Senoko Power Station" are more particularly delineated in the Plan set out hereunder.

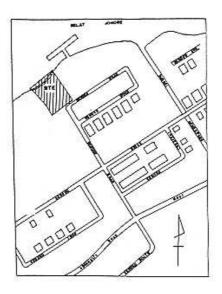
First column

Second column



First column

Second column



Location Plan Approx Scale 1:10,000 Geotex Surveyors Pte. Ltd. 1 Goldhil Plaza #03-29, Podium Block Singapore 11:30 Tel: 2537422 (2 lines) Fax: 2531700

Job Title Survey and Preparation of Plans and Descriptions for Gazetting of Gas Turbine Plant Site at Scholo Mukim No. 13 Name; Sembawang Scale # 1:500
Co-ordinates of Origin: N. 30,000 m E. 30,000 m

es: Horizontal datum adopted from Government Cadastral Plan All grid values, dimensions and levels shown are in metres Date of survey:—October 1991 H.W.M. = High Water Mark

[S 490/2014 wef 25/07/2014]

First column Second column The Authority Protected Place

(12) S 71/92 [28.2.92] MANDAI RANGE

Assistant Chief of General Staff (Training).

> All that area comprised in State Land being part of Lot 60-15 and part of Lot 60-20, MUKIM NO.

First column

Second column

14 (MANDAI) occupied by "MANDAI RANGE" containing an area of about 84,248 square metres and bounded approximately as follows:

Commencing at the northern-most gate post of the aforesaid "MANDAI RANGE" which point is 42,771.1 metres North and 21,931.7 metres East of the Survey Department origin of co-ordinates (30,000 metres North and 30,000 metres East), the boundaries run along successive lines of bearings and distances as under:

Bearing	Distance in metres
5° 05′	2.2
91° 46′	7.2
19° 33′	2.0
97° 39′	2.7
90° 01′	149.1
84° 12′	16.9
89° 41′	29.8
104° 29′	10.3
130° 05′	6.0
157° 11′	6.2
178° 53′	43.2
180° 44′	83.8
173° 48′	47.2
164° 46′	12.0
182° 31′	8.9
190° 14′	8.9
210° 41′	8.7
222° 11′	3.0
225° 52′	5.9

First column		Second column
1 ti st cottimit	240° 46′	9.1
	248° 03′	3.0
	250° 59′	3.2
	260° 25′	8.8
	268° 54′	28.1
	268° 57′	30.0
	176° 12′	34.8
	184° 15′	17.8
	186° 02′	47.8
	178° 07′	14.9
	168° 27′	8.9
	153° 39′	9.1
	157° 11′	2.9
	163° 42′	3.0
	166° 30′	6.0
	184° 52′	24.1
	191° 43′	2.9
	196° 06′	3.0
	200° 14′	3.1
	204° 53′	2.9
	213° 24′	5.9
	222° 57′	6.0
	232° 02′	6.1
	240° 18′	6.0
	248° 18′	6.0
	261° 19′	9.1
	269° 55′	98.9
	273° 33′	9.0

First column	Sec	ond column
	285° 47′	6.0
	291° 19′	6.0
	300° 37′	3.1
	307° 36′	5.9
	322° 39′	9.0
	338° 25′	8.9
	357° 14′	6.0
	19° 13′	20.5
	14° 12′	23.8
	79° 52′	4.4
	0° 49′	206.3
	63° 33′	5.1
	62° 34′	4.6 (across a drain)
	334° 11′	8.9
	346° 27′	5.9
	355° 02′	3.0
	0° 47′	6.0
	4° 40′	47.1
	20° 11′	32.9
	12° 41′	31.5
	284° 53′	11.4
	294° 05′	6.1
	5° 05′	4.1
	5° 05′	6.4 (along a gate)

to the point of commencement.

The boundaries of "MANDAI RANGE" are more particularly delineated and edged pink on Survey Plan No. LE/91/59 GAZETTE filed in the

First column

Second column

office of the Director, Lands and Estates Organisation, Ministry of Defence, Singapore.

(13) [Deleted by S 999/2020 wef 09/12/2020]

First column

Second column

The Authority

Protected Place

(14) S 105/92 [20.3.92] TUAS JETTY Singapore Technologies Logistics Pte. Ltd.

All that area comprised in part of Lot 1502, Mukim No. 7 (TUAS) part of foreshore and part of seabed to the south-west of the mainland occupied by "TUAS JETTY" containing an area of about 1.60 hectares and bounded approximately as follows:

Commencing at the northern-most corner of the perimeter fence of the aforesaid "TUAS JETTY" which point's co-ordinates are 30,416.2 metres North and 4,204.5 metres East of the Survey Department origin of co-ordinates (30,000 metres North and 30,000 metres East), the boundaries run along successive lines of bearings and distances as under:

Bearing	Distance in metres
149° 23′	52.0 (along chain link fence and gates)
239° 20′	52.1 (along chain link fence)
328° 22′	10.8 (along chain link fence)
229° 24′	48.0 (about one metre offset from slipway)

First column	Se	econd column
The Authority	Pı	rotected Place
	319° 04′	9.0 (along slipway)
	49° 28′	50.1 (about one metre offset from slipway)
	239° 23′	854.8 (about one metre offset from jetty)
	202° 39′	13.5 (about one metre offset from jetty)
	157° 29′	50.6 (about one metre offset from jetty)
	247° 31′	18.0 (about one metre offset from jetty)
	337° 29′	132.0 (about 2 metres offset from jetty)
	67° 39′	18.0 (about one metre offset from jetty)
	157° 28′	50.6 (about one metre offset from jetty)
	111° 58′	13.2 (about one metre offset from jetty)
	59° 23′	852.5 (about one metre offset from jetty)
	330° 39′	20.0 (along chain link fence)
	59° 24′	52.1 (along chain link fence)

to the point of commencement.

The boundaries of "TUAS JETTY" are more particularly delineated and edged pink on Survey Plan No. LE/92/1/GAZETTE filed in the office of the Director, Lands and Estates Organisation, Ministry of Defence, Singapore.

First column

Second column

The Authority

Protected Place

(15) S 144/92 [27.3.92] Commander, HQ 2 PDF Command. NEE SOON WAREHOUSE

All that area comprised in part of State Land Lots 15, 17 and part of State Reserve (Old Sembawang Road), Mukim No. 19 (NORTH SELETAR) occupied by "NEE SOON WAREHOUSE" containing an area of about 7,406 square metres and bounded approximately as follows:

Commencing at the southern-most corner of the perimeter fence of the aforesaid "NEE SOON WAREHOUSE" which point is 43,516.7 metres North and 26,683.2 metres East of the Survey Department origin of co-ordinates (30,000 metres North and 30,000 metres East), the boundaries run along successive lines of fence of bearings and distances as under:

Bearing	Distance in metres
276° 49′	25.0
296° 13′	39.9
330° 17′	4.2
26° 05′	36.8
19° 18′	23.8
21° 16′	31.4
44° 14′	18.1
116° 06′	60.4
207° 03′	6.0
196° 16′	38.1
205° 59′	32.0
207° 26′	1.4 (across gate)
206° 11′	12.2 (across gate)

First column

The Authority Protected Place

206° 14′ 13.9

to the point of commencement.

The boundaries of "NEE SOON WAREHOUSE" are more particularly delineated and edged pink on Survey Plan No. LE/92/3/GAZETTE filed in the office of the Director, Lands and Estates Organisation, Ministry of Defence, Singapore.

Second column

First column

Second column

The Authority

Protected Place

(16) S 146/92 [27.3.92] S 212/92 The Director, Electricity Department, Public Utilities Board.

(16) S 146/92 [27.3.92] PUBLIC UTILITIES BOARD 230/66/22/6.6 KV S 212/92 The Director, SUBSTATION AT KAMPONG JAVA ROAD.

All that area comprised in part of Lot 801 TS No. 28 occupied by "PUB 230/66/22/6.6 KV SUBSTATION" containing an area of about 11,005 square metres and bounded approximately as follows:

Commencing at a point on the northern-most corner of the perimeter fence of the aforesaid "PUB SUBSTATION", which point is 32,866.4 metres North and 29,286.6 metres East of the Survey Department origin of co-ordinates (30,000 metres North, 30,000 metres East), the boundaries run along successive lines of fence of bearings and distances as under:

Bearing	Distance in metres
201° 42′	36.9
199° 35′	35.5
197° 45′	35.7
204° 53′	36.2
197° 08′	10.1
296° 43′	44.3

First column

The Authority

THE SCHEDULE — continued

	Second column
	Protected Place
207° 45′	0.5
297° 03′	31.1
297° 11′	6.0 (along a gate)
297° 03′	14.1
351° 21′	35.3
77° 25′	7.9
69° 54′	26.8
55° 01′	36.0
30° 19′	21.3
314° 02′	9.8
350° 13′	0.2
82° 55′	24.7

to a point where it meets a wall, thence along successive lines which follow a series of walls, gates and fence of bearings and distances as under:

Bearing	Distance in metres
82° 45′	4.7 (along a wall)
83° 06′	9.0 (along a gate)
83° 11′	4.7 (along a wall)
83° 15′	15.4 (along a fence)
82° 05′	4.7 (along a wall)
82° 55′	8.3 (along a gate)
83° 03′	4.7 (along a wall)
84° 16′	3.8 (along a fence)

to the point of commencement.

The boundaries of the "PUB 230/66/22/6.6 KV SUBSTATION" are more particularly delineated

First column

The Authority

Protected Place

and edged pink on Survey Plan No. 30017 filed in the office of the Chief Surveyor, Singapore.

First column

The Authority

Protected Place

(17) S 351/92 The TOPPAN LEEFUNG PTE. LTD. UBI PLANT, 97
President and Chief UBI AVENUE 4, SINGAPORE 408754
Executive Officer,
Toppan Leefung Pte.
Ltd.

All that area comprised in part of Lot 3134 Pt, Mukim 23, Paya Lebar, occupied by Toppan Leefung Pte. Ltd. and Toppan Security Printing Pte. Ltd. containing an area of approximately 5,501.7 square metres and bounded approximately as follows:

Commencing at a point on the southern corner of the perimeter fence of the aforesaid Toppan Leefung Pte. Ltd. and Toppan Security Printing Pte. Ltd., which is approximately 35,149.244 metres North and 34,761.004 metres East of the Survey Department origin of co-ordinates, the boundary runs along a fence on a bearing of 66° 44′ 44″ for a distance of 43.784 metres (partly across the main entrance gate), thence along successive lines of fences of bearings and distances as under:

Bearing	Distance in metres
25° 12′ 30″	8.712
338° 05′ 30″	28.701
336° 34′ 20″	11.921
333° 32′ 00″	11.921
330° 30′ 20″	11.923
327° 28′ 00″	11.922

Protected Places
(Consolidation) Order

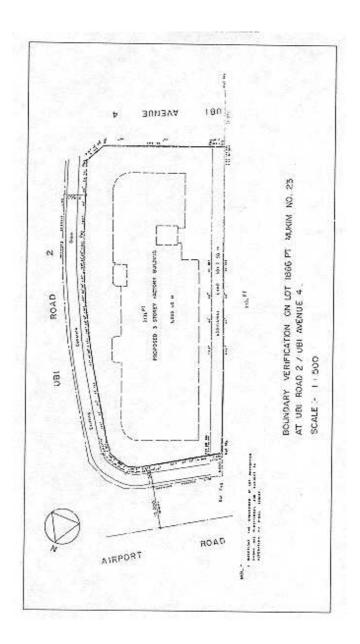
p. 50	1993 Ed.]
p. 50	1775 Ed.]

CAP.	256.	O	4

THE SCHEDULE — continued		
325° 56′ 20″	26.724	
317° 37′ 10″	3.946	
292° 34′ 50″	3.991	
270° 13′ 50″	3.988	
246° 19′ 40″	3.987	
236° 43′ 20″	6.841	
237° 07′ 40″	19.366	
237° 51′ 14″	4.555	
156° 44′ 40″	111.125	

to the point of commencement.

The boundaries of Toppan Leefung Pte. Ltd. and Toppan Security Printing Pte. Ltd. are more particularly delineated in the Plan set out hereunder.



[S 637/2015 wef 04/11/2015]

First column
The Authority
Protected Place

(18) S 505/92 [11.12.92 Assistant Chief of General Staff (Training).

(18) S 505/92 [11.12.92] PULAU TEKONG M203 RANGE

All that area comprised in parts of State Land Lots 482, 49, 503, 533, 545, 298, part of foreshore, part of seabed, part of Sungei Seminei and part of State Reserve, Mukim No. 33 (PULAU TEKONG) occupied by "PULAU TEKONG M203 RANGE" containing an area of about 168,078 square metres and bounded approximately as follows:

Commencing at a point on the northern-most corner of the boundary of the aforesaid "PULAU TEKONG M203 RANGE" which point is 42,884.0 metres North and 50,435.6 metres East of the Survey Department origin of co-ordinates (30,000 metres North and 30,000 metres East), the boundaries run along successive lines of bearings and distances as under:

Bearing	Distance in metres
109° 15′	170.0 (partly across Sungei Seminei)
176° 53′	17.7 (to meet the northern edge of cattle fence)
176° 53′	39.3 (along cattle fence)
175° 21′	50.4 (along cattle fence)
167° 22′	22.9 (along cattle fence)
162° 29′	27.7 (along cattle fence)
158° 34′	25.1 (along cattle fence)
143° 50′	32.0 (along cattle fence)
183° 58′	12.7 (along cattle fence)
200° 13′	14.9 (along cattle fence)
189° 49′	85.2 (along cattle fence)

First column		Second column
The Authority		Protected Place
	189° 49′	277.5 (partly across the sea)
	295° 43′	410.0 (across the sea)
	26° 02′	520.0 (partly across the sea)

to the point of commencement.

The boundaries of "PULAU TEKONG M203 RANGE" are more particularly delineated and edged pink on Survey Plan No. LE/92/16 GAZETTE filed in the office of the Director, Lands and Estates Organisation, Ministry of Defence, Singapore.

[S 506/93 wef 17/12/1993] [S 458/96 wef 01/01/1995]

LEGISLATIVE HISTORY

PROTECTED PLACES (CONSOLIDATION) ORDER (CHAPTER 256, O 4)

This Legislative History is provided for the convenience of users of the Protected Places (Consolidation) Order. It is not part of this Order.

1. G. N. No. S 319/1991 — Protected Places (Consolidation) Order 1991

Date of commencement : Date not available

2. G. N. No. S 366/1993 — Protected Places (Consolidation) (Amendment No. 3) Order 1993

Date of commencement : 10 September 1993

3. G. N. No. S 506/1993 — Protected Places (Consolidation) (Amendment No. 4) Order 1993

Date of commencement : 17 December 1993

4. 1993 Revised Edition — Protected Places (Consolidation) Order

Date of operation : 1 April 1993

5. G. N. No. S 458/1996 — Protected Places (Consolidation) (Amendment)
Order 1996

Date of commencement : 1 January 1995

6. G. N. No. S 40/1998 — Protected Places (Consolidation) (Amendment)
Order 1998

Date of commencement : 23 January 1998

7. G. N. No. S 418/2000 — Protected Places (Consolidation) (Amendment)
Order 2000

Date of commencement : 20 September 2000

8. G. N. No. S 75/2005 — Protected Places (Consolidation) (Amendment)
Order 2005

Date of commencement : 15 February 2005

9. G. N. No. S 344/2005 — Protected Places (Consolidation) (Amendment No. 2) Order 2005

Date of commencement : 3 June 2005

10. G. N. No. S 298/2006 — Protected Places (Consolidation) (Amendment) Order 2006

Date of commencement : 8 June 2006

11. G. N. No. S 124/2008 — Protected Places (No. 2) Order 2008

Date of commencement : 14 March 2008

12. G. N. No. S 591/2009 — Protected Places (Consolidation) (Amendment)
Order 2009

Date of commencement : 1 December 2009

13. G. N. No. S 620/2009 — Protected Places (Consolidation) (Amendment No. 2) Order 2009

Date of commencement : 15 December 2009

14. G. N. No. S 611/2010 — Protected Places (Consolidation) (Amendment)
Order 2010

Date of commencement : 26 October 2010

15. G. N. No. S 552/2011 — Protected Places (Consolidation) (Amendment)
Order 2011

Date of commencement : 29 September 2011

16. G.N. No. S 61/2012 — Protected Places (Consolidation) (Amendment) Order 2012

Date of commencement : 13 February 2012

17. G.N. No. S 19/2013 — Protected Places (Consolidation) (Amendment) Order 2013

Date of commencement : 16 January 2013

18. G.N. No. S 486/2014 — Protected Places (Consolidation) (Amendment No. 4) Order 2014

Date of commencement : 24 July 2014

19. G.N. No. S 490/2014 — Protected Places (Miscellaneous Amendments)
Order 2014

Date of commencement : 25 July 2014

20. G.N. No. S 637/2015 — Protected Places (Miscellaneous Amendments) (No. 2) Order 2015

Date of commencement : 4 November 2015

21. G.N. No. S 230/2016 — Protected Places (No. 3) Order 2016

Date of commencement : 24 May 2016

22. G.N. No. S 295/2017 — Protected Places (No. 3) Order 2017

Date of commencement : 9 June 2017

23. G.N. No. S 399/2017 — Protected Places (Miscellaneous Amendments)
Order 2017

Date of commencement : 19 July 2017

24. G.N. No. S 585/2018 — Protected Places (No. 9) Order 2018

Date of commencement : 26 September 2018

25. G.N. No. S 789/2019 — Infrastructure Protection (Protected Places) (No. 6) Order 2019

Date of commencement : 1 December 2019

26. G.N. No. S 408/2020 — Infrastructure Protection (Protected Places) (No. 11) Order 2020

Date of commencement : 30 May 2020

27. G.N. No. S 944/2020 — Infrastructure Protection (Protected Places) (No. 15) Order 2020

Date of commencement : 6 November 2020

28. G.N. No. S 999/2020 — Infrastructure Protection (Protected Places) (No. 16) Order 2020

Date of commencement : 9 December 2020

29. G.N. No. S 420/2024 — Infrastructure Protection (Protected Places) (No. 15) Order 2024

Date of commencement : 17 May 2024