First published in the Government Gazette, Electronic Edition, on 31 March 2021 at 5 pm.

No. S 196

INFRASTRUCTURE PROTECTION ACT 2017 (ACT 41 OF 2017)

INFRASTRUCTURE PROTECTION (PROTECTED PLACES) (NO. 3) ORDER 2021

ARRANGEMENT OF PARAGRAPHS

Paragraph

- 1. Citation and commencement
- 2. Premises declared to be protected places The Schedule

In exercise of the powers conferred by section 14(1) of the Infrastructure Protection Act 2017, the Minister for Home Affairs makes the following Order:

Citation and commencement

1. This Order is the Infrastructure Protection (Protected Places) (No. 3) Order 2021 and comes into operation on 1 April 2021.

Premises declared to be protected places

2. The premises described in the second column of the Schedule are declared to be protected places for the purposes of the Act, and the person specified in the first column of that Schedule is designated as the authority of the corresponding protected place.

THE SCHEDULE

Paragraph 2

First column

The Authority

1. Head, Bus Depot, SBS Transit Ltd

Second column

Protected Place

(1) ANG MO KIO BUS DEPOT

All that area comprised in Land Lot 08734L in Mukim No. 18 occupied by "ANG MO KIO BUS DEPOT" containing an area of about 69955.0 square metres and bounded approximately as follows:

Commencing at the easternmost corner of the perimeter fence and wall of the Land Lot 08734L in Mukim No. 18 at a point 41046.894 metres North and 29628.207 metres East of the Singapore Land Authority SVY 21 Datum, the boundaries run along successive lines of coordinates approximately as follows:

Northing	Easting
41046.894	29628.207
41052.510	29620.051
41012.205	29463.660
40978.040	29331.070
40959.398	29341.131
40867.561	29394.556
40856.661	29400.637
40845.553	29406.331
40834.244	29411.621
40822.758	29416.502
40802.137	29424.841
40788.207	29429.675
40773.862	29433.079
40768.276	29433.823
40771.923	29495.427

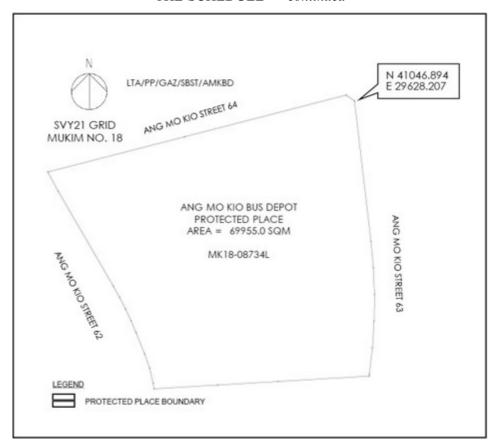
THE SCHEDULE — continued

First column	Second	column
The Authority	Protected Place	
	40775.385	29553.969
	40780.596	29642.311
	40782.435	29642.619
	40808.078	29645.591
	40833.834	29647.230
	40859.639	29647.542
	40885.422	29646.519
	40911.123	29644.165

to the point of commencement.

The boundaries of "ANG MO KIO BUS DEPOT" are more particularly delineated in the Survey Plan No. LTA/PP/GAZ/SBST/AMKBD filed in the office of the Deputy Director, Public Transport Security Division, Land Transport Authority of Singapore, a copy of which is set out below.

THE SCHEDULE — continued



First column

Second column

The Authority

Protected Place

Head, Bus Depot, SBS Transit Ltd

(2) BEDOK NORTH BUS DEPOT

All that area comprised in Land Lot 02434M in Mukim No. 28 occupied by "BEDOK NORTH BUS DEPOT" containing an area of about 62219.9 square metres and bounded approximately as follows:

Commencing at the easternmost corner of the perimeter fence and wall of the Land Lot 02434M in Mukim No. 28 at a point 35664.105 metres North and 40839.765 metres East of the Singapore Land Authority SVY 21 Datum, the boundaries run along successive lines of coordinates approximately as follows:

Northing	Easting
35664.105	40839.765
35682.168	40825.372
35689.816	40738.796
35706.026	40555.306
35754.155	40514.910
35750.169	40511.786
35744.125	40505.851
35738.849	40498.901
35734.827	40491.003
35703.236	40395.725
35700.071	40387.425
35696.104	40379.450
35691.547	40371.751
35690.344	40370.304
35645.026	40408.274

THE SCHEDULE — continued

First column	Second	l column
The Authority	Protected Place	
	35629.556	40389.813
	35541.344	40463.799
	35540.578	40464.442
	35540.345	40464.638
	35550.680	40476.987
	35551.994	40478.713
	35556.281	40484.342
	35560.950	40492.317
	35564.770	40500.747
	35567.487	40509.578
	35569.303	40518.636
	35570.110	40527.851
	35570.263	40542.717
	35569.684	40557.606
	35568.088	40572.407
	35566.112	40587.155
	35552.062	40672.171
	35544.473	40716.537
	35543.636	40721.426
	35540.333	40736.010
	35535.376	40750.088
	35528.606	40763.388
	35523.904	40771.246

to the point of commencement.

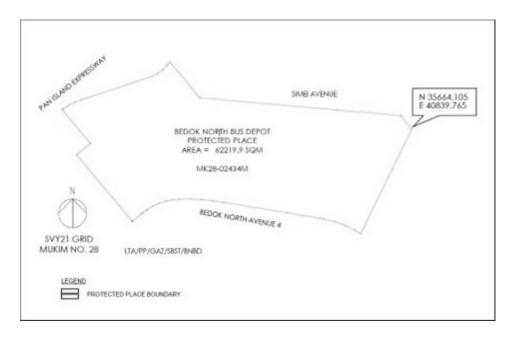
First column

Second column

The Authority

Protected Place

The boundaries of "BEDOK NORTH BUS DEPOT" are more particularly delineated in the Survey Plan No. LTA/PP/GAZ/SBST/AMKBD filed in the office of the Deputy Director, Public Transport Security Division, Land Transport Authority of Singapore, a copy of which is set out below.



First column

Second column

The Authority

Protected Place

Head, Bus Depot, SBS Transit Ltd

(3) BUKIT BATOK BUS DEPOT

All that area comprised in Land Lot 04316M in Mukim No. 05 occupied by "BUKIT BATOK BUS DEPOT" containing an area of about 52189.0 square metres and bounded approximately as follows:

Commencing at the westernmost corner of the perimeter fence and wall of the Land Lot 04316M in Mukim No. 05 at a point 35790.122 metres North and 19009.691 metres East of the Singapore Land Authority SVY 21 Datum, the boundaries run along successive lines of coordinates approximately as follows:

Northing	Easting
35790.122	19009.691
35771.934	19041.679
35760.943	19061.198
35737.641	19082.303
35642.973	19250.631
35660.354	19260.668
35846.203	19365.127
35927.084	19221.403
35920.674	19212.803
35899.926	19177.220
35885.486	19153.397
35877.070	19139.276
35866.867	19122.393

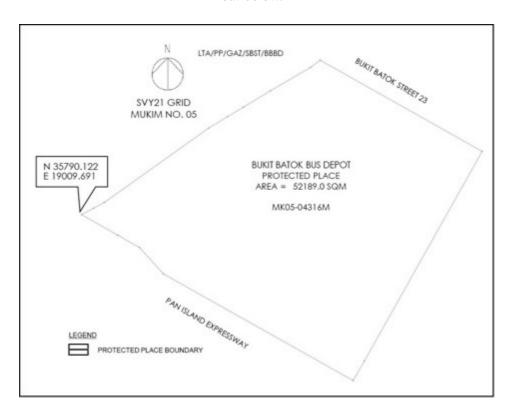
First column Second column

The Authority Protected Place

35800.985 19029.916 35795.767 19020.233

to the point of commencement.

The boundaries of "BUKIT BATOK BUS DEPOT" are more particularly delineated in the Survey Plan No. LTA/PP/GAZ/SBST/BBBD filed in the office of the Deputy Director, Public Transport Security Division, Land Transport Authority of Singapore, a copy of which is set out below.



10

First column

The Authority

Head, Bus Depot, SBS Transit Ltd Protected Place

Second column

(4) HOUGANG BUS DEPOT

All that area comprised in Land Lot 05874A in Mukim No. 23 occupied by "HOUGANG BUS DEPOT" containing an area of about 74238.4 square metres and bounded approximately as follows:

Commencing at the easternmost corner of the perimeter fence and wall of the Land Lot 05874A in Mukim No. 23 at a point 36507.057 metres North and 34771.563 metres East of the Singapore Land Authority SVY 21 Datum, the boundaries run along successive lines of coordinates approximately as follows:

Easting
34771.563
34729.535
34711.689
34646.713
34561.179
34562.006
34563.289
34563.329
34562.121
34559.687
34556.068
34551.323
34545.529
34538.780
34531.198

THE SCHEDULE — continued

11

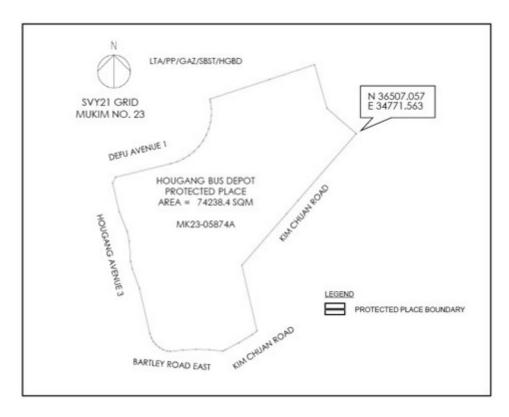
First column	Second	column
The Authority	Protecte	ed Place
	36470.589	34522.890
	36466.640	34514.008
	36463.860	34504.693
	36444.500	34425.619
	36435.875	34421.361
	36394.875	34430.858
	36366.120	34442.359
	36352.157	34445.341
	36323.649	34447.215
	36312.945	34449.669
	36284.729	34460.001
	36219.976	34474.938
	36214.116	34476.877
	36208.719	34479.858
	36203.963	34483.781
	36200.010	34488.513
	36196.996	34493.891
	36195.024	34499.732
	36194.404	34504.102
	36196.459	34522.435
	36197.293	34541.423
	36196.841	34560.422
	36194.987	34579.654
	36196.648	34583.399
	36206.906	34602.887
	36218.454	34621.639
	36223.607	34628.831

THE SCHEDULE — continued

First column	Second	column
The Authority	Protected Place	
	36317.985	34607.168
	36391.970	34671.498
	36411.070	34687.958

to the point of commencement.

The boundaries of "HOUGANG BUS DEPOT" are more particularly delineated in the Survey Plan No. LTA/PP/GAZ/SBST/HGBD filed in the office of the Deputy Director, Public Transport Security Division, Land Transport Authority of Singapore, a copy of which is set out below.



First column

Second column

The Authority

Protected Place

Head, Bus Depot, SBS Transit Ltd

(5) SELETAR BUS DEPOT

All that area comprised in part of State Land Lots 03865M, 04234A, 04238L, 03873A, 04240X, 01285P, 04019V, 01290A and 03718T in Mukim No. 20 occupied by "SELETAR BUS DEPOT" containing an area of about 95251.6 square metres and bounded approximately as follows:

Commencing at the westernmost corner of the perimeter fence and wall of the State Land Lot 03865M in Mukim No. 20 at a point 41834.2 metres North and 28355.8 metres East of the Singapore Land Authority SVY 21 Datum, the boundaries run along successive lines of coordinates approximately as follows:

Northing	Easting
41834.2	28355.8
41850.3	28406.7
41852.3	28413.7
41859.4	28439.5
41870.0	28481.9
41880.2	28521.9
41888.0	28552.1
41900.0	28594.1
41896.3	28607.4
41899.9	28621.5
41900.4	28622.3
41909.8	28631.7
41919.3	28669.3
41928.3	28705.2
41920.8	28723.2

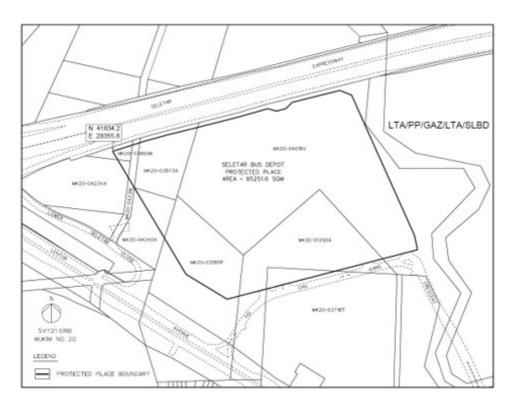
First column	Second column
The Authority	Protected Place
41	869.8 28745.8
41	814.4 28770.5
41	754.5 28797.3
41	703.8 28819.9
41	682.1 28824.3
41	679.8 28815.5
41	675.8 28800.5
41	673.1 28790.1
41	672.7 28788.5
41	668.7 28773.1
41	663.9 28754.8
41	660.4 28741.6
41	648.8 28697.0
41	640.7 28665.9
41	629.5 28622.6
41	627.8 28616.0
41	625.8 28608.5
41	622.2 28595.1
41	618.1 28579.1
41	615.6 28569.3
41	615.1 28567.8
41	605.8 28532.1
41	606.5 28530.5
41	607.7 28528.4
41	608.9 28526.3
41	627.9 28495.2
41	644.2 28468.5

THE SCHEDULE — continued

First column	Second	column
The Authority	Protected Place	
	41681.8	28446.2
	41717.3	28425.2
	41769.5	28394.1

to the point of commencement.

The boundaries of "SELETAR BUS DEPOT" are more particularly delineated in the Survey Plan No. LTA/PP/GAZ/LTA/SLBD filed in the office of the Deputy Director, Public Transport Security Division, Land Transport Authority of Singapore, a copy of which is set out below.



First column

Second column

The Authority

Protected Place

Head, Bus Depot, SBS Transit Ltd

(6) SOON LEE BUS DEPOT

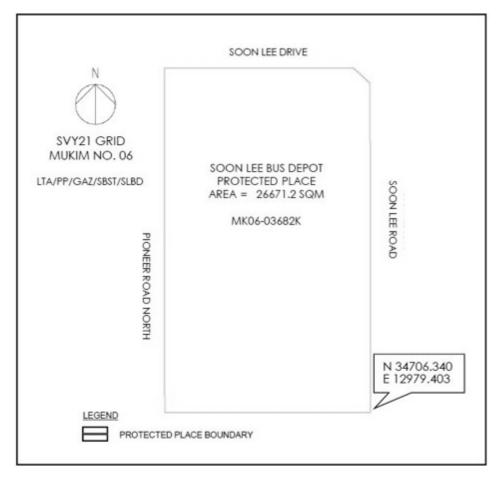
All that area comprised in Land Lot 03682K in Mukim No. 06 occupied by "SOON LEE BUS DEPOT" containing an area of about 26671.2 square metres and bounded approximately as follows:

Commencing at the westernmost corner of the perimeter fence and wall of the Land Lot 03682K in Mukim No. 06 at a point 34706.340 metres North and 12979.403 metres East of the Singapore Land Authority SVY 21 Datum, the boundaries run along successive lines of coordinates approximately as follows:

Northing	Easting
34706.340	12979.403
34809.108	12979.316
34909.107	12979.231
34918.251	12969.204
34918.257	12853.051
34857.115	12853.134
34785.117	12853.255
34711.351	12853.380
34706.428	12853.384

to the point of commencement.

The boundaries of "SOON LEE BUS DEPOT" are more particularly delineated in the Survey Plan No. LTA/PP/GAZ/SBST/SLBD filed in the office of the Deputy Director, Public Transport Security Division, Land Transport Authority of Singapore, a copy of which is set out below.



First column

Second column

The Authority

Protected Place

Head, Bus Depot, SBS Transit Ltd

(7) ULU PANDAN BUS DEPOT

All that area comprised in part of State Land Lots 03417M, 05361K, 09074K. 09075N, 09078C, 05973X and 05978V in Mukim No. 05 occupied by "ULU PANDAN BUS DEPOT" containing an area of about 96340.1 square metres and bounded approximately as follows:

Commencing at the westernmost corner of the perimeter fence and wall of the State Land Lot 05978V in Mukim No. 05 at a point 34243.8 metres North and 18818.6 metres East of the Singapore Land Authority SVY 21 Datum, the boundaries run along successive lines of coordinates approximately as follows:

Northing	Easting
34243.8	18818.6
34256.9	18841.4
34269.8	18864.0
34238.3	18881.0
34206.0	18898.4
34202.4	18900.3
34201.8	18900.0
34186.2	18909.1
34179.9	18912.8
34180.3	18913.5
34181.1	18914.8
34183.3	18913.6
34193.7	18931.1
34203.6	18947.7
34201.4	18955.0

THE SCHEDULE — continued

First column		Second column	
The Authority		Protected Place	
	34143.3		18989.5
	34100.8		19014.7
	34089.0		19021.7
	34082.6		19025.1
	34078.2		19027.1
	34069.0		19030.2
	34062.0		19031.8
	34054.8		19032.9
	34045.2		19033.4
	34033.2		19032.4
	34026.0		19031.6
	34021.0		19030.6
	34021.2		19029.5
	34014.5		19027.2
	34007.9		19024.3
	34001.6		19020.8
	33995.5		19017.0
	33991.8		19014.0
	33988.0		19010.7
	33986.5		19012.5
	33983.8		19016.4
	33981.8		19020.8
	33980.5		19025.4
	33979.9		19030.2
	33980.5		19034.9
	33981.3		19037.1
	33982.4		19039.2

20

First column	Second	l column
The Authority	Protect	ed Place
	33983.7	19041.3
	33985.3	19043.0
	33987.2	19044.4
	33991.4	19047.0
	33997.5	19050.6
	34004.5	19054.3
	34005.6	19054.0
	34006.6	19054.4
	34010.5	19056.0
	34020.0	19058.6
	34022.4	19059.2
	34029.5	19060.4
	34036.7	19061.3
	34046.4	19061.5
	34048.8	19061.4
	34056.1	19061.0
	34065.7	19059.6
	34072.7	19057.9
	34079.8	19055.9
	34084.3	19054.4
	34093.2	19050.6
	34096.9	19048.5
	34105.4	19043.8
	34113.8	19038.9
	34126.3	19031.5
	34159.9	19011.5
	34197.2	18989.4

THE SCHEDULE — continued

First column		Second column
The Authority		Protected Place
	34198.8	18990.1
	34199.9	18990.8
	34201.3	18992.2
	34202.7	18994.1
	34203.5	18996.7
	34203.7	18999.0
	34203.4	19001.1
	34202.7	19003.2
	34202.0	19005.2
	34226.1	19013.1
	34227.5	19008.9
	34227.0	19008.7
	34231.4	18995.4
	34239.4	18998.1
	34245.2	18980.6
	34252.5	18958.9
	34254.2	18957.1
	34259.0	18952.9
	34267.3	18948.0
	34268.4	18949.8
	34272.5	18947.4
	34271.3	18945.4
	34273.4	18944.1
	34274.8	18946.5
	34280.3	18943.3
	34278.9	18941.0
	34287.4	18935.8

First column	Second column
The Authority	Protected Place
34293	3.5 18932.6
34299	9.7 18930.0
34300	6.2 18927.9
34313	3.0 18926.3
34319	9.5 18925.5
34320	6.7 18925.2
34334	4.0 18925.5
3434	0.8 18926.5
3434	8.6 18928.5
34352	2.3 18929.7
3435	5.8 18931.1
3435	8.3 18932.2
34364	4.6 18935.2
3437	2.1 18938.8
3438	1.0 18943.1
3438	5.4 18945.5
34386	6.9 18946.8
34378	8.9 18971.3
34369	9.5 18999.5
34352	2.5 19050.4
34339	9.4 19089.6
3432	7.1 19126.4
3431:	5.5 19161.0
34300	0.1 19207.1
34302	2.2 19207.9
3430	1.9 19209.0
3429	8.8 19218.1

THE SCHEDULE — continued

	THE SCHEDULE	commuca
First column		Second column
The Authority		Protected Place
	34293.0	19235.4
	34292.8	19235.8
	34291.5	19235.5
	34290.6	19238.3
	34264.7	19230.5
	34260.0	19229.2
	34256.0	19228.2
	34248.9	19226.6
	34244.3	19226.0
	34240.9	19225.7
	34234.1	19225.7
	34221.3	19228.0
	34216.6	19229.1
	34188.2	19238.7
	34156.3	19249.5
	34122.1	19261.2
	34107.1	19235.7
	34069.5	19171.3
	34045.1	19129.6
	34027.1	19098.8
	34023.3	19093.4
	34012.8	19082.3
	34005.9	19077.4
	34000.1	19074.4
	33994.2	19071.8
	33987.5	19068.7
	33983.3	19066.3

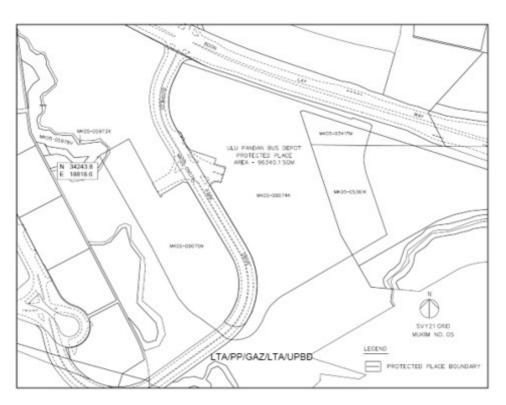
First column	Secon	d column
The Authority	Protec	ted Place
	33979.3	19063.7
	33975.6	19061.1
	33971.9	19058.0
	33968.7	19054.4
	33965.3	19049.6
	33963.6	19046.0
	33961.9	19041.6
	33960.9	19036.7
	33960.2	19032.0
	33959.8	19027.2
	33960.0	19022.3
	33960.8	19018.4
	33962.8	19013.1
	33965.6	19009.1
	33968.8	19005.5
	33973.8	19000.2
	33976.6	18996.4
	33983.8	18986.6
	33993.8	18973.0
	33996.3	18968.9
	33999.6	18964.0
	34000.9	18961.9
	34006.4	18955.3
	34024.4	18939.7
	34026.6	18938.6
	34067.8	18917.3
	34102.4	18899.4

TITE CO	IIPDIII P	,• 1
IHH	HEDULE —	continued
TILL DC.		Commuea

First column	Second	column
The Authority	Protecte	d Place
	34143.5	18875.9
	34172.3	18859.5
	34216.6	18834.1

to the point of commencement.

The boundaries of "ULU PANDAN BUS DEPOT" are more particularly delineated in the Survey Plan No. LTA/PP/GAZ/LTA/UPBD filed in the office of the Deputy Director, Public Transport Security Division, Land Transport Authority of Singapore, a copy of which is set out below.



First column

Second column

The Authority

Protected Place

2. Managing Director, Go-Ahead Singapore

LOYANG BUS DEPOT

All that area comprised in part of State Land Lots 05157A and 05154V in Mukim No. 31 occupied by "LOYANG BUS DEPOT" containing an area of about 82382.4 square metres and bounded approximately as follows:

Commencing at the westernmost corner of the perimeter fence and wall of the State Land Lot 05157A in Mukim No. 31 at a point 38702.8 metres North and 42814.2 metres East of the Singapore Land Authority SVY 21 Datum, the boundaries run along successive lines of coordinates approximately as follows:

Northing	Easting
38702.8	42814.2
38704.7	42812.0
38726.2	42791.4
38739.6	42779.2
38756.4	42765.9
38773.8	42757.8
38789.6	42747.3
38806.2	42733.4
38807.2	42732.5
38810.8	42729.4
38816.9	42725.5
38826.6	42720.0
38849.5	42706.5
38861.9	42699.2
38866.0	42699.4
38870.8	42700.5

THE SCHEDULE — continued

First column	Second column	
The Authority	Protected Place	
38875.	. 4	2702.5
38879.0) 4	2705.4
38882.	. 4	2709.0
38889.9	9 4	2722.1
38896.0) 4	2732.8
38897.9	9 4	2735.7
38901.	5 4	2740.7
38914.	. 4	2758.0
38931.9	9 4	2788.7
38945.:	5 4	2812.1
38966.	4	2848.5
38976	3 4	2866.0
38980.9	3 4	2873.7
38981.	5 4	2875.0
38985.4	4	2881.7
38995.:	5 4	2899.0
39002.2	2 4	2910.2
39010.	. 4	2922.6
39018.3	4	2934.7
39026.	4	2946.2
39034.	. 4	2956.0
39043.3	4	2967.1
39055.8	3 4	2981.5
39072.0	5 4	2999.1
39084.5	5 4	3010.6
39115.2	2 4	3041.9
39128.5	5 4	3054.2

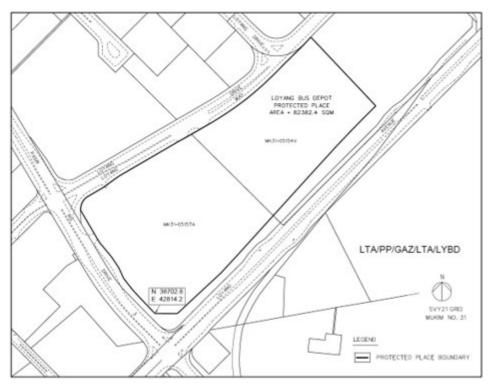
THE SCHEDULE — continued

28

First column	Second column	
The Authority	Protected Place	
39101.	4	43079.9
39035.	8	43141.9
39022.	5	43154.3
39002.	1	43133.8
38983.	3	43115.4
38962.	5	43095.6
38923.	6	43060.0
38886.	2	43026.1
38861.	4	43003.5
38817.	0	42963.1
38792.	1	42940.5
38765.	6	42916.1
38731.	4	42879.2
38703.	5	42849.3
38702.	6	42847.3

to the point of commencement.

The boundaries of "LOYANG BUS DEPOT" are more particularly delineated in the Survey Plan No. LTA/PP/GAZ/LTA/LYBD filed in the office of the Deputy Director, Public Transport Security Division, Land Transport Authority of Singapore, a copy of which is set out below.



First column

Second column

The Authority

Protected Place

3. Managing Director, Tower Transit Singapore

(1) BULIM BUS DEPOT

All that area comprised in part of State Land Lots 02035X, 02001A, 01498C, 01478N, 01379M and 01377L in Mukim No. 09 occupied by "BULIM BUS DEPOT" containing an area of about 98282.2 square metres and bounded approximately as follows:

Commencing at the westernmost corner of the perimeter fence and wall of the State Land Lot 01498C in Mukim No. 09 at a point 38121.2 metres North and 13602.1 metres East of the Singapore Land Authority SVY 21 Datum, the boundaries run along successive lines of coordinates approximately as follows:

Northing	Easting
38121.2	13602.1
38188.5	13678.9
38191.7	13682.6
38199.5	13691.8
38210.0	13705.1
38219.9	13719.0
38230.4	13735.3
38241.1	13754.4
38248.5	13769.7
38253.6	13780.9
38257.1	13789.9
38261.2	13801.3
38265.1	13815.4
38268.2	13829.5
38269.9	13839.2

THE SCHEDULE — continued

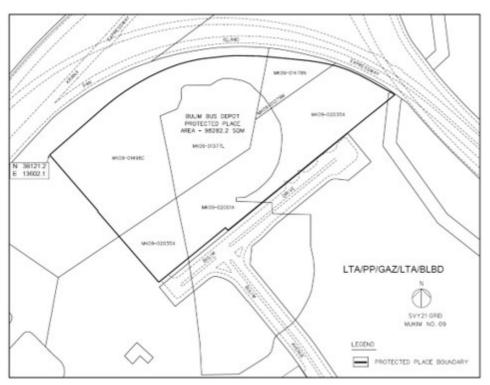
First column	Second column
The Authority	Protected Place
38273.7	13874.0
38274.4	13888.9
38273.8	13925.1
38272.2	13943.5
38270.3	13963.0
38268.6	13980.7
38266.4	14002.4
38264.7	14014.4
38261.9	14028.8
38258.1	14045.0
38254.2	14056.4
38250.5	14065.9
38244.5	14079.4
38236.4	14094.6
38228.2	14109.3
38222.9	14118.5
38217.7	14127.7
38214.1	14133.9
38206.6	14124.7
38191.4	14105.9
38173.7	14083.9
38162.4	14070.1
38161.5	14068.9
38152.2	14057.6
38141.0	14043.9
38134.2	14035.5
38128.0	14027.9

First column	Second column	
The Authority	Protected Place	
38	116.7	14013.8
38	115.3	14012.1
38	114.5	14011.1
38	105.4	14000.0
38	097.0	13989.8
38	093.0	13984.9
38	079.8	13968.7
38	076.5	13964.7
38	067.4	13953.6
38	012.2	13886.0
38	004.6	13876.6
38	008.8	13873.1
37	973.3	13829.7
37	937.1	13785.4
37	927.4	13773.6
37	924.7	13770.2
37	954.1	13744.7
37	990.6	13713.2
38	033.8	13676.0
38	034.5	13676.8
38	080.5	13637.0

to the point of commencement.

The boundaries of "BULIM BUS DEPOT" are more particularly delineated in the Survey Plan No. LTA/PP/GAZ/LTA/BLBD filed in the office of the Deputy Director, Public Transport Security Division, Land Transport Authority of Singapore, a copy of which is set out below.

THE SCHEDULE — continued



First column

Second column

The Authority

Protected Place

Managing Director, Tower Transit Singapore

(2) MANDAI BUS DEPOT

All that area comprised in part of State Land Lots 04119C, 05669K and 05668A in Mukim No. 13 occupied by "MANDAI BUS DEPOT" containing an area of about 110404.0 square metres and bounded approximately as follows:

Commencing at the westernmost corner of the perimeter fence and wall of the Land Lot in part of State Land Lots 04119C, 05669K and 05668A in Mukim No. 13 at a point 44392.1 metres North and 23981.7 metres East of the Singapore Land Authority SVY 21 Datum, the boundaries run along successive lines of coordinates approximately as follows:

Northing	Easting
44392.1	23981.7
44404.0	23984.9
44415.6	23988.5
44427.2	23992.7
44438.5	23997.3
44449.6	24002.4
44460.5	24007.9
44471.2	24013.9
44481.6	24020.3
44491.8	24027.2
44501.6	24034.4
44511.2	24042.1
44520.4	24050.1
44529.3	24058.6
44537.8	24067.4

THE SCHEDULE — continued

First column	Second column
The Authority	Protected Place
44545.9	24076.5
44553.7	24085.9
44561.1	24095.7
44568.0	24105.8
44574.5	24116.1
44580.6	24126.7
44581.4	24128.7
44581.5	24130.7
44581.0	24132.7
44580.0	24134.5
44467.0	24280.5
44467.6	24306.7
44470.6	24305.9
44471.0	24325.5
44470.9	24330.8
44470.5	24336.0
44469.7	24341.2
44468.5	24346.3
44467.0	24351.3
44465.1	24356.2
44462.9	24361.0
44460.3	24365.5
44472.0	24374.5
44472.3	24374.7
44462.7	24386.3
44449.1	24402.2
44441.7	24410.5

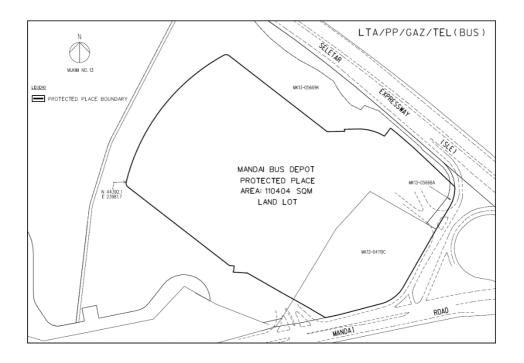
First column	A	Second column	
The Authority]	Protected Place	
	44431.4		24421.6
	44416.9		24436.8
	44392.2		24462.9
	44385.4		24470.1
	44381.8		24470.3
	44372.8		24469.4
	44364.1		24466.9
	44355.9		24462.9
	44322.0		24442.6
	44235.1		24393.0
	44228.4		24388.2
	44222.6		24382.2
	44218.1		24376.3
	44214.3		24369.3
	44211.8		24363.0
	44194.9		24298.4
	44190.6		24277.9
	44199.2		24263.1
	44202.3		24257.7
	44202.4		24257.8
	44213.8		24237.9
	44217.9		24230.4
	44224.7		24218.1
	44257.0		24161.6
	44257.0		24161.4
	44256.9		24161.5
	44258.2		24140.3

THE SCHEDULE — continued

First column	Second column	
The Authority	Protected Place	
	44260.4	24141.6
	44267.4	24142.1
	44267.9	24135.1
	44384.8	23984.2
	44386.3	23982.8
	44388.1	23981.9
	44390.1	23981.5

to the point of commencement.

The boundaries of "MANDAI BUS DEPOT" are more particularly delineated in the Survey Plan No. LTA/PP/GAZ/TEL(BUS) filed in the office of the Deputy Director, Public Transport Security Division, Land Transport Authority of Singapore, a copy of which is set out below.



First column

Second column

The Authority

Protected Place

4. President, Roads, SMRT Buses Ltd

(1) KRANJI BUS DEPOT

All that area comprised in Land Lot 00920W in Mukim No. 11 occupied by "KRANJI BUS DEPOT" containing an area of about 25482.5 square metres and bounded approximately as follows:

Commencing at the south-westernmost corner of the perimeter fence and wall of the Land Lot 00920W in Mukim No. 11 at a point 46116.334 metres North and 19307.580 metres East of the Singapore Land Authority SVY 21 Datum, the boundaries run along successive lines of coordinates approximately as follows:

Northing	Easting
46116.334	19307.580
46128.546	19304.989
46145.156	19301.805
46161.864	19298.840
46178.611	19296.104
46195.339	19293.607
46207.344	19291.901
46185.459	19183.908
46145.646	19050.105
46094.050	19032.143
46003.652	19000.671
46002.725	19002.976
46046.248	19032.774
46057.760	19070.344
46098.820	19208.959

First column

Second column

The Authority

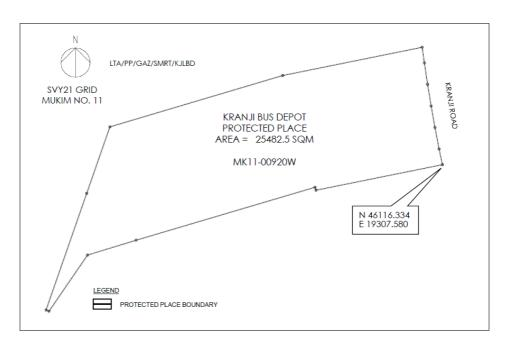
Protected Place

46096.522

19209.687

to the point of commencement.

The boundaries of "KRANJI BUS DEPOT" are more particularly delineated in the Survey Plan No. LTA/PP/GAZ/SMRT/KJBD filed in the office of the Deputy Director, Public Transport Security Division, Land Transport Authority of Singapore, a copy of which is set out below.



S 196/2021 40

THE SCHEDULE — continued

First column

Second column

The Authority

Protected Place

President, Roads, SMRT Buses Ltd

(2) WOODLANDS BUS DEPOT

All that area comprised in Land Lot 03419P in Mukim No. 13 occupied by "WOODLANDS BUS DEPOT" containing an area of about 25760.4 square metres and bounded approximately as follows:

Commencing at the westernmost corner of the perimeter fence and wall of the Land Lot 03419P in Mukim No. 13 at a point 47954.387 metres North and 23801.634 metres East of the Singapore Land Authority SVY 21 Datum, the boundaries run along successive lines of coordinates approximately as follows:

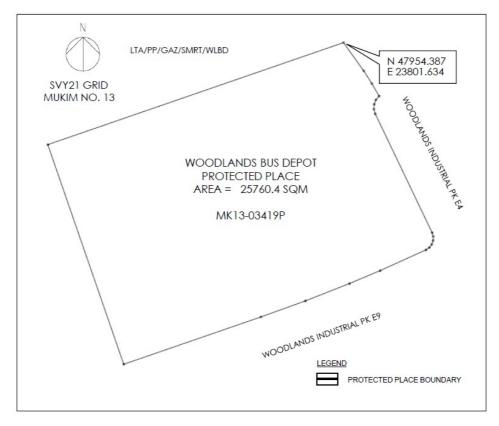
Northing	Easting
47954.387	23801.634
47765.806	23672.908
47793.551	23753.258
47802.976	23779.330
47813.143	23805.121
47820.755	23823.130
47832.866	23849.874
47834.209	23851.846
47836.097	23853.304
47838.345	23854.105
47840.730	23854.169
47843.018	23853.491
47912.610	23820.223
47915.349	23819.431
47918.197	23819.567

First column	Second column		
The Authority	Protecte	Protected Place	
	47920.848	23820.617	
	47923.017	23822.467	
	47930.401	23818.224	
	47937.846	23813.447	
	47894.584	23628.441	

to the point of commencement.

The boundaries of "WOODLANDS BUS DEPOT" are more particularly delineated in the Survey Plan No. LTA/PP/GAZ/SMRT/WLBD filed in the office of the Deputy Director, Public Transport Security Division, Land Transport Authority of Singapore, a copy of which is set out below.

42



Made on 1 December 2020.

PANG KIN KEONG

Permanent Secretary, Ministry of Home Affairs, Singapore.

[SPF/CPS/C/09/10/04; AG/LEGIS/SL/137B/2020/2 Vol. 1]