First published in the Government Gazette, Electronic Edition, on 24 January 2022 at 5 pm.

## No. S 44

# **INFRASTRUCTURE PROTECTION ACT 2017**

# INFRASTRUCTURE PROTECTION (PROTECTED PLACES) ORDER 2022

## ARRANGEMENT OF PARAGRAPHS

## Paragraph

- 1. Citation and commencement
- 2. Premises declared to be protected place
- 3. Revocations The Schedule

In exercise of the powers conferred by sections 14(1) and 19(1) of the Infrastructure Protection Act 2017, the Minister for Home Affairs makes the following Order:

# Citation and commencement

**1.** This Order is the Infrastructure Protection (Protected Places) Order 2022 and comes into operation on 25 January 2022.

# Premises declared to be protected place

2. The premises described in the second column of the Schedule are declared to be a protected place for the purposes of the Act, and the person specified in the first column of that Schedule is designated as the authority of the protected place.

## Revocations

**3.**—(1) The Protected Places Order 2018 (G.N. No. S 132/2018) is revoked.

(2) The Protected Places (No. 5) Order 2018 (G.N. No. S 468/2018) is revoked.

(3) Item 2 of the Schedule to the Infrastructure Protection (Protected Places) (No. 16) Order 2020 (G.N. No. S 999/2020) is deleted.

## THE SCHEDULE

Paragraph 2

First column

Second column Protected Place

The Authority

Commander, Changi Airbase

#### CHANGI AIRBASE (EAST)

All that area comprised in part of Lots 5292P, 5070T, 5202K, 5199V, 5196C and 5322K in Mukim No. 31 occupied by "CHANGI AIRBASE (EAST)" containing the areas in the following items (a) to (d):

(*a*) an area of about 2,737,041.3 square metres and bounded approximately as follows:

Commencing at a point 37,869.655 metres North and 48,425.146 metres East of the Singapore Land Authority SVY 21 Datum, the boundaries run along successive lines of coordinates approximately as follows:

Northing	Easting
37,869.655	48,425.146
37,838.677	48,496.911
37,829.955	48,517.116
37,812.377	48,557.838
37,779.192	48,634.714
37,775.522	48,640.895
37,765.374	48,657.987
37,760.677	48,668.905
37,728.155	48,744.492
37,665.006	48,891.262
37,649.602	48,913.927
37,633.519	48,925.988

First column	Second column	
The Authority	Protected Place	
	37,596.572	48,941.497
	37,570.690	48,945.158
	37,546.860	48,941.789
	37,528.089	48,933.823
	37,169.140	48,781.502
	36,753.561	48,605.149
	36,623.622	48,550.009
	36,319.705	48,420.746
	35,928.856	48,254.509
	35,645.354	48,133.929
	35,192.676	47,941.394
	34,909.439	47,820.927
	34,715.997	47,738.652
	34,395.136	47,601.702
	34,394.963	47,602.109
	34,225.613	48,000.755
	33,733.832	47,791.840
	33,903.861	47,391.597
	33,958.377	47,391.573
	33,960.468	47,386.093
	33,975.670	47,350.276
	34,045.997	47,182.331
	34,096.458	47,061.827
	34,099.329	47,054.278
	34,103.304	47,027.820
	34,103.351	47,104.923
	34,101.782	46,998.343

	THE SCHEDULE — continued	
First column	Second column	
The Authority	Protected Place	e
	34,097.687	46,979.804
	34,090.967	46,962.909
	34,080.649	46,945.257
	34,071.216	46,933.378
	34,053.835	46,916.719
	34,043.504	46,910.119
	34,032.580	46,903.933
	33,779.151	46,796.121
	33,779.059	46,804.219
	32,816.521	46,395.772
	32,831.388	46,363.173
	32,834.058	46,357.318
	32,836.108	46,352.781
	32,851.739	46,359.500
	32,857.009	46,361.765
	33,354.526	46,575.617
	33,379.019	46,517.905
	33,780.381	46,688.295
	34,183.296	46,859.344
	34,326.069	46,919.988
	34,487.141	46,988.404
	34,648.213	47,056.820
	34,795.148	49,119.232
	34,809.285	47,125.237
	34,970.358	47,193.653
	35,131.430	47,262.069

35,292.502

47,330.486

First column	Second column	
The Authority	Protected Place	
	35,453.574	47,398.902
	35,614.646	47,467.318
	35,775.718	47,535.734
	35,936.790	47,604.151
	36,097.862	47,672.567
	36,258.934	47,740.983
	36,420.006	47,809.400
	36,581.078	47,877.816
	36,742.150	47,946.232
	36,903.222	48,014.648
	37,064.294	48,083.065
	37,225.367	48,151.481
	37,386.439	48,219.897
	37,547.511	48,288.314
	37,708.583	48,356.730
	37,846.324	48,415.236

to the point of commencement, excluding all the area contained in Parcel A and Parcel B as described below:

(1) Parcel A

All that area comprised in part of Lot 5070T in Mukim No. 31 containing an area of about 14,128.0 square metres and bounded approximately as follows:

Commencing at a point 36,085.401 metres North and 47,765.655 metres East of the Singapore Land Authority SVY 21 Datum, the boundaries run along successive lines of coordinates approximately as follows:

Northing E

Easting

	THE SCHEDULE — continued	
First column	Second column	
The Authority	Protected Place	
	36,085.401	47,765.655
	36,052.466	47,843.230
	35,996.814	46,819.722
	35,997.384	47,818.387
	35,978.782	47,810.445
	35,991.654	47,779.660
	35,975.755	47,772.921
	35,968.631	47,789.540
	35,917.850	47,767.768
	35,919.584	47,763.687
	35,917.191	47,762.671
	35,918.227	47,760.231
	35,913.624	47,758.277
	35,916.574	47,751.332
	35,902.658	47,745.454
	35,908.552	47,731.498
	35,915.876	47,734.590
	35,924.171	47,714.945
	35,940.522	47,721.841
	35,963.761	47,667.209
	35,965.732	47,661.332
	35,965.771	47,656.630
	35,964.730	47,652.472
	35,963.186	47,649.299

35,960.924

36,005.487

35,958.504

47,646.453

47,644.269

47,664.221

First column	Second column	
The Authority	Protected Place	
	35,999.808	47,663.176
	35,995.781	47,664.136
	35,992.485	47,666.081
	35,989.702	47,668.461
	35,986.577	47,672.958
	35,983.239	47,680.896
	35,980.659	47,687.321
	35,979.539	47,693.483
	35,979.725	47,698.437
	35,980.561	47,703.793
	35,985.211	47,710.994
	36,002.706	47,726.790
	36,047.723	47,748.895
	36,069.071	47,758.641

to the point of commencement.

(2) Parcel B

All that area comprised in Lot 5222L in Mukim No. 31 containing an area of about 5,709.9 square metres and bounded approximately as follows:

Commencing at a point 34,209.077 metres North and 47,022.058 metres East of the Singapore Land Authority SVY 21 Datum, the boundaries run along successive lines of coordinates approximately as follows:

Northing	Easting
34,209.077	47,022.058
34,139.411	46,992.561
34,143.853	46,982.134

	THE SCHEDULE — continued	
First column	Second column	
The Authority	Protected Place	
	34,107.697	46,966.889
	34,105.493	46,961.452
	34,103.357	46,956.687
	34,101.033	46,952.008
	34,098.488	46,947.399
	34,095.810	46,942.929
	34,092.956	46,938.541
	34,089.938	46,934.266
	34,087.139	46,930.770
	34,086.171	46,929.132
	34,085.895	46,928.375
	34,085.787	46,927.681
	34,085.805	46,926.708
	34,085.998	46,925.880
	34,086.867	46,924.770
	34,087.666	46,924.258
	34,088.808	46,923.773
	34,089.401	46,923.619
	34,090.349	46,923.551
	34,091.780	46,923.851
	34,132.070	46,940.833
	34,160.170	46,952.404
	34,214.054	46,975.155
	34,228.470	46,981.335
	34,230.185	46,982.572
	34,231.698	46,984.044

34,232.974

46,985.730

*First column* The Authority

Second column	
Protected Place	
34,233.989	46,987.582
34,234.717	46,989.567
34,235.142	46,991.636
34,235.257	46,993.746
34,235.064	46,995.851
23,234.554	46,997.902
34,229.581	47,010.041
34,216.465	47,004.515

to the point of commencement.

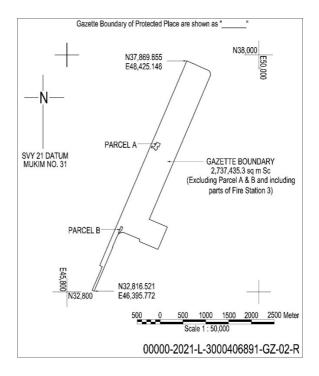
The boundaries of item (*a*) of "CHANGI AIRBASE (EAST)" are more particularly delineated, and the total area of items (*a*) to (*d*) of "CHANGI AIRBASE (EAST)" are as specified, in the Survey Plan No. 00000-2021-L-3000406891-GZ-02-R set out below.

First column

The Authority

Second column

Protected Place



(*b*) an area of about 25.0 square metres occupied by "Fire Station 3 (M&E Room at 1st Storey)" and bounded approximately as follows:

Commencing at a point 35,921.433 metres North and 47,741.059 metres East of the Singapore Land Authority SVY 21 Datum, the boundaries run along successive lines of coordinates approximately as follows:

Northing	Easting
35,921.433	47,741.059
35,923.708	47,742.004
35,919.756	47,751.358
35,719.756	47,750.396

to the point of commencement.

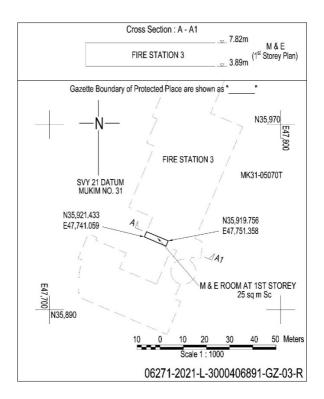
First column

The Authority

Second column

Protected Place

The boundaries of "Fire Station 3 (M&E Room at 1st Storey)" are more particularly delineated in the Survey Plan No. 06271-2021-L-3000406891-GZ-03-R set out below.



(c) an area of about 140.0 square metres occupied by "Fire Station 3 (Auditorium at 2nd Storey)" and bounded approximately as follows:

Commencing at a point 35,921.433 metres North and 47,741.059 metres East of the Singapore Land Authority SVY 21 Datum, the boundaries run along successive lines of coordinates approximately as follows:

Northing	Easting
35,921.433	47,741.059

First column	Second column		
The Authority	Protected Pla	Protected Place	
	35,927.283	47,743.548	
	35,926.531	47,745.295	
	35,927.996	47,745.915	
	35,921.428	47,761.416	
	35,917.050	47,759.561	
	35,917.262	47,759.059	
	35,916.337	47,758.656	
	35,917.105	47,756.860	
	35,915.080	47,755.998	

to the point of commencement.

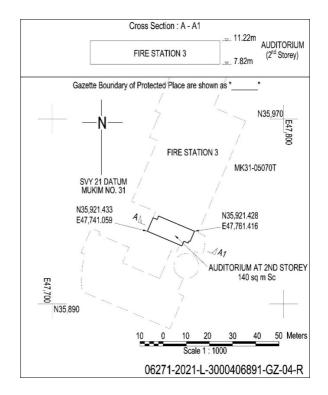
The boundaries of "Fire Station 3 (Auditorium at 2nd Storey)" are more particularly delineated in the Survey Plan No. 06271-2021-L-3000406891-GZ-04-R set out below.

First column

The Authority

## Second column

Protected Place



(*d*) an area of about 229.0 square metres occupied by "Fire Station 3 (Roof at 3rd Storey)" and bounded approximately as follows:

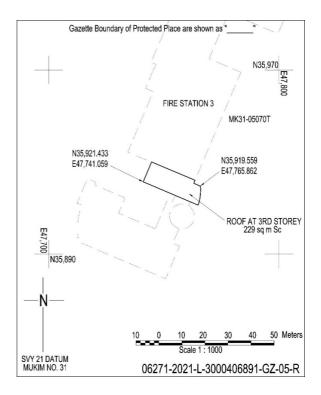
Commencing at a point 35,921.433 metres North and 47,741.059 metres East of the Singapore Land Authority SVY 21 Datum, the boundaries run along successive lines of coordinates approximately as follows:

Northing	Easting
35,921.433	47,741.059
35,930.063	47,744.709
35,922.094	47,763.579
35,920.760	47,763.017

First column	Second column	
The Authority	Protected Place	
	35,919.559	47,765.862
	35,918.566	47,765.984
	35,917.366	47,766.016
	35,915.570	47,765.890
	35,913.788	47,765.639
	35,912.049	47,765.176
	35,911.314	47,764.861

to the point of commencement.

The boundaries of "Fire Station 3 (Roof at 3rd Storey)" are more particularly delineated in the Survey Plan No. 06271-2021-L3000406891-GZ-05-R set out below.



Made on 17 January 2022.

# PANG KIN KEONG Permanent Secretary, Ministry of Home Affairs, Singapore.

[SPF/CPS/C/09/12/09; AG/LEGIS/SL/137B/2020/2 Vol. 10]