First published in the Government Gazette, Electronic Edition, on 30 January 2024 at 5 pm.

# No. S 51

## **INFRASTRUCTURE PROTECTION ACT 2017**

# INFRASTRUCTURE PROTECTION (PROTECTED PLACES) (NO. 8) ORDER 2024

#### ARRANGEMENT OF PARAGRAPHS

# Paragraph

- 1. Citation and commencement
- 2. Premises declared to be protected places
- 3. Revocations
  The Schedule

In exercise of the powers conferred by sections 14(1) and 19(1) of the Infrastructure Protection Act 2017, the Minister for Home Affairs makes the following Order:

## Citation and commencement

1. This Order is the Infrastructure Protection (Protected Places) (No. 8) Order 2024 and comes into operation on 31 January 2024.

# Premises declared to be protected places

2. The premises described in the second column of the Schedule are declared to be protected places for the purposes of the Act, and the person specified in the first column of that Schedule is designated as the authority of the corresponding protected place.

# Revocations

- **3.**—(1) In the Protected Places (No. 8) Order 2012 (G.N. No. S 453/2012), in the Schedule, delete items (23) and (27).
- (2) In the Protected Places (No. 5) Order 2013 (G.N. No. S 306/2013), in the Schedule, delete item (17).
- (3) In the Protected Places (No. 7) Order 2013 (G.N. No. S 308/2013), in the Schedule, delete items (2) and (12).
- (4) In the Protected Places (No. 9) Order 2013 (G.N. No. S 310/2013), in the Schedule, delete item (8).
- (5) In the Protected Places (No. 10) Order 2013 (G.N. No. S 311/2013), in the Schedule, delete item (16).
- (6) In the Protected Places (No. 4) Order 2014 (G.N. No. S 389/2014), in the Schedule, delete item (3).
- (7) In the Protected Places (No. 6) Order 2018 (G.N. No. S 469/2018), in the Schedule, delete item (2).
- (8) Revoke the Protected Places (No. 12) Order 2018 (G.N. No. S 812/2018).

# THE SCHEDULE

Paragraph 2

First column

The Authority

 Chief Executive Officer, SP PowerGrid Ltd Second column

Protected Place

#### SENOKO BUILDING

All that area comprised in part of Lot 05269N in Mukim No. 13 occupied by "SENOKO BUILDING" containing an area of about 603.3 square metres and bounded approximately as follows:

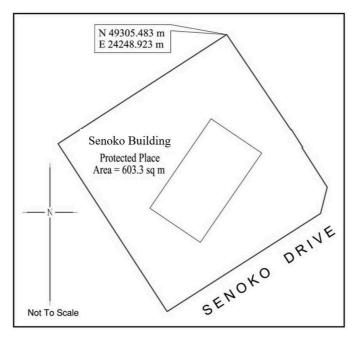
Commencing at a point 49305.483 metres North and 24248.923 metres East of the Singapore Land Authority SVY 21 Datum, the boundaries run along successive lines of coordinates approximately as follows:

Northing	Easting
49305.483	24248.923
49293.944	24231.187
49292.109	24228.367
49291.046	24229.055
49279.739	24236.369
49271.548	24241.662
49283.569	24260.376
49286.793	24261.186
49291.636	24258.110
49291.690	24258.195
49291.940	24258.029
49293.638	24256.955
49293.887	24256.797
49293.847	24256.737

to the point of commencement.

The boundaries of "SENOKO BUILDING" are more particularly delineated in the Survey Plan set out below.

THE SCHEDULE — continued



First column

The Authority

Chief Executive Officer, SP PowerGrid Ltd Second column

Protected Place

## SENOKO TROUGH

All that area comprised in part of Lot 06569N in Mukim No. 13 occupied by "SENOKO TROUGH" containing an area of about 914.9 square metres and bounded approximately as follows:

Commencing at a point 49308.371 metres North and 24256.717 metres East of the Singapore Land Authority SVY 21 Datum, the boundaries run along successive lines of coordinates approximately as follows:

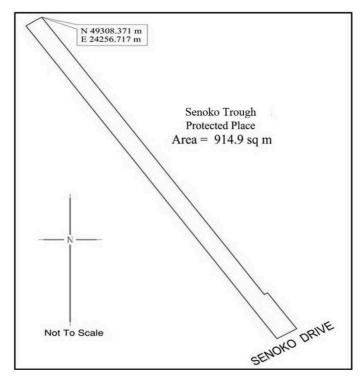
Northing	Easting
49308.371	24256.717
49306.804	24257.722
49286.542	24270.716
49263.509	24285.468
49240.492	24300.248

THE SCHEDULE — continued

First column	Second	column
The Authority	Protected Place	
	49217.486	24315.023
	49198.575	24327.122
	49198.626	24327.201
	49198.710	24327.136
	49199.192	24328.059
	49199.257	24328.161
	49186.728	24336.254
	49185.661	24336.983
	49185.072	24337.376
	49181.094	24331.124
	49195.306	24322.012
	49207.879	24313.951
	49220.451	24305.904
	49235.106	24296.489
	49249.763	24287.092
	49266.505	24279.337
	49279.067	24268.287
	49287.454	24262.944
	49297.927	24256.235
	49304.929	24251.726
	49307.287	24255.026

The boundaries of "SENOKO TROUGH" are more particularly delineated in the Survey Plan set out below.

THE SCHEDULE — continued



First column

The Authority

3. Chief Executive Officer, SP PowerGrid Ltd

Second column

Protected Place

## SENTOSA SUBSTATION

All that area comprised in part of Lot 02845K in Mukim No. 34 occupied by "SENTOSA SUBSTATION" containing an area of about 3622.1 square metres and bounded approximately as follows:

Commencing at a point 25680.120 metres North and 27794.115 metres East of the Singapore Land Authority SVY 21 Datum, the boundaries run along successive lines of coordinates approximately as follows:

Northing	Easting
25680.120	27794.115
25680.129	27794.020
25669.189	27792.874

THE SCHEDULE — continued

First column	Second	column
The Authority	Protecte	ed Place
	25666.714	27792.761
	25654.259	27791.634
	25654.097	27791.620
	25654.101	27791.573
	25647.099	27790.941
	25646.963	27790.941
	25646.963	27790.814
	25641.749	27790.334
	25641.737	27790.489
	25639.140	27790.252
	25634.177	27789.800
	25629.493	27840.512
	25629.213	27843.021
	25629.139	27845.458
	25629.206	27845.458
	25629.206	27845.514
	25629.126	27846.523
	25629.122	27846.567
	25629.074	27846.563
	25625.884	27881.010
	25625.879	27881.064
	25625.929	27881.063
	25646.253	27882.816
	25656.107	27883.641
	25656.146	27883.644
	25656.151	27883.586
	25659.443	27846.114

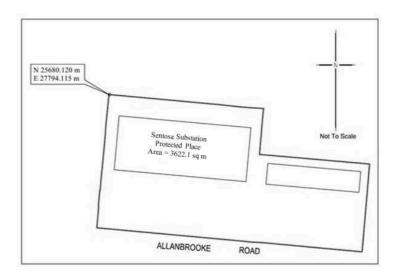
THE SCHEDULE — continued

8

First column	Second	column
The Authority	Protecte	ed Place
	25659.430	27845.781
	25673.406	27846.948
	25675.288	27847.199
	25675.348	27847.207
	25675.351	27847.148
	25675.471	27844.654
	25675.828	27839.670
	25676.619	27832.239

to the point of commencement.

The boundaries of "SENTOSA SUBSTATION" are more particularly delineated in the Survey Plan set out below.



First column

The Authority

4. Chief Executive
Officer,
SP PowerGrid Ltd

Second column

Protected Place

## SERANGOON NORTH SUBSTATION

All that area comprised in part of Lot 16100K in Mukim No. 18 occupied by "SERANGOON NORTH SUBSTATION" containing an area of about 4395.9 square metres and bounded approximately as follows:

Commencing at a point 39816.899 metres North and 32274.646 metres East of the Singapore Land Authority SVY 21 Datum, the boundaries run along successive lines of coordinates approximately as follows:

Northing	Easting
39816.899	32274.646
39769.478	32271.554
39769.481	32271.504
39768.923	32271.466
39762.799	32271.047
39762.240	32271.011
39762.235	32271.090
39759.112	31170.887
39757.577	32295.238
39755.686	32325.029
39754.315	32346.764
39754.311	32346.836
39754.381	32346.840
39777.479	32348.382
39799.323	32349.832
39809.249	32350.450
39811.731	32350.605

S 51/2024 10

THE SCHEDULE — continued

First column

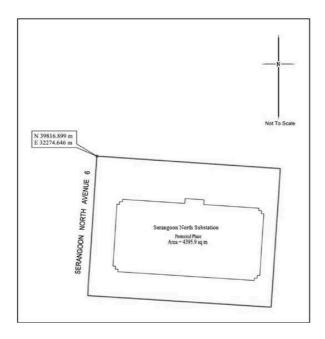
Second column

The Authority

Protected Place

to the point of commencement.

The boundaries of "SERANGOON NORTH SUBSTATION" are more particularly delineated in the Survey Plan set out below.



First column

The Authority

5. Chief Executive Officer, SP PowerGrid Ltd Second column

Protected Place

#### SIMS AVENUE SUBSTATION

All that area comprised in part of Lots 04909A, 05145N, 08587X, 10018V and 10021V in Mukim No. 24 occupied by "SIMS AVENUE SUBSTATION" containing an area of about 3838.8 square metres and bounded approximately as follows:

Commencing at a point 32900.348 metres North and 32657.241 metres East of the Singapore Land Authority SVY 21 Datum, the boundaries run along successive lines of coordinates approximately as follows:

Northing	Easting
32900.348	32657.241
32900.496	32657.456
32902.654	32660.650
32910.126	32671.590
32935.452	32709.089
32940.396	32716.307
32959.037	32743.521
32938.901	32750.513
32925.735	32755.074
32913.677	32759.232
32904.291	32762.515
32893.303	32766.374
32891.342	32761.778
32891.668	32761.665
32899.150	32759.271
32903.882	32757.746
32910.937	32755.458

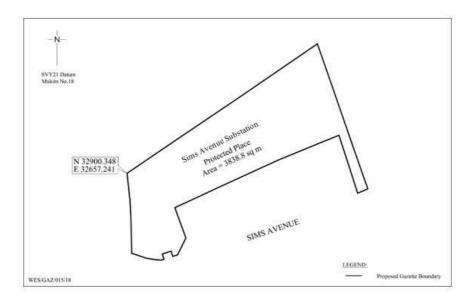
1 11 11	~1 'F	4 H I NI II	H	continued
11112	$\circ$	HEDUL		Communea

First column	Second	column
The Authority	Protecte	ed Place
	32917.594	32753.289
	32917.600	32753.279
	32916.881	32751.484
	32916.115	32749.620
	32913.744	32743.770
	32909.896	32734.394
	32906.318	32725.656
	32893.552	32697.785
	32890.042	32690.300
	32887.327	32684.433
	32885.967	32681.484
	32884.778	32678.937
	32882.658	32679.685
	32871.176	32683.865
	32871.069	32683.901
	32867.098	32681.977
	32863.359	32680.091
	32862.690	32677.978
	32865.062	32677.243
	32863.794	32673.224
	32861.446	32674.005
	32860.999	32672.692
	32861.221	32670.031
	32861.888	32665.896
	32863.022	32662.633
	32864.124	32659.321
	32869.207	32659.237

THE SCHEDULE — continued

First column	Second	column
The Authority	Protected Place	
	32874.995	32659.113
	32880.717	32658.988
	32888.666	32658.526
	32896.007	32657.729

The boundaries of "SIMS AVENUE SUBSTATION" are more particularly delineated in the Survey Plan set out below.



14

First column

Second column

The Authority

Protected Place

6. Chief Executive
Officer,
SP PowerGrid Ltd

#### SOXAL SUBSTATION

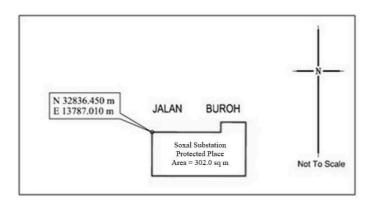
All that area comprised in part of Lot 03939V in Mukim No. 6 occupied by "SOXAL SUBSTATION" containing an area of about 302 square metres and bounded approximately as follows:

Commencing at a point 32836.450 metres North and 13787.010 metres East of the Singapore Land Authority SVY 21 Datum, the boundaries run along successive lines of coordinates approximately as follows:

Northing	Easting
32836.450	13787.010
32824.896	13786.991
32824.840	13811.554
32839.095	13811.609
32839.121	13805.071
32836.446	13805.037

to the point of commencement.

The boundaries of "SOXAL SUBSTATION" are more particularly delineated in the Survey Plan set out below.



First column

The Authority

7. Chief Executive Officer, SP PowerGrid Ltd Second column

Protected Place

## ST. JAMES SUBSTATION

All that area comprised in part of Lot 01305X in Town Subdivision No. 23 occupied by "ST. JAMES SUBSTATION" containing an area of about 2576.6 square metres and bounded approximately as follows:

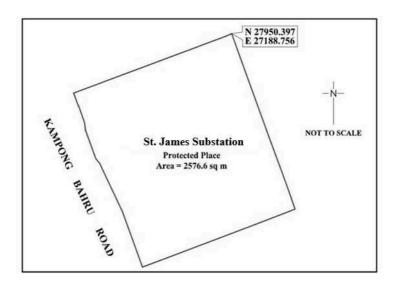
Commencing at a point 27950.397 metres North and 27188.756 metres East of the Singapore Land Authority SVY 21 Datum, the boundaries run along successive lines of coordinates approximately as follows:

Northing	Easting
27950.397	27188.756
27942.726	27191.559
27925.364	27197.988
27920.934	27199.624
27911.270	27203.280
27906.297	27205.116
27900.432	27207.206
27896.357	27196.401
27887.973	27173.771
27883.925	27162.784
27899.818	27156.908
27911.831	27151.100
27914.749	27149.222
27922.965	27146.162
27925.033	27145.927
27929.815	27144.211
27929.764	27144.130

THE SCHEDULE — continued

First column	Second	column
The Authority	Protecte	ed Place
	27933.471	27142.730
	27936.582	27151.325
	27938.342	27156.109
	27941.000	27163.407
	27943.383	27169.886
	27945.748	27176.413
	27947.183	27180.301
	27949.763	27187.355

The boundaries of "ST. JAMES SUBSTATION" are more particularly delineated in the Survey Plan set out below.



First column

Second column

The Authority

Protected Place

8. Chief Executive
Officer,
SP PowerGrid Ltd

#### STAMFORD SUBSTATION

All that area comprised in part of Lot 00371K in Town Subdivision No. 11 occupied by "STAMFORD SUBSTATION" containing an Area (A) of about 178.8 square metres and Area (B) of about 40.7 square metres.

Area (A) is bounded approximately as follows:

Commencing at a point 30806.663 metres North and 30014.103 metres East of the Singapore Land Authority SVY 21 Datum, the boundaries run along successive lines of coordinates approximately as follows:

Northing	Easting
30806.663	30014.103
30802.470	30021.453
30802.742	30021.606
30802.278	30022.430
30802.055	30022.304
30798.035	30029.294
30798.315	30029.451
30798.078	30029.864
30789.179	30024.847
30798.007	30009.187

to the point of commencement.

Area (B) is bounded approximately as follows:

Commencing at a point 30787.231 metres North and 30046.323 metres East of the Singapore Land Authority SVY 21 Datum, the boundaries run along successive lines of coordinates approximately as follows:

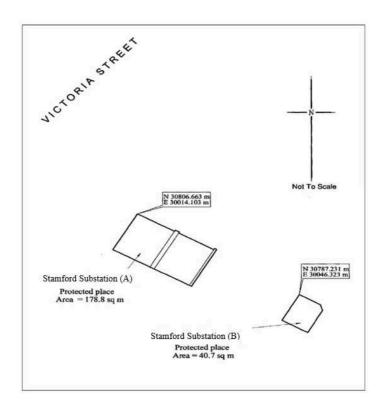
Northing

Easting

THE SCHEDULE — continued

First column	Second	column
The Authority Prote		ed Place
	30787.231	30046.323
	30784.806	30050.538
	30783.439	30050.935
	30778.214	30047.979
	30781.113	30042.853
	30781.935	30043.331
	30784.223	30044.615
	30784.989	30045.049

The boundaries of "STAMFORD SUBSTATION" are more particularly delineated in the Survey Plan set out below.



19

First column

The Authority

9. Chief Executive
Officer,
SP PowerGrid Ltd

Second column

Protected Place

## SUNGEI PANDAN LINK BRIDGE

All that area comprised in Lots 07976N, 05104K, 05206A, 06022X and 08007K in Mukim No. 5 occupied by "SUNGEI PANDAN LINK BRIDGE" containing an area of about 577.5 square metres and bounded approximately as follows:

Commencing at a point 34657.873 metres North and 18669.555 metres East of the Singapore Land Authority SVY 21 Datum, the boundaries run along successive lines of coordinates approximately as follows:

Northing	Easting
34657.873	18669.555
34651.218	18677.047
34648.043	18677.509
34617.557	18713.466
34620.182	18713.234
34614.607	18720.136
34607.411	18721.023
34607.404	18720.972
34607.259	18720.991
34607.271	18721.085
34605.697	18721.302
34605.686	18721.208
34605.550	18721.224
34605.554	18721.261
34599.502	18722.089
34602.480	18718.367
34602.670	18718.537

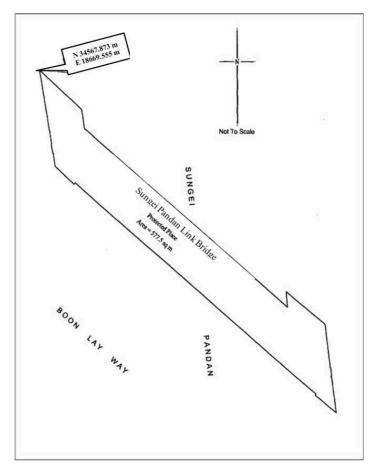
S 51/2024 20

THE SCHEDULE — continued

First column	Second	column
The Authority	Protecte	ed Place
	34605.642	18714.884
	34634.678	18680.609
	34638.809	18675.836
	34638.553	18675.623
	34641.563	18672.312
	34643.652	18671.952
	34643.661	18671.996
	34643.799	18671.965
	34643.778	18671.869
	34645.354	18671.609
	34645.368	18671.690
	34645.505	18671.668
	34645.501	18671.644

to the point of commencement.

The boundaries of "SUNGEI PANDAN LINK BRIDGE" are more particularly delineated in the Survey Plan set out below.



First column

The Authority

Chief Executive
 Officer,
 SP PowerGrid Ltd

Second column

Protected Place

# SUNVIEW DRIVE SUBSTATION

All that area comprised in part of Lot 04833X in Mukim No. 6 occupied by "SUNVIEW DRIVE SUBSTATION" containing an area of about 3369.8 square metres and bounded approximately as follows:

Commencing at a point 32999.943 metres North and 13233.213 metres East of the Singapore Land Authority SVY 21 Datum, the boundaries run along successive lines of coordinates approximately as follows:

THE SCHEDULE — continued

First column	Secon	nd column
The Authority	Protected Place	
	Northing	Easting
	32999.943	13233.213
	32997.572	13243.063
	32988.749	13280.004
	32988.665	13280.073
	32987.991	13280.526
	32987.818	13280.253
	32988.248	13279.954
	32987.657	13278.960
	32985.429	13280.446
	32986.081	13281.415
	32986.573	13281.080
	32986.754	13281.358
	32954.916	13302.771
	32948.013	13292.440
	32942.680	13284.484
	32938.670	13278.499
	32938.337	13278.000
	32935.944	13274.527
	32937.951	13265.400
	32938.111	13264.691
	32939.309	13244.145
	32939.946	13233.391
	32941.549	13226.528

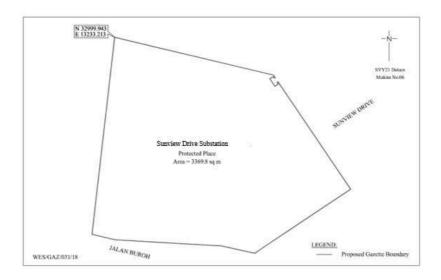
First column

Second column

The Authority

Protected Place

The boundaries of "SUNVIEW DRIVE SUBSTATION" are more particularly delineated in the Survey Plan set out below.



S 51/2024 24

## THE SCHEDULE — continued

First column

Second column

The Authority

Protected Place

11. Chief Executive
Officer,
SP PowerGrid Ltd

#### SUNVIEW WAY SUBSTATION


All that area comprised in part of Lot 04832N in Mukim No. 6 occupied by "SUNVIEW WAY SUBSTATION" containing an area of about 3502.9 square metres and bounded approximately as follows:

Commencing at a point 33489.166 metres North and 13540.682 metres East of the Singapore Land Authority SVY 21 Datum, the boundaries run along successive lines of coordinates approximately as follows:

Northing	Easting
33489.166	13540.682
33481.983	13603.187
33425.438	13593.169
33431.912	13536.773
33433.518	13536.930
33433.818	13534.295
33471.861	13538.682

to the point of commencement.

The boundaries of "SUNVIEW WAY SUBSTATION" are more particularly delineated in the Survey Plan set out below.



Made on 22 January 2024.

PANG KIN KEONG Permanent Secretary, Ministry of Home Affairs, Singapore.

[SPF/CPS/C/09/02/03; AG/LEGIS/SL/137B/2020/2 Vol. 15]