First published in the Government Gazette, Electronic Edition, on 15 July 2021 at 5 pm.

## No. S 518

# INFRASTRUCTURE PROTECTION ACT 2017 (ACT 41 OF 2017)

# INFRASTRUCTURE PROTECTION (PROTECTED PLACES) (NO. 8) ORDER 2021

## ARRANGEMENT OF PARAGRAPHS

Paragraph

- 1. Citation and commencement
- 2. Premises declared to be protected places The Schedule

In exercise of the powers conferred by section 14(1) of the Infrastructure Protection Act 2017, the Minister for Home Affairs makes the following Order:

# Citation and commencement

**1.** This Order is the Infrastructure Protection (Protected Places) (No. 8) Order 2021 and comes into operation on 16 July 2021.

## Premises declared to be protected places

2. The premises described in the second column of the Schedule are declared to be protected places for the purposes of the Act, and the person specified in the first column of that Schedule is designated as the authority of the corresponding protected place.

# THE SCHEDULE

Paragraph 2

First column

The Authority

1. Head, MINDEF Human Resource Department Second column

Protected Place

## 2 BUKIT MERAH CENTRAL #04-07

All that area comprised in part of Lot 01837V in Mukim No. 1 occupied by "2 BUKIT MERAH CENTRAL #04-07" containing an area of about 1,102 square metres and bounded approximately as follows:

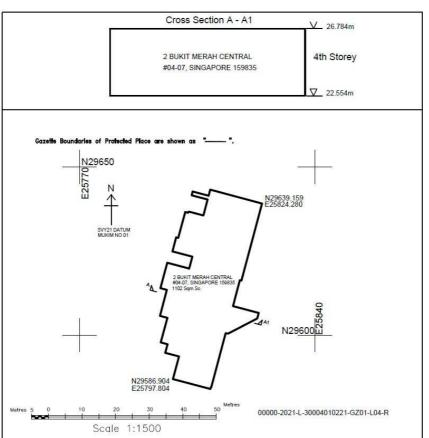
Commencing at a point 29,639.159 metres North and 25,824.280 metres East of the Singapore Land Authority SVY 21 Datum, the boundaries run along successive lines of coordinates approximately as follows:

Northing	Easting
29,639.159	25,824.280
29,616.220	25,818.176
29,616.350	25,817.704
29,608.631	25,815.640
29,606.567	25,823.321
29,604.966	25,822.889
29,600.431	25,814.151
29,600.582	25,813.484
29,600.353	25,813.423
29,584.451	25,809.195
29,584.484	25,809.073
29,583.945	25,808.916
29,586.904	25,797.804
29,593.642	25,799.591
29,594.725	25,795.505
29,597.252	25,796.172
29,597.800	25,794.171

First column		
The Authority		
	29,605.103	25,796.139
	29,605.708	25,793.926
	29,613.458	25,795.974
	29,613.973	25,794.070
	29,621.541	25,796.086
	29,619.786	25,802.631
	29,623.347	25,803.576
	29,624.887	25,797.633
	29,629.095	25,798.744
	29,628.927	25,799.384
	29,628.993	25,799.401
	29,636.635	25,801.436
	29,636.395	25,802.324
	29,636.787	25,802.436
	29,635.626	25,806.843
	29,640.346	25,808.106
	29,641.617	25,803.341
	29,642.750	25,803.653
	29,641.482	25,808.400
	29,643.313	25,808.890

to the point of commencement.

The boundaries of "2 BUKIT MERAH CENTRAL #04-07" are more particularly delineated in the Survey Plan No. 00000-2021-L-30004010221-GZ01-L04-R filed in the office of the Director, Building and Infrastructure Programme Centre, Defence Science and Technology Agency, Singapore, a copy of which is set out below.



First column

The Authority

2. Head, MINDEF Human Resource Department Second column

Protected Place

#### 2 BUKIT MERAH CENTRAL #05-07

All that area comprised in part of Lot 01837V in Mukim No. 1 occupied by "2 BUKIT MERAH CENTRAL #05-07" containing an area of about 388 square metres and bounded approximately as follows:

Commencing at a point 29,604.420 metres North and 25,814.793 metres East of the Singapore Land Authority SVY 21 Datum, the boundaries run along successive lines of coordinates approximately as follows:

Northing

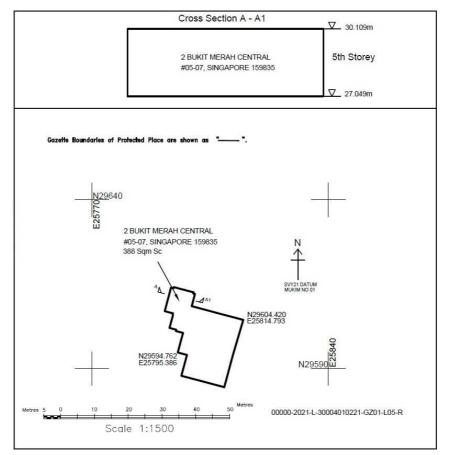
Easting

First column	Second column Protected Place	
The Authority		
	29,604.420	25,814.793
	29,593.867	25,811.699
	29,584.466	25,809.189
	29,586.144	25,802.884
	29,587.862	25,796.451
	29,594.031	25,798.120
	29,594.762	25,795.386
	29,595.842	25,795.675
	29,598.301	25,796.337
	29,600.547	25,796.978
	29,601.110	25,794.859
	29,601.513	25,794.960
	29,602.045	25,792.958
	29,603.849	25,793.438
	29,605.818	25,793.975
	29,605.850	25,793.858
	29,606.338	25,793.993
	29,606.934	25,791.738
	29,606.986	25,791.543
	29,609.475	25,792.207
	29,609.786	25,792.292
	29,612.849	25,793.101
	29,613.978	25,793.400
	29,613.768	25,794.152
	29,614.140	25,794.260
	29,613.991	25,794.842
	29,613.834	25,795.425

Second column Protected Place	
29,613.352	25,797.225
29,613.105	25,798.147
29,612.566	25,800.122
29,612.188	25,800.022
29,612.059	25,800.489
29,610.053	25,799.955
29,608.507	25,799.542
29,608.250	25,800.497
29,607.312	25,804.001
29,606.463	25,807.142
29,605.253	25,811.675
29,604.818	25,813.319
29,604.484	25,814.546
	Protecter 29,613.589 29,613.352 29,613.105 29,612.566 29,612.059 29,612.059 29,610.053 29,608.507 29,608.250 29,607.312 29,606.463 29,605.253 29,604.818

to the point of commencement.

The boundaries of "2 BUKIT MERAH CENTRAL #05-07" are more particularly delineated in the Survey Plan No. 00000-2021-L-30004010221-GZ01-L05-R filed in the office of the Director, Building and Infrastructure Programme Centre, Defence Science and Technology Agency, Singapore, a copy of which is set out below.



First column

Second column Protected Place

The Authority

 Director (Capability Development Department), Service Delivery Division 2 BUKIT MERAH CENTRAL #10-01

All that area comprised in part of Lot 01837V in Mukim No. 1 occupied by "2 BUKIT MERAH CENTRAL #10-01" containing an area of about 779 square metres and bounded approximately as follows:

Commencing at a point 29,687.481 metres North and 25,854.344 metres East of the Singapore Land Authority SVY 21 Datum, the boundaries run along successive lines of coordinates approximately as follows:

Northing

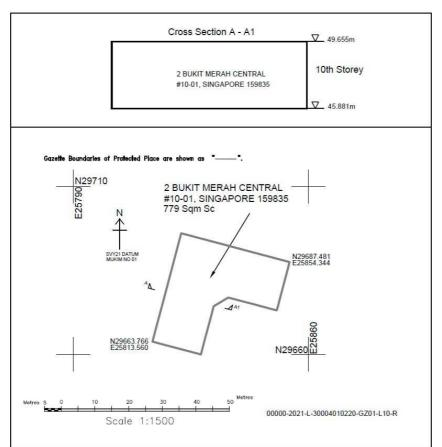
Easting

	THE SCHEDULE — continued	
First column	Second colu	ımn
The Authority	Protected Pl	lace
	29,687.481	25,854.344
	29,685.691	25,853.877
	29,683.789	25,853.374
	29,676.558	25,851.455
	29,674.531	25,850.921
	29,673.437	25,850.635
	29,673.073	25,850.530
	29,673.467	25,849.041
	29,673.880	25,847.473
	29,674.359	25,845.679
	29,674.639	25,844.642
	29,674.977	25,843.368
	29,675.645	25,840.840
	29,675.983	25,839.557
	29,676.252	25,838.543
	29,676.595	25,837.259
	29,676.628	25,837.135
	29,676.815	25,836.422
	29,676.896	25,836.127
	29,676.091	25,834.786
	29,675.123	25,833.144
	29,674.877	25,832.722
	29,674.323	25,831.771
	29,674.104	25,831.714
	29,672.523	25,831.299
	29,670.573	25,830.783
	29,666.754	25,829.773

First column	Second column	
The Authority	Protected Place	
	29,665.849	25,829.536
	29,665.713	25,829.496
	29,664.589	25,829.196
	29,661.296	25,828.329
	29,660.418	25,828.095
	29,659.963	25,827.960
	29,660.051	25,827.599
	29,660.343	25,826.511
	29,660.572	25,825.658
	29,662.023	25,820.150
	29,662.803	25,817.167
	29,663.293	25,815.312
	29,663.766	25,813.560
	29,667.473	25,814.542
	29,676.213	25,816.866
	29,684.355	25,819.022
	29,696.032	25,822.117
	29,692.942	25,833.772

to the point of commencement.

The boundaries of "2 BUKIT MERAH CENTRAL #10-01" are more particularly delineated in the Survey Plan No. 00000-2021-L-30004010220-GZ01-L10-R filed in the office of the Director, Building and Infrastructure Programme Centre, Defence Science and Technology Agency, Singapore, a copy of which is set out below.



[S 734/2023 wef 10/11/2023]

First column

The Authority

4. Director, Nexus

Second column

Protected Place

## 2 BUKIT MERAH CENTRAL #21-01

All that area comprised in part of Lot 01837V in Mukim No. 1 occupied by "2 BUKIT MERAH CENTRAL #21-01" containing an area of about 779 square metres and bounded approximately as follows:

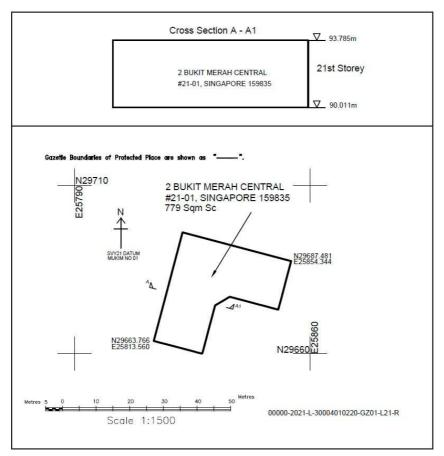
Commencing at a point 29,687.481 metres North and 25,854.344 metres East of the Singapore Land Authority SVY 21 Datum, the boundaries run along successive lines of coordinates approximately as follows:

First column	Second column	
The Authority	Protected Pl	
5	Northing	Easting
	29,687.481	25,854.344
	29,685.691	25,853.877
	29,683.789	25,853.374
	29,676.558	25,851.455
	29,674.531	25,850.921
	29,673.437	25,850.635
	29,673.073	25,850.530
	29,673.467	25,849.041
	29,673.880	25,847.473
	29,674.359	25,845.679
	29,674.639	25,844.642
	29,674.977	25,843.368
	29,675.645	25,840.840
	29,675.983	25,839.557
	29,676.252	25,838.543
	29,676.595	25,837.259
	29,676.628	25,837.135
	29,676.815	25,836.422
	29,676.896	25,836.127
	29,676.091	25,834.786
	29,675.123	25,833.144
	29,674.877	25,832.722
	29,674.323	25,831.771
	29,674.104	25,831.714
	29,672.523	25,831.299
	29,670.573	25,830.783

	THE SCHEDULE — continued	
First column	Second column	
The Authority	Protected Pla	ace
	29,666.754	25,829.773
	29,665.849	25,829.536
	29,665.713	25,829.496
	29,664.589	25,829.196
	29,661.296	25,828.329
	29,660.418	25,828.095
	29,659.963	25,827.960
	29,660.051	25,827.599
	29,660.343	25,826.511
	29,660.572	25,825.658
	29,662.023	25,820.150
	29,662.803	25,817.167
	29,663.293	25,815.312
	29,663.766	25,813.560
	29,667.473	25,814.542
	29,676.213	25,816.866
	29,684.355	25,819.022
	29,696.032	25,822.117
	29,692.942	25,833.772

to the point of commencement.

The boundaries of "2 BUKIT MERAH CENTRAL #21-01" are more particularly delineated in the Survey Plan No. 00000-2021-L-30004010220-GZ01-L21-R filed in the office of the Director, Building and Infrastructure Programme Centre, Defence Science and Technology Agency, Singapore, a copy of which is set out below.



Made on 1 July 2021.

PANG KIN KEONG Permanent Secretary, Ministry of Home Affairs, Singapore.

[SPF/CPS/C/09/12/08; AG/LEGIS/SL/137B/2020/2 Vol. 7]