First published in the Government Gazette, Electronic Edition, on 30 January 2024 at 5 pm.

No. S 52

INFRASTRUCTURE PROTECTION ACT 2017

INFRASTRUCTURE PROTECTION (PROTECTED PLACES) (NO. 9) ORDER 2024

ARRANGEMENT OF PARAGRAPHS

Paragraph

- 1. Citation and commencement
- 2. Premises declared to be protected places
- 3. Revocations
 The Schedule

In exercise of the powers conferred by sections 14(1) and 19(1) of the Infrastructure Protection Act 2017, the Minister for Home Affairs makes the following Order:

Citation and commencement

1. This Order is the Infrastructure Protection (Protected Places) (No. 9) Order 2024 and comes into operation on 31 January 2024.

Premises declared to be protected places

2. The premises described in the second column of the Schedule are declared to be protected places for the purposes of the Act, and the person specified in the first column of that Schedule is designated as the authority of the corresponding protected place.

Revocations

- **3.**—(1) In the Protected Places (No. 8) Order 2012 (G.N. No. S 453/2012), in the Schedule, delete items (3), (16) and (17).
- (2) In the Protected Places (No. 6) Order 2013 (G.N. No. S 307/2013), in the Schedule, delete items (5) to (8).
- (3) In the Protected Places (No. 8) Order 2013 (G.N. No. S 309/2013), in the Schedule, delete item (2).
- (4) In the Protected Places (No. 9) Order 2013 (G.N. No. S 310/2013), in the Schedule, delete item (1).
- (5) In the Protected Places (No. 6) Order 2014 (G.N. No. S 532/2014), in the Schedule, delete item (1).

THE SCHEDULE

Paragraph 2

First column

The Authority

Chief
 Executive
 Officer,
 SP PowerGrid

Ltd

Second column

Protected Place

BUKIT PANJANG SUBSTATION

All that area comprised in part of Lot 03233P in Mukim No. 10 occupied by "BUKIT PANJANG SUBSTATION" containing an area of about 3308.5 square metres and bounded approximately as follows:

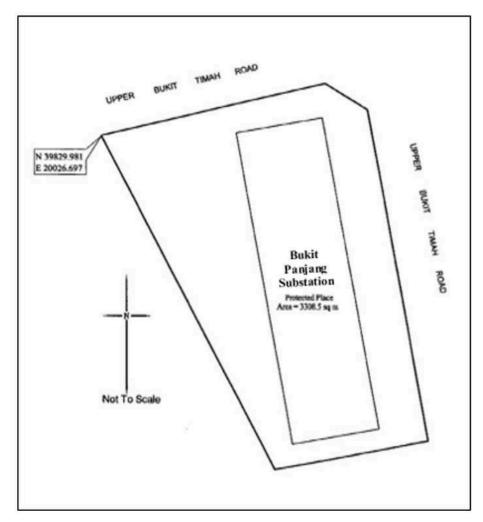
Commencing at a point 39829.981 metres North and 20026.697 metres East of the Singapore Land Authority SVY 21 Datum, the boundaries run along successive lines of coordinates approximately as follows:

Northing	Easting
39829.981	20026.697
39830.075	20026.713
39834.781	20046.440
39836.244	20052.573
39840.940	20072.718
39835.552	20081.350
39835.482	20081.393
39812.748	20085.500
39789.201	20089.675
39766.301	20093.690
39762.493	20073.679
39760.411	20062.220
39779.810	20052.235

to the point of commencement.

The boundaries of "BUKIT PANJANG SUBSTATION" are more particularly delineated in the Survey Plan set out below.

THE SCHEDULE — continued



The Authority

2. Chief
Executive
Officer,
SP PowerGrid
Ltd

Second column

Protected Place

CHANDER SUBSTATION

All that area comprised in part of Lot 01572K in Town Subdivision No. 18 occupied by "CHANDER SUBSTATION" containing an area of about 1571.2 square metres and bounded approximately as follows:

Commencing at a point 32246.192 metres North and 29996.719 metres East of the Singapore Land Authority SVY 21 Datum, the boundaries run along

THE SCHEDULE — continued

77.	1	
Hirct	column	
1 11 31	Column	

Second column

The Authority

Protected Place

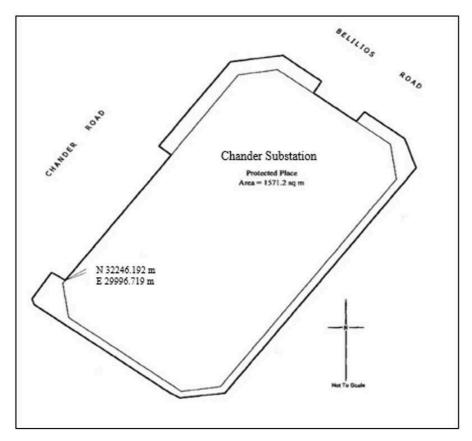
successive lines of coordinates approximately as follows:

Northing	Easting
32246.192	29996.719
32266.565	30011.894
32267.983	30010.140
32281.514	30020.361
32282.534	30027.848
32278.367	30033.333
32277.356	30032.748
32276.492	30032.164
32271.937	30038.280
32272.773	30038.905
32273.460	30039.463
32269.149	30045.182
32264.491	30046.815
32242.643	30030.507
32227.877	30019.449
32227.139	30013.061
32227.910	30011.603
32242.234	29992.293
32243.160	29991.983
32247.494	29994.776
32246.867	29995.811

to the point of commencement.

The boundaries of "CHANDER SUBSTATION" are more particularly delineated in the Survey Plan set out below.

THE SCHEDULE — continued



The Authority

3. Chief
Executive
Officer,
SP PowerGrid
Ltd

Second column

Protected Place

CHANGI COAST SUBSTATION

All that area comprised in part of Lot 04174N in Mukim No. 31 occupied by "CHANGI COAST SUBSTATION" containing an area of about 3103.7 square metres and bounded approximately as follows:

Commencing at a point 39812.623 metres North and 46895.748 metres East of the Singapore Land Authority SVY 21 Datum, the boundaries run along successive lines of coordinates approximately as follows:

 Northing
 Easting

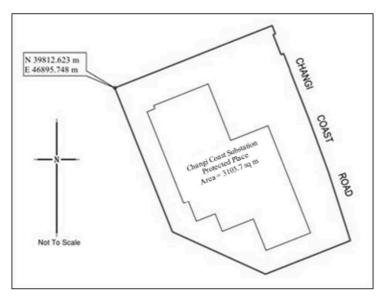
 39812.623
 46895.748

THE SCHEDULE — continued

First column	Second column		
The Authority	Protect	Protected Place	
	39819.165	46912.246	
	39825.692	46928.622	
	39831.066	46942.141	
	39828.668	46943.053	
	39828.588	46943.088	
	39828.369	46942.452	
	39828.047	46942.564	
	39822.480	46944.755	
	39822.780	46945.481	
	39818.061	46947.370	
	39817.654	46947.437	
	39803.924	46952.819	
	39787.770	46958.742	
	39767.497	46965.207	
	39763.086	46954.142	
	39757.602	46940.174	
	39770.120	46912.715	
	39792.535	46903.764	

to the point of commencement.

The boundaries of "CHANGI COAST SUBSTATION" are more particularly delineated in the Survey Plan set out below.



First column

The Authority

4. Chief
Executive
Officer,
SP PowerGrid
Ltd

Second column

Protected Place

CHANGI SOUTH SUBSTATION

All that area comprised in part of Lot 10111K in Mukim No. 27 occupied by "CHANGI SOUTH SUBSTATION" containing an area of about 5454.9 square metres and bounded approximately as follows:

Commencing at a point 36381.198 metres North and 42921.838 metres East of the Singapore Land Authority SVY 21 Datum, the boundaries run along successive lines of coordinates approximately as follows:

Northing	Easting
36381.198	42921.838
36363.229	42921.255
36336.022	42920.335
36309.477	42919.448
36293.786	42918.901
36292.167	42920.715

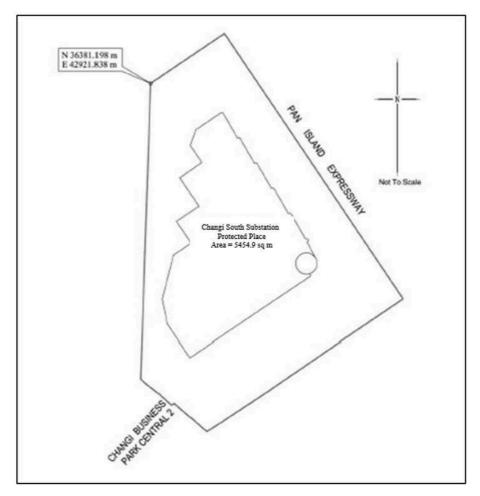
THE SCHEDULE — continued

First column	Second column		
The Authority	Protect	Protected Place	
	36289.321	42924.427	
	36286.171	42927.971	
	36286.071	42928.084	
	36286.622	42928.878	
	36286.445	42929.097	
	36286.389	42929.018	
	36282.473	42933.555	
	36282.406	42933.631	
	36282.476	42933.692	
	36278.264	42938.501	
	36278.306	42938.567	
	36280.894	42942.660	
	36289.889	42956.263	
	36302.367	42974.493	
	36317.311	42996.649	
	36336.873	42983.490	
	36357.986	42969.313	
	36395.973	42943.712	
	36389.065	42933.458	

to the point of commencement.

The boundaries of "CHANGI SOUTH SUBSTATION" are more particularly delineated in the Survey Plan set out below.

THE SCHEDULE — continued



The Authority

5. Chief
Executive
Officer,
SP PowerGrid
Ltd

Second column

Protected Place

CHOA CHU KANG NEW TOWN SUBSTATION

All that area comprised in part of Lot 01936W in Mukim No. 11 occupied by "CHOA CHU KANG NEW TOWN SUBSTATION" containing an area of about 4309.5 square metres and bounded approximately as follows:

Commencing at a point 41321.034 metres North and 18051.665 metres East of the Singapore Land Authority SVY 21 Datum, the boundaries run along

11 S 52/2024

THE SCHEDULE — continued

First column

Second column

The Authority

Protected Place

successive lines of coordinates approximately as follows:

Northing	Easting
41321.034	18051.665
41316.339	18056.177
41310.068	18062.148
41282.869	18060.617
41251.954	18060.210
41232.421	18060.269
41225.404	18047.911
41216.195	18032.357
41223.008	18027.927
41231.852	18022.139
41258.533	18004.700
41279.659	18007.362
41303.567	18010.429
41304.468	18016.446
41305.002	18019.441
41306.303	18025.254
41307.716	18029.557
41309.073	18032.684
41308.793	18032.847
41311.581	18038.751
41311.928	18038.695
41315.035	18044.172
41317.098	18047.006
41319.716	18050.163

First column

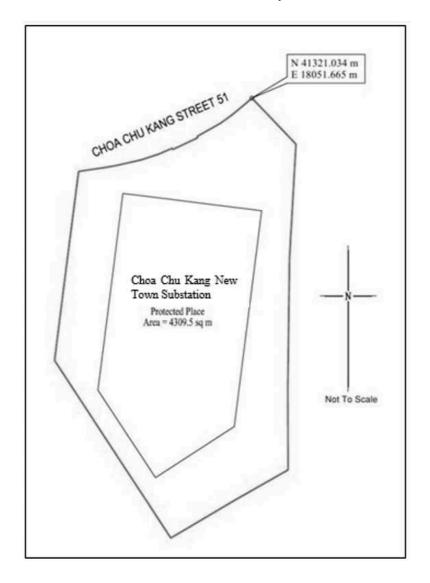
Second column

The Authority

Protected Place

to the point of commencement.

The boundaries of "CHOA CHU KANG NEW TOWN SUBSTATION" are more particularly delineated in the Survey Plan set out below.



First column

The Authority

6. Chief
Executive
Officer,
SP PowerGrid
Ltd

Second column

Protected Place

CRAWFORD STREET SUBSTATION

All that area comprised in part of Lot 01822A in Town Subdivision No. 17 occupied by "CRAWFORD STREET SUBSTATION" containing an area of about 1220.2 square metres and bounded approximately as follows:

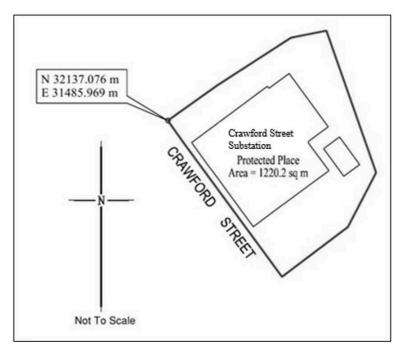
Commencing at a point 32137.076 metres North and 31485.969 metres East of the Singapore Land Authority SVY 21 Datum, the boundaries run along successive lines of coordinates approximately as follows:

Northing	Easting
32137.076	31485.969
32132.789	31488.992
32105.117	31509.375
32115.288	31522.901
32126.439	31528.674
32155.475	31518.470
32154.027	31511.206
32144.257	31496.028

to the point of commencement.

The boundaries of "CRAWFORD STREET SUBSTATION" are more particularly delineated in the Survey Plan set out below.

THE SCHEDULE — continued



The Authority

7. Chief
Executive
Officer,
SP PowerGrid
Ltd

Second column

Protected Place

EUNOS FLYOVER SUBSTATION

All that area comprised in part of Lot 06720M in Mukim No. 23 occupied by "EUNOS FLYOVER SUBSTATION" containing an area of about 3363.2 square metres and bounded approximately as follows:

Commencing at a point 34055.946 metres North and 35983.982 metres East of the Singapore Land Authority SVY 21 Datum, the boundaries run along successive lines of coordinates approximately as follows:

Northing	Easting
34055.946	35983.982
34064.776	36011.293
34071.181	36016.449
34098.236	36020.088

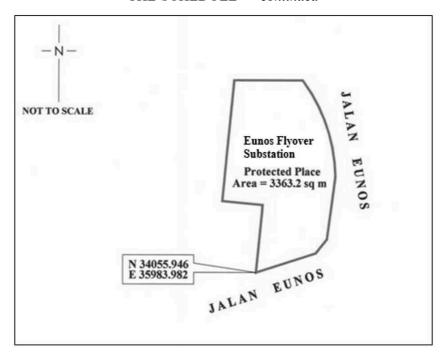
THE SCHEDULE — continued

First column	Second column	
The Authority	Protected Place	
	34100.366	36020.296
	34106.673	36019.895
	34113.313	36018.883
	34119.838	36017.292
	34126.199	36015.135
	34132.346	36012.429
	34138.232	36009.195
	34143.813	36005.456
	34144.213	36005.134
	34144.191	35973.813
	34126.241	35972.079
	34108.293	35970.338
	34088.763	35968.457
	34086.984	35986.928
	34083.800	35986.683
	34070.043	35985.386

to the point of commencement.

The boundaries of "EUNOS FLYOVER SUBSTATION" are more particularly delineated in the Survey Plan set out below.

THE SCHEDULE — continued



The Authority

8. Chief
Executive
Officer,
SP PowerGrid
Ltd

Second column

Protected Place

EUNOS SUBSTATION

All that area comprised in part of Lot 06423W in Mukim No. 23 occupied by "EUNOS SUBSTATION" containing an area of about 8877.3 square metres and bounded approximately as follows:

Commencing at a point 33492.978 metres North and 35447.346 metres East of the Singapore Land Authority SVY 21 Datum, the boundaries run along successive lines of coordinates approximately as follows:

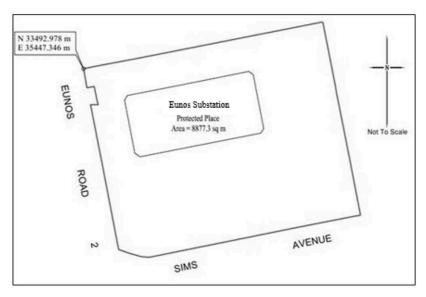
Northing	Easting
33492.978	35447.346
33494.013	35452.350
33497.401	35470.523
33512.942	35550.048

THE SCHEDULE — continued

First column	Second	column	
The Authority	Protecto	Protected Place	
	33513.006	35550.866	
	33508.557	35551.760	
	33486.004	35556.191	
	33482.524	35556.815	
	33455.388	35562.222	
	33430.079	35567.154	
	33424.974	35540.591	
	33423.898	35535.326	
	33418.455	35508.313	
	33411.934	35475.561	
	33412.231	35472.381	
	33413.618	35467.334	
	33415.311	35462.548	
	33451.332	35455.584	
	33477.558	35450.389	
	33477.524	35453.723	
	33477.819	35453.656	
	33478.380	35453.413	
	33484.750	35452.102	
	33485.226	35452.031	
	33485.394	35451.904	
	33484.762	35448.862	

to the point of commencement.

The boundaries of "EUNOS SUBSTATION" are more particularly delineated in the Survey Plan set out below.



First column

The Authority

9. Chief
Executive
Officer,
SP PowerGrid
Ltd

Second column

Protected Place

FLORA DRIVE SUBSTATION

All that area comprised in part of Lot 04641W in Mukim No. 31 occupied by "FLORA DRIVE SUBSTATION" containing an area of about 1740.4 square metres and bounded approximately as follows:

Commencing at a point 37542.923 metres North and 42741.157 metres East of the Singapore Land Authority SVY 21 Datum, the boundaries run along successive lines of coordinates approximately as follows:

Northing	Easting
37542.923	42741.157
37540.098	42742.447
37534.666	42744.914
37528.397	42747.768
37528.451	42747.894
37528.340	42747.945

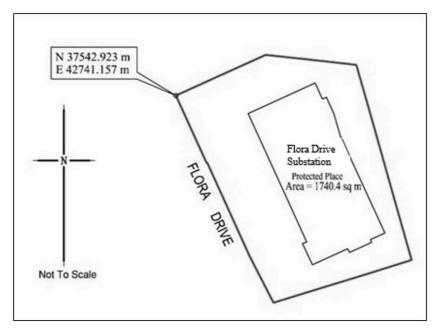
THE SCHEDULE — continued

First column	Second	column
The Authority	Protecto	ed Place
	37519.632	42751.914
	37508.371	42757.002
	37498.191	42762.225
	37501.522	42773.059
	37504.446	42782.574
	37507.404	42792.012
	37520.885	42788.202
	37535.249	42784.173
	37549.560	42780.081
	37550.368	42772.912
	37551.702	42760.543
	37547.187	42750.496
	37543.017	42741.363

to the point of commencement.

The boundaries of "FLORA DRIVE SUBSTATION" are more particularly delineated in the Survey Plan set out below.

THE SCHEDULE — continued



The Authority

10. ChiefExecutiveOfficer,SP PowerGridLtd

Second column

Protected Place

GEORGE STREET SUBSTATION

All that area comprised in part of Lots 00199W and 00611C in Town Subdivision No. 4 occupied by "GEORGE STREET SUBSTATION" containing an area of about 853.1 square metres and bounded approximately as follows:

Commencing at a point 29801.609 metres North and 29664.100 metres East of the Singapore Land Authority SVY 21 Datum, the boundaries run along successive lines of coordinates approximately as follows:

Northing	Easting
29801.609	29664.100
29809.708	29668.052
29808.676	29670.173
29809.430	29670.536
29810.292	29670.219

THE SCHEDULE — continued

First column	Second	column	
The Authority	Protect	Protected Place	
	29811.483	29670.241	
	29812.562	29670.744	
	29813.344	29671.643	
	29813.693	29672.782	
	29813.549	29673.965	
	29813.042	29674.871	
	29812.554	29675.546	
	29811.890	29676.899	
	29811.935	29677.320	
	29799.646	29702.348	
	29799.267	29702.677	
	29798.625	29703.990	
	29798.456	29704.626	
	29798.012	29705.697	
	29797.155	29706.525	
	29796.038	29706.939	
	29794.849	29706.867	
	29793.789	29706.322	
	29793.038	29705.397	
	29792.751	29704.504	
	29792.041	29704.170	
	29790.972	29706.318	
	29782.902	29702.362	
	29783.967	29700.214	
	29783.254	29699.859	
	29782.066	29700.217	
	29780.884	29700.072	

S 52/2024 22

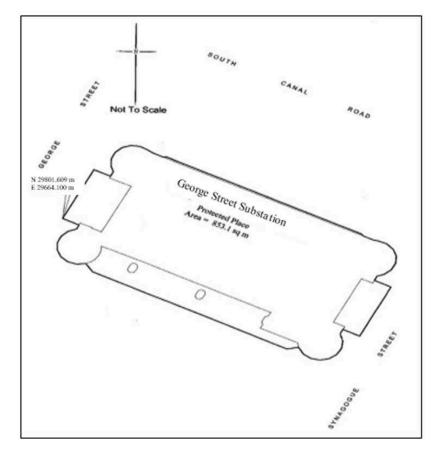
First column
The Authority

THE SCHEDULE — continued

	Second column
	Protected Place
29779.860	29699.462
29779.170	29698.492
29778.929	29697.325
29779.180	29696.160
29779.879	29695.195
29780.976	29694.563
29780.696	29693.055
29792.955	29668.026
29794.266	29667.155
29794.154	29665.964
29794.531	29664.834
29795.333	3 29663.952
29796.422	29663.470
29797.614	29663.469
29798.704	29663.949
29799.507	29664.829
29799.878	3 29665.904
29800.576	29666.222

to the point of commencement.

The boundaries of "GEORGE STREET SUBSTATION" are more particularly delineated in the Survey Plan set out below.



Made on 22 January 2024.

PANG KIN KEONG Permanent Secretary, Ministry of Home Affairs, Singapore.

[SPF/CPS/C/09/02/03; AG/LEGIS/SL/137B/2020/2 Vol. 15]