First published in the Government Gazette, Electronic Edition, on 30 January 2024 at 5 pm.

No. S 53

INFRASTRUCTURE PROTECTION ACT 2017

INFRASTRUCTURE PROTECTION (PROTECTED PLACES) (NO. 10) ORDER 2024

ARRANGEMENT OF PARAGRAPHS

Paragraph

- 1. Citation and commencement
- 2. Premises declared to be protected places
- 3. Revocations
 The Schedule

In exercise of the powers conferred by sections 14(1) and 19(1) of the Infrastructure Protection Act 2017, the Minister for Home Affairs makes the following Order:

Citation and commencement

1. This Order is the Infrastructure Protection (Protected Places) (No. 10) Order 2024 and comes into operation on 31 January 2024.

Premises declared to be protected places

2. The premises described in the second column of the Schedule are declared to be protected places for the purposes of the Act, and the person specified in the first column of that Schedule is designated as the authority of the corresponding protected place.

Revocations

- **3.**—(1) Revoke the Protected Places (No. 3) Order 2008 (G.N. No. S 125/2008).
- (2) In the Protected Places (No. 8) Order 2012 (G.N. No. S 453/2012), in the Schedule, delete item (14).

- (3) In the Protected Places (No. 5) Order 2013 (G.N. No. S 306/2013), in the Schedule, delete item (18).
- (4) In the Protected Places (No. 6) Order 2013 (G.N. No. S 307/2013), in the Schedule, delete item (19).
- (5) In the Protected Places (No. 7) Order 2013 (G.N. No. S 308/2013), in the Schedule, delete item (8).
- (6) In the Protected Places (No. 8) Order 2013 (G.N. No. S 309/2013), in the Schedule, delete items (9), (10) and (11).
- (7) In the Protected Places (No. 10) Order 2013 (G.N. No. S 311/2013), in the Schedule, delete item (17).
- (8) In the Protected Places (No. 4) Order 2014 (G.N. No. S 389/2014), in the Schedule, delete items (4) and (5).
- (9) In the Protected Places (No. 6) Order 2014 (G.N. No. S 532/2014), in the Schedule, delete item (4).

THE SCHEDULE

Paragraph 2

First column

The Authority

Chief
 Executive
 Officer,
 SP PowerGrid
 Ltd

Second column

Protected Place

TUAS SOUTH AVENUE 14 SUBSTATION

All that area comprised in part of Lot 04162K in Mukim No. 7 occupied by "TUAS SOUTH AVENUE 14 SUBSTATION" containing an area of about 4607 square metres and bounded approximately as follows:

Commencing at a point 28613.264 metres North and 5388.493 metres East of the Singapore Land Authority SVY 21 Datum, the boundaries run along successive lines of coordinates approximately as follows:

Northing	Easting
28613.264	5388.493
28611.991	5401.078
28612.070	5401.087
28603.744	5479.460
28603.638	5479.449
28602.682	5488.363
28554.986	5483.275
28555.322	5479.963
28556.275	5480.069
28556.301	5479.755
28557.166	5471.861
28557.529	5468.811
28556.583	5468.697
28563.713	5402.238
28583.351	5386.313
28604.287	5388.372

to the point of commencement.

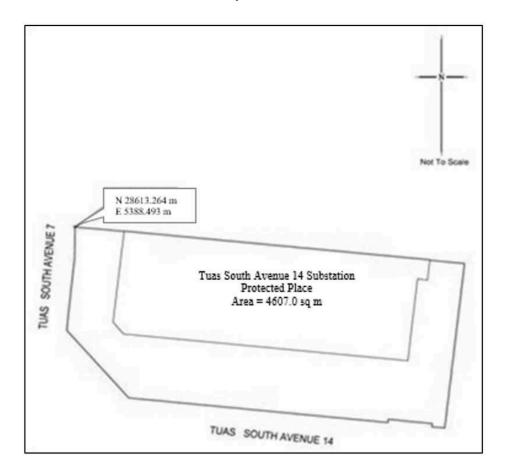
First column

Second column

The Authority

Protected Place

The boundaries of "TUAS SOUTH AVENUE 14 SUBSTATION" are more particularly delineated in the Survey Plan set out below.



First column

The Authority

2. Chief
Executive
Officer,
SP PowerGrid
Ltd

Second column

Protected Place

TUKANG INNOVATION SUBSTATION

All that area comprised in part of Lot 04671N in Mukim No. 6 occupied by "TUKANG INNOVATION SUBSTATION" containing an area of about 5146.4 square metres and bounded approximately as follows:

Commencing at a point 33908.630 metres North and 14387.735 metres East of the Singapore Land Authority SVY 21 Datum, the boundaries run along successive lines of coordinates approximately as follows:

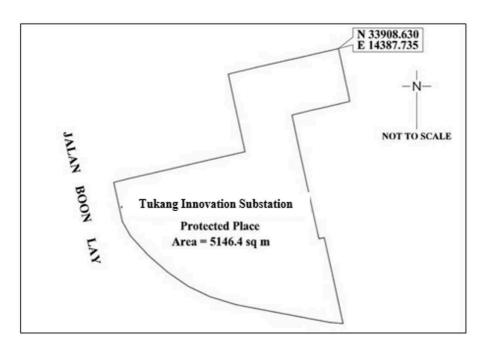
Easting
14387.735
14392.187
14369.365
14380.006
14382.121
14389.556
14384.399
14372.252
14362.516
14352.755
14347.442
14337.116
14329.988
14324.203
14318.737
14305.762
14302.554

THE SCHEDULE — continued

First column	Second	column
The Authority	Protecte	ed Place
	33857.324	14299.032
	33869.075	14350.859
	33898.846	14344.220
	33901.379	14355.058
	33903.663	14365.365
	33906.163	14376.694

to the point of commencement.

The boundaries of "TUKANG INNOVATION SUBSTATION" are more particularly delineated in the Survey Plan set out below.



First column

The Authority

3. Chief
Executive
Officer,
SP PowerGrid
Ltd

Second column

Protected Place

UBI AVENUE 3 SUBSTATION

All that area comprised in part of Lot 06258M in Mukim No. 23 occupied by "UBI AVENUE 3 SUBSTATION" containing an area of about 3297.2 square metres and bounded approximately as follows:

Commencing at a point 34887.080 metres North and 34538.277 metres East of the Singapore Land Authority SVY 21 Datum, the boundaries run along successive lines of coordinates approximately as follows:

Northing	Easting
34887.080	34538.277
34827.324	34562.230
34825.615	34558.201
34825.487	34558.254
34825.383	34558.007
34825.476	34557.969
34823.286	34552.400
34823.193	34552.437
34821.219	34547.512
34821.349	34547.460
34810.620	34520.806
34817.152	34509.361
34838.711	34502.356
34867.996	34490.856
34873.667	34504.712

to the point of commencement.

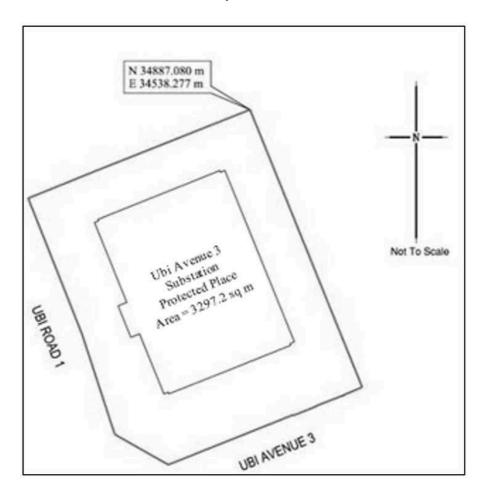
First column

Second column

The Authority

Protected Place

The boundaries of "UBI AVENUE 3 SUBSTATION" are more particularly delineated in the Survey Plan set out below.



First column

The Authority

4. Chief
Executive
Officer,
SP PowerGrid
Ltd

Second column

Protected Place

UPPER THOMSON SUBSTATION

All that area comprised in part of Lot 00589A in Mukim No. 18 occupied by "UPPER THOMSON SUBSTATION" containing an area of about 1251.7 square metres and bounded approximately as follows:

Commencing at a point 39684.474 metres North and 27252.768 metres East of the Singapore Land Authority SVY 21 Datum, the boundaries run along successive lines of coordinates approximately as follows:

Northing	Easting
39684.474	27252.768
39686.120	27285.750
39670.478	27286.523
39656.022	27287.188
39652.574	27281.334
39649.716	27276.712
39646.946	27272.317
39645.559	27270.406
39643.762	27267.998
39644.759	27267.439
39640.760	27258.067
39644.190	27255.886
39650.048	27255.027
39658.136	27253.973
39672.706	27253.307

to the point of commencement.

S 53/2024 10

THE SCHEDULE — continued

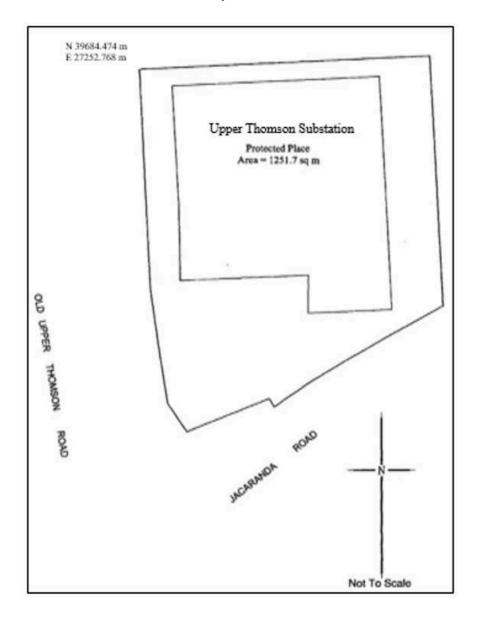
First column

Second column

The Authority

Protected Place

The boundaries of "UPPER THOMSON SUBSTATION" are more particularly delineated in the Survey Plan set out below.



First column

Second column

The Authority

Protected Place

5. Chief
Executive
Officer,
SP PowerGrid
Ltd

WEST COAST BUILDING

All that area comprised in part of Lot 03751V in Mukim No. 5 occupied by "WEST COAST BUILDING" containing an area of about 258.4 square metres and bounded approximately as follows:

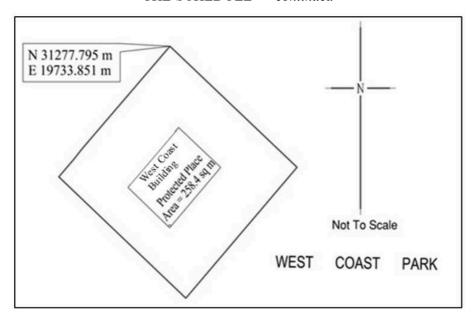
Commencing at a point 31277.795 metres North and 19733.851 metres East of the Singapore Land Authority SVY 21 Datum, the boundaries run along successive lines of coordinates approximately as follows:

Northing	Easting
31277.795	19733.851
31266.909	19745.974
31255.137	19735.362
31266.044	19723.253
31267.665	19724.717
31267.695	19724.744
31268.500	19725.412
31268.543	19725.449

to the point of commencement.

The boundaries of "WEST COAST BUILDING" are more particularly delineated in the Survey Plan set out below.

THE SCHEDULE — continued



First column

The Authority

6. Chief
Executive
Officer,
SP PowerGrid
Ltd

Second column

Protected Place

WEST COAST SUBSTATION

All that area comprised in part of Lot 04569X in Mukim No. 3 occupied by "WEST COAST SUBSTATION" containing an area of about 3408.3 square metres and bounded approximately as follows:

Commencing at a point 29721.786 metres North and 21515.961 metres East of the Singapore Land Authority SVY 21 Datum, the boundaries run along successive lines of coordinates approximately as follows:

Northing	Easting
29721.786	21515.961
29721.548	21515.819
29701.196	21503.690
29685.810	21494.542
29669.596	21484.839

THE SCHEDULE — continued

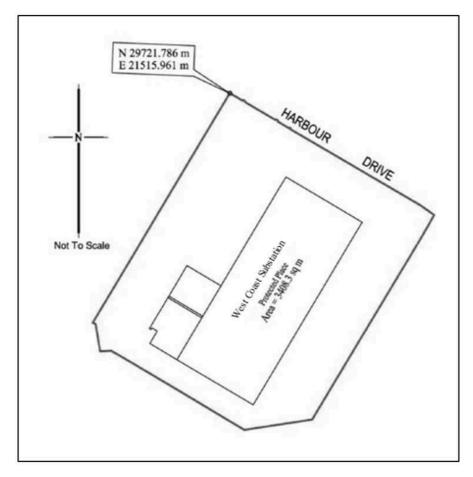
First column	Second	column
The Authority	Protecto	ed Place
	29669.325	21485.485
	29663.089	21486.540
	29663.240	21489.040
	29660.561	21493.589
	29654.530	21503.785
	29645.246	21519.259
	29647.597	21534.671
	29647.657	21534.707
	29668.211	21547.028
	29688.762	21559.333
	29691.578	21560.969
	29694.104	21562.395
	29694.984	21561.140
	29696.402	21559.124
	29713.652	21529.721
	29713.662	21529.705
	29713.855	21529.818
	29713.949	21529.667
	29713.761	21529.557
	29715.383	21526.844
	29715.587	21526.953
	29715.875	21526.469
	29715.709	21526.372
	29719.773	21519.454
	29719.939	21519.558
	29720.230	21519.077
	29720.044	21518.963

THE	SCHEDULE -	continued

First column	Second	column
The Authority	Protecto	ed Place
	29721.668	21516.234
	29721.837	21516.325
	29721.933	21516.171
	29721.733	21516.048

to the point of commencement.

The boundaries of "WEST COAST SUBSTATION" are more particularly delineated in the Survey Plan set out below.



First column

Second column

The Authority

7. Chief
Executive
Officer,
SP PowerGrid
Ltd

Protected Place

WOODLANDS AVENUE 8 SUBSTATION

All that area comprised in part of Lot 04255L in Mukim No. 13 occupied by "WOODLANDS AVENUE 8 SUBSTATION" containing an area of about 8,622.7 square metres and bounded approximately as follows:

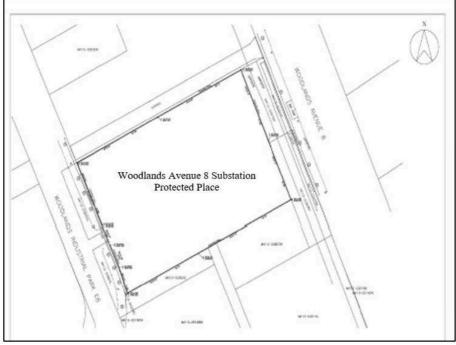
Commencing at a point 48222.407 metres North and 24473.911 metres East of the Singapore Land Authority SVY 21 Datum, the boundaries run along successive lines of coordinates approximately as follows:

Northing	Easting
48222.407	24473.911
48184.646	24491.130
48153.363	24505.337
48125.434	24446.907
48104.258	24402.552
48118.024	24397.042
48129.807	24391.430
48140.302	24386.466
48173.016	24370.763
48197.283	24421.441

to the point of commencement.

The boundaries of "WOODLANDS AVENUE 8 SUBSTATION" are more particularly delineated in the Survey Plan set out below.

THE SCHEDULE — continued



First column

The Authority

8. Chief
Executive
Officer,
SP PowerGrid
Ltd

Second column

Protected Place

WOODLANDS HEIGHT SUBSTATION

All that area comprised in part of Lot 06076T in Mukim No. 13 occupied by "WOODLANDS HEIGHT SUBSTATION" containing an area of about 2869.1 square metres and bounded approximately as follows:

Commencing at a point 45767.464 metres North and 24324.795 metres East of the Singapore Land Authority SVY 21 Datum, the boundaries run along successive lines of coordinates approximately as follows:

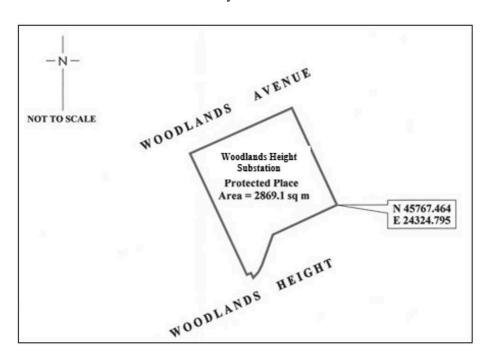
Northing	Easting
45767.464	24324.795
45753.390	24294.383
45738.803	24289.135

THE SCHEDULE — continued

First column	Second column		
The Authority	Protecte	Protected Place	
	45735.530	24287.442	
	45732.887	24285.056	
	45735.114	24283.978	
	45734.332	24282.021	
	45792.032	24255.281	
	45813.632	24303.561	

to the point of commencement.

The boundaries of "WOODLANDS HEIGHT SUBSTATION" are more particularly delineated in the Survey Plan set out below.



First column

Second column

The Authority

Protected Place

9. Chief Executive

WOODLANDS LINK SUBSTATION

S 53/2024 18

THE SCHEDULE — continued

First column

Second column

The Authority

Protected Place

Officer, SP PowerGrid Ltd All that area comprised in part of Lot 04760N in Mukim No. 13 occupied by "WOODLANDS LINK SUBSTATION" containing an area of about 3244.8 square metres and bounded approximately as follows:

Commencing at a point 48419.251 metres North and 25477.052 metres East of the Singapore Land Authority SVY 21 Datum, the boundaries run along successive lines of coordinates approximately as follows:

Northing	Easting
48419.251	25477.052
48403.637	25485.870
48404.296	25486.498
48404.034	25486.649
48398.609	25489.879
48398.048	25488.887
48391.857	25492.417
48391.910	25492.509
48391.863	25492.536
48381.661	25498.365
48391.923	25516.527
48400.822	25532.219
48409.824	25548.001
48416.568	25549.856
48429.008	25542.765
48441.995	25535.395
48455.106	25528.057
48450.007	25513.052

19 S 53/2024

THE SCHEDULE — continued

Second column First column

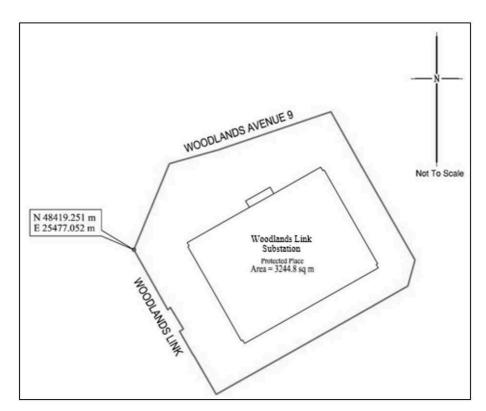
The Authority Protected Place

> 48445.240 25499.098

> 48441.606 25486.248

to the point of commencement.

The boundaries of "WOODLANDS LINK SUBSTATION" are more particularly delineated in the Survey Plan set out below.



First column

Protected Place

The Authority

WOODLANDS WAFER SUBSTATION

10. Chief Executive Officer, SP PowerGrid Ltd

All that area comprised in part of Lot 03707N in Mukim No. 13 occupied by "WOODLANDS WAFER SUBSTATION" containing an area of

Second column

S 53/2024 20

THE SCHEDULE — continued

First column

Second column

The Authority

Protected Place

about 3872.2 square metres and bounded approximately as follows:

Commencing at a point 46237.901 metres North and 20756.211 metres East of the Singapore Land Authority SVY 21 Datum, the boundaries run along successive lines of coordinates approximately as follows:

Northing	Easting
46237.901	20756.211
46229.666	20724.006
46223.432	20699.732
46216.972	20674.418
46216.930	20674.358
46211.751	20653.757
46205.194	20628.287
46202.678	20630.815
46202.598	20630.735
46198.828	20634.523
46199.566	20635.271
46195.304	20639.554
46194.599	20638.782
46194.404	20639.068
46193.282	20640.235
46196.916	20643.945
46205.243	20676.184
46180.917	20682.513
46184.568	20717.530
46189.052	20734.940

First column Second column

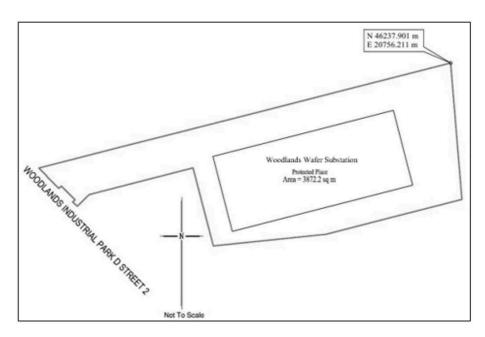
The Authority Protected Place

46195.408 20759.703

46213.255 20758.255

to the point of commencement.

The boundaries of "WOODLANDS WAFER SUBSTATION" are more particularly delineated in the Survey Plan set out below.



First column

The Authority

11. Chief
Executive
Officer,
SP PowerGrid
Ltd

Second column

Protected Place

YISHUN INDUSTRIAL STREET 1 SUBSTATION

All that area comprised in part of Lot 03679W in Mukim No. 19 occupied by "YISHUN INDUSTRIAL STREET 1 SUBSTATION" containing an area of about 3263.2 square metres and bounded approximately as follows:

Commencing at a point 46565.307 metres North and 29232.201 metres East of the Singapore Land

THE SCHEDULE — continued

22

First column

Second column

The Authority

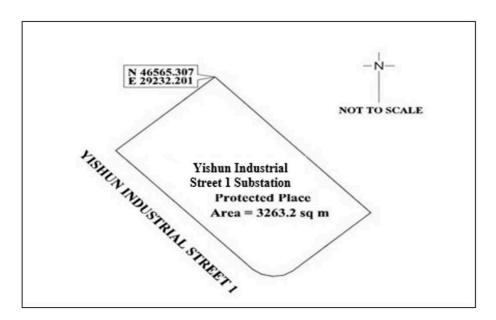
Protected Place

Authority SVY 21 Datum, the boundaries run along successive lines of coordinates approximately as follows:

Northing	Easting
46565.307	29232.201
46510.349	29282.988
46486.841	29257.686
46484.982	29254.625
46484.550	29251.008
46485.395	29247.422
46487.273	29244.648
46535.480	29199.912

to the point of commencement.

The boundaries of "YISHUN INDUSTRIAL STREET 1 SUBSTATION" are more particularly delineated in the Survey Plan set out below.



First column

Second column

The Authority

Protected Place

12. Chief
Executive
Officer,
SP PowerGrid
Ltd

YISHUN SUBSTATION

All that area comprised in part of Lot 02650V in Mukim No. 19 occupied by "YISHUN SUBSTATION" containing an area of about 4387.1 square metres and bounded approximately as follows:

Commencing at a point 46888.623 metres North and 28269.498 metres East of the Singapore Land Authority SVY 21 Datum, the boundaries run along successive lines of coordinates approximately as follows:

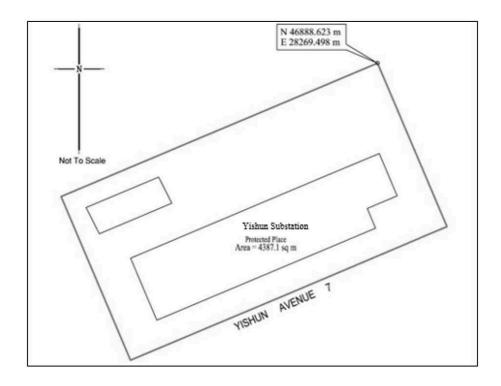
Northing	Easting
46888.623	28269.498
46888.546	28269.531
46875.618	28275.031
46860.253	28281.556
46844.765	28288.123
46844.079	28286.443
46841.746	28280.931
46841.697	28280.837
46834.175	28263.153
46826.705	28245.487
46818.317	28225.540
46808.978	28203.333
46824.507	28196.736
46837.769	28191.119
46852.843	28184.739
46860.305	28202.418
46867.776	28220.117

THE SCHEDULE — continued

First column	Second column	
The Authority	Protected Place	
	46876.169	28240.040
	46886.067	28263.438
	46888.595	28269.432

to the point of commencement.

The boundaries of "YISHUN SUBSTATION" are more particularly delineated in the Survey Plan set out below.



Made on 22 January 2024.

PANG KIN KEONG Permanent Secretary, Ministry of Home Affairs, Singapore.

[SPF/CPS/C/09/02/03; AG/LEGIS/SL/137B/2020/2 Vol. 15]