First published in the Government Gazette, Electronic Edition, on 27 August 2019 at 5 pm.

No. S 568

INFRASTRUCTURE PROTECTION ACT 2017 (ACT 41 OF 2017)

INFRASTRUCTURE PROTECTION (PROTECTED PLACES) (NO. 4) ORDER 2019

ARRANGEMENT OF PARAGRAPHS

Paragraph

- 1. Citation and commencement
- 2. Premises declared to be protected places
- 3. Amendment of Protected Places (Consolidation) Order
- 4. Revocation The Schedule

In exercise of the powers conferred by sections 14(1) and 19(1) of the Infrastructure Protection Act 2017, the Minister for Home Affairs makes the following Order:

Citation and commencement

1. This Order is the Infrastructure Protection (Protected Places) (No. 4) Order 2019 and comes into operation on 28 August 2019.

Premises declared to be protected places

2. The premises described in the second column of the Schedule are declared to be protected places for the purposes of the Act, and the person specified in the first column of that Schedule is designated as the authority of the corresponding protected place.

Amendment of Protected Places (Consolidation) Order

3. Item (32) of the Schedule to the Protected Places (Consolidation) Order (O 2) is deleted.

Revocation

4. The Protected Places (No. 4) Order 2011 (G.N. No. S 468/2011) is revoked.

THE SCHEDULE

First column

Second column Protected Place

The Authority

1. Chief Executive, SMRT Trains, SMRT Corporation Ltd MRT KIM CHUAN DEPOT

All that area comprised in Lots 80002C, 70005V and 6712K in Mukim No. 23 (PAYA LEBAR), occupied by "MRT KIM CHUAN DEPOT" containing an area of about 115417 square metres and bounded approximately as follows:

 (a) Commencing at the westernmost corner of the Subterranean Lot 80002C in Mukim No. 23 at a point 35911.8 metres North and 33827.6 metres East of the Singapore Land Authority SVY 21 Datum, the boundaries run along successive lines of coordinates approximately as follows:

Northing	Easting
35911.8	33827.6
35913.5	33834.4
35915.5	33841.2
35928.6	33836.8
35955.0	33915.7
35955.2	33915.7
35972.3	33950.7
35976.0	33957.1
35979.0	33962.5
35982.1	33967.9
35984.4	33971.7
36005.2	34007.8

First column	Second c	olumn
The Authority	Protected	Place
	36010.7	34017.5
	36016.1	34027.2
	36021.3	34037.0
	36056.7	34104.3
	36062.1	34114.7
	36067.3	34125.2
	36072.4	34135.8
	36077.4	34146.4
	36082.2	34157.1
	36086.8	34167.9
	36091.4	34178.7
	36095.7	34189.6
	36100.0	34200.5
	36104.0	34211.5
	36108.0	34222.6
	36111.7	34233.7
	36115.4	34244.8
	36118.8	34256.0
	36126.8	34282.4
	36147.7	34344.9
	36154.0	34363.8
	36156.2	34370.5
	36158.4	34377.1
	36160.6	34383.8
	36162.7	34390.5
	36164.8	34397.3
	36166.7	34404.1

=

	THE SCHEDULE — continued	!
First column	Second c	olumn
The Authority	Protected	Place
	36168.6	34410.9
	36170.3	34417.7
	36170.8	34419.7
	36172.0	34424.7
	36171.8	34424.8
	36173.6	34433.5
	36175.1	34442.3
	36176.2	34449.3
	36177.1	34456.3
	36177.9	34463.3
	36178.6	34470.4
	36179.2	34477.4
	36179.7	34484.4
	36180.2	34491.4
	36180.6	34498.4
	36181.0	34505.4
	36183.4	34552.4
	36183.7	34561.2
	36183.8	34570.1
	36183.8	34574.0
	36167.1	34579.6
	36161.4	34568.2
	36159.2	34574.4
	36148.8	34577.7
	36146.8	34572.0
	36144.1	34565.8
	36140.9	34559.1

First column	Second col	umn
The Authority	Protected P	lace
	36137.3	34552.6
	36133.3	34546.3
	36128.6	34539.0
	36124.9	34533.7
	36122.1	34529.5
	36119.9	34526.2
	36117.8	34522.7
	36114.1	34517.1
	36107.8	34508.0
	36107.2	34506.7
	36106.9	34506.7
	36106.0	34505.5
	36100.0	34505.6
	36071.3	34462.7
	36062.8	34450.4
	36062.5	34450.5
	36059.7	34446.3
	36056.8	34441.8
	36054.1	34437.2
	36048.6	34440.3
	36046.0	34437.8
	36045.8	34437.9
	36045.3	34437.4
	36004.8	34450.9
	36002.0	34442.4
	35991.1	34409.9
	35989.4	34414.5

=

	THE SCHEDULE — continued	
First column	Second co.	lumn
The Authority	Protected 1	Place
	35988.0	34418.0
	35986.5	34421.0
	35984.7	34424.2
	35982.3	34428.0
	35979.9	34431.4
	35975.0	34436.7
	35971.4	34440.1
	35970.7	34440.6
	35965.6	34444.2
	35954.8	34450.5
	35958.2	34447.5
	35961.2	34444.1
	35963.9	34440.5
	35966.1	34436.6
	35968.0	34432.5
	35968.3	34431.6
	35969.8	34426.2
	35975.7	34400.1
	35975.6	34400.1
	35981.2	34374.9
	35981.5	34374.0
	35982.3	34370.4
	35982.6	34369.4
	35984.4	34361.5
	35984.8	34359.4
	35987.4	34347.8
	35987.5	34347.8

First column	Second col	
The Authority	Protected F	lace
	35988.0	34343.8
	35987.9	34339.8
	35987.1	34335.8
	35985.7	34332.1
	35985.0	34330.7
	35985.1	34330.4
	35978.3	34315.9
	35978.0	34315.9
	35977.8	34315.4
	35975.6	34311.0
	35969.4	34299.8
	35967.1	34295.2
	35966.7	34294.6
	35966.6	34294.6
	35950.5	34260.2
	35892.4	34086.3
	35889.4	34078.3
	35885.9	34070.6
	35881.8	34063.1
	35877.2	34055.9
	35872.1	34049.1
	35866.5	34042.6
	35860.4	34036.6
	35860.3	34036.7
	35858.3	34034.9
	35815.2	33996.7
	35814.1	33995.4

	THE SCHEDULE — co	ontinued
First column	S	econd column
The Authority	P	rotected Place
	35813.2	33994.0
	35810.6	33989.6
	35823.1	33999.2
	35832.5	34007.6
	35918.8	33978.8
	35916.4	33973.8
	35913.7	33968.0
	35910.9	33962.2
	35908.3	33956.4
	35902.3	33942.1
	35896.6	33927.6
	35891.5	33912.9
	35885.7	33894.5
	35875.6	33862.1
	35876.1	33862.4
	35877.4	33859.7
	35873.8	33857.9
	35874.2	33857.0
	35876.3	33856.3
	35876.1	33856.2
	35893.7	33850.3
	35890.8	33843.0
	35888.0	33835.5

to the point of commencement.

(b) Commencing at the westernmost corner of the Airspace Lot 70005V in Mukim No. 23 at a point 35849.2 metres North and 35845.6 metres East of the Singapore Land

First column

The Authority

Second column

Protected Place

Authority SVY 21 Datum, the boundaries run along successive lines of coordinates approximately as follows:

Northing	Easting
35849.2	33845.6
35854.7	33847.4
35860.2	33849.3
35865.6	33851.4
35870.9	33853.7
35876.1	33856.2
35876.3	33856.3
35874.2	33857.0
35873.8	33857.9
35877.4	33859.7
35876.1	33862.4
35875.6	33862.1
35885.7	33894.5
35891.5	33912.9
35896.6	33927.6
35902.3	33942.1
35908.3	33956.4
35910.9	33962.2
35913.7	33968.0
35916.4	33973.8
35918.8	33978.8
35832.5	34007.6
35823.1	33999.2

THE SCHEDULE — continued		
First column	Second col	lumn
The Authority	Protected I	Place
	35810.6	33989.6
	35799.0	33980.6
	35792.8	33975.9
	35786.3	33971.5
	35779.5	33967.6
	35759.9	33957.1
	35739.1	33945.9
	35737.4	33944.9
	35735.9	33943.6
	35734.5	33942.1
	35733.4	33940.4
	35732.4	33938.6
	35731.8	33936.7
	35731.7	33936.5
	35782.9	33905.8
	35819.3	33875.9
	35836.6	33856.6
	35847.7	33847.3
	35848.0	33846.2
	35849.0	33846.5

to the point of commencement.

 (c) Commencing at the westernmost corner of the Land Lot 6712K in Mukim No. 23 at a point 35991.1 metres North and 34409.9 metres East of the Singapore Land Authority SVY 21 Datum, the boundaries run along successive lines of coordinates approximately as follows:

Northing

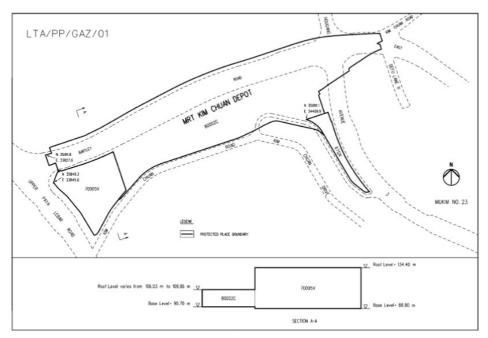
Easting

First column	Second colum	in
The Authority	Protected Place	ce
	35991.1	34409.9
	36002.0	34442.4
	36007.2	34458.3
	35986.6	34465.7
	35986.8	34466.5
	35978.5	34468.9
	35970.1	34471.5
	35955.2	34476.5
	35942.4	34481.3
	35926.3	34488.1
	35918.4	34491.7
	35906.3	34497.7
	35890.5	34506.4
	35881.7	34511.9
	35871.9	34518.1
	35862.1	34524.9
	35853.4	34531.2
	35839.9	34541.8
	35829.2	34551.2
	35828.6	34547.7
	35828.3	34545.1
	35828.3	34543.6
	35828.5	34542.1
	35829.0	34540.7
	35829.7	34539.4
	35830.5	34538.1
	35833.4	34534.6

	THE SCHEDULE — continued	
First column	Second co.	lumn
The Authority	Protected 1	Place
	35847.3	34516.9
	35850.0	34514.0
	35852.8	34511.4
	35854.9	34509.8
	35857.4	34508.1
	35859.8	34506.6
	35907.2	34478.5
	35939.6	34459.5
	35965.6	34444.2
	35970.7	34440.6
	35971.4	34440.1
	35975.0	34436.7
	35979.9	34431.4
	35982.3	34428.0
	35984.7	34424.2
	35986.5	34421.0
	35988.0	34418.0
	35989.4	34414.5

to the point of commencement.

The boundaries of "MRT KIM CHUAN DEPOT" are more particularly delineated on the Survey Plan No. LTA/PP/GAZ/01 filed in the office of the Deputy Director, Public Transport Security Division, Land Transport Authority of Singapore, a copy of which is set out below.



First column

The Authority

2. Head of Rail, SBS Transit Ltd

Second column

Protected Place

(1) LRT SENGKANG DEPOT

All that area comprised in Land Lot 1398M in Mukim No. 21 occupied by "LRT SENGKANG DEPOT" containing an area of about 35103.0 square metres and bounded approximately as follows:

Commencing at the northernmost corner at a point 41391.7 metres North and 33569.3 metres East of the Singapore Land Authority SVY 21 Datum, the boundaries run along successive lines of coordinates approximately as follows:

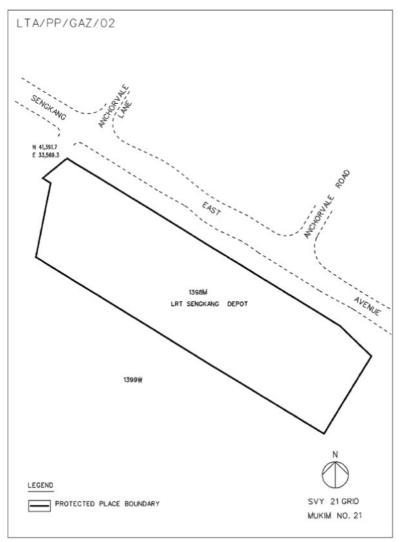
Northing	Easting
41391.7	33569.3
41225.3	33840.6
41195.2	33871.4
41118.1	33824.2

THE SCHEDULE — *continued*

First column		Second column	
The Authority		Protected Place	
	41293.2	33538.6	
	41367.0	33553.3	
	41371.8	33545.3	

to the point of commencement.

The boundaries of "LRT SENGKANG DEPOT" are more particularly delineated on the Survey Plan No. LTA/PP/GAZ/02 filed in the office of the Deputy Director, Public Transport Security Division, Land Transport Authority of Singapore, a copy of which is set out below.



First column

Second column

The Authority

Protected Place

Head of Rail, SBS Transit Ltd (2) MRT SENGKANG DEPOT

All that area comprised in Airspace Lot 70003L and Subterranean Lot 80004C in Mukim No. 21 occupied by "MRT SENGKANG DEPOT" containing an area of about 276728.3 square metres and bounded approximately as follows:

First column

The Authority

Second column

Protected Place

Commencing at the northernmost corner at a point 41456.1 metres North and 33471.0 metres East of the Singapore Land Authority SVY 21 Datum, the boundaries run along successive lines of coordinates approximately as follows:

Northing	Easting
41456.1	33471.0
41455.9	33488.9
41437.1	33519.1
41436.0	33521.2
41426.2	33542.2
41419.9	33552.3
41399.7	33584.8
41337.9	33683.8
41324.9	33698.4
41311.4	33721.6
41303.1	33739.3
41249.1	33825.7
41250.2	33826.4
41214.6	33883.3
41162.3	33967.0
41130.4	34018.0
41117.3	34033.5
41107.7	34048.8
41096.6	34072.2
41038.9	34164.4
41034.1	34166.0
41004.2	34215.0

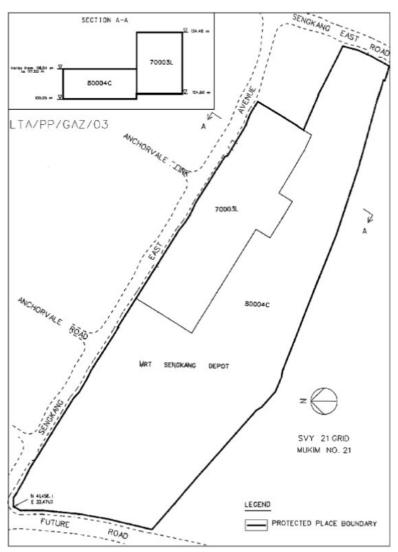
	THE SCHEDULE — co	пппиеа	
First column	Second column		
The Authority	Pro	Protected Place	
	40997.4	34226.8	
	40990.3	34245.9	
	40986.3	34253.9	
	40974.0	34272.9	
	40895.7	34225.5	
	40895.4	34225.0	
	40882.9	34217.5	
	40853.3	34286.3	
	40854.2	34286.7	
	40805.5	34383.7	
	40799.4	34381.6	
	40786.7	34378.6	
	40774.6	34375.6	
	40749.6	34364.6	
	40744.2	34361.9	
	40727.1	34352.9	
	40714.0	34345.2	
	40715.5	34339.4	
	40717.6	34331.6	
	40719.0	34327.8	
	40722.4	34316.2	
	40725.1	34317.1	
	40774.3	34142.4	
	40817.6	34012.0	
	40925.1	33741.2	
	40926.4	33730.6	
	40939.1	33699.7	

THE SCHEDULE — *continued*

<i>First column</i> The Authority		cond column otected Place
	40965.3	33669.6
	40976.4	33662.5
	41181.3	33426.3
	41269.8	33447.3
	41324.5	33456.8
	41398.6	33463.8
	41442.0	33463.4

to the point of commencement.

The boundaries of "MRT SENGKANG DEPOT" are more particularly delineated on the Survey Plan No. LTA/PP/GAZ/03 filed in the office of the Deputy Director, Public Transport Security Division, Land Transport Authority of Singapore, a copy of which is set out below.



Made on 3 August 2019.

PANG KIN KEONG Permanent Secretary, Ministry of Home Affairs, Singapore.

[MHA (PS) 12/2/06; AG/LEGIS/SL/137B/2015/1 Vol. 2]