First published in the Government Gazette, Electronic Edition, on 10 November 2023 at 5 pm.

No. S 729

INFRASTRUCTURE PROTECTION ACT 2017

INFRASTRUCTURE PROTECTION (PROTECTED PLACES) (NO. 18) ORDER 2023

ARRANGEMENT OF PARAGRAPHS

Paragraph

- 1. Citation and commencement
- 2. Premises declared to be protected places The Schedule

In exercise of the powers conferred by section 14(1) of the Infrastructure Protection Act 2017, the Minister for Home Affairs makes the following Order:

Citation and commencement

1. This Order is the Infrastructure Protection (Protected Places) (No. 18) Order 2023 and comes into operation on 10 November 2023.

Premises declared to be protected places

2. The premises described in the second column of the Schedule are declared to be protected places for the purposes of the Act, and the person specified in the first column of that Schedule is designated as the authority of the corresponding protected place.

THE SCHEDULE

Paragraph 2

First column

The Authority

 Director Digital & Corporate Transformation/ MINDEF Chief Information Officer Second column

Protected Place

IDEATES @ CONNECTION ONE BLOCK 167 #09-10, SINGAPORE 150167

All that area comprised in Lot 02298K in Mukim No. 1 occupied by "IDEATES @ CONNECTION ONE BLOCK 167 #09-10, SINGAPORE 150167" containing an area of about 1,209 square metres and bounded approximately as follows:

Commencing at a point 29,445.983 metres North and 26,319.387 metres East of the Singapore Land Authority SVY 21 Datum, the boundaries run along successive lines of coordinates approximately as follows:

Northing	Easting
29,445.983	26,319.387
29,455.848	26,283.157
29,470.836	26,287.252
29,466.893	26,301.630
29,483.886	26,306.252
29,473.972	26,342.524
29,473.227	26,342.320
29,458.986	26,338.460
29,463.429	26,322.220
29,461.416	26,321.668
29,460.926	26,323.421

to the point of commencement.

The boundaries of "IDEATES @ CONNECTION ONE BLOCK 167 #09-10, SINGAPORE 150167" are more particularly delineated in the Survey Plan No. 00000-2023-L-3000450059-GZ01-L09-OC filed in the office

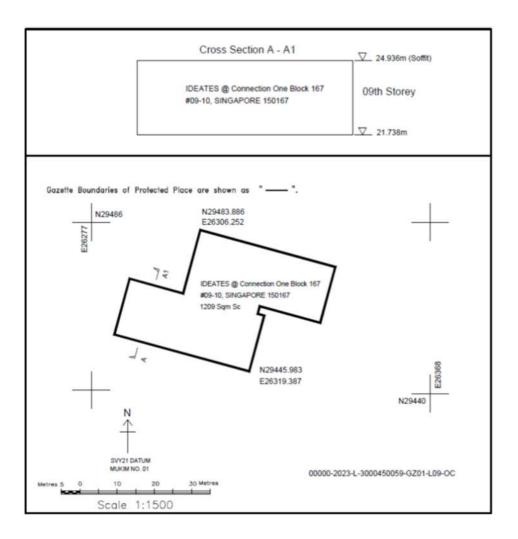
First column

Second column

The Authority

Protected Place

of the Director, Building and Infrastructure Programme Centre, Defence Science and Technology Agency, Singapore, a copy of which is set out below.



First column

The Authority

 Director Digital & Corporate Transformation/ MINDEF Chief Information Officer Second column

Protected Place

IDEATES @ CONNECTION ONE BLOCK 167 #10-10, SINGAPORE 150167

All that area comprised in Lot 02298K in Mukim No. 1 occupied by "IDEATES @ CONNECTION ONE BLOCK 167 #10-10, SINGAPORE 150167" containing an area of about 1,209 square metres and bounded approximately as follows:

Commencing at a point 29,445.983 metres North and 26,319.387 metres East of the Singapore Land Authority SVY 21 Datum, the boundaries run along successive lines of coordinates approximately as follows:

Northing	Easting
29,445.983	26,319.387
29,455.848	26,283.157
29,470.836	26,287.252
29,466.893	26,301.630
29,483.886	26,306.252
29,473.972	26,342.524
29,473.227	26,342.320
29,458.986	26,338.460
29,463.429	26,322.220
29,461.416	26,321.668
29,460.926	26,323.421

to the point of commencement.

The boundaries of "IDEATES @ CONNECTION ONE BLOCK 167 #10-10, SINGAPORE 150167" are more particularly delineated in the Survey Plan No. 00000-2023-L-3000450059-GZ01-L10-OC filed in the office of the Director, Building and Infrastructure

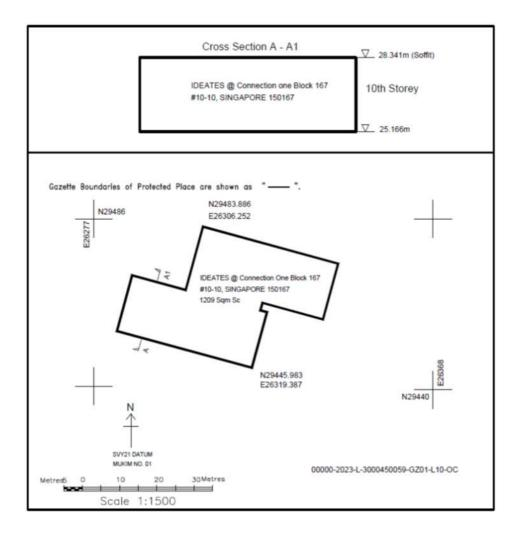
First column

Second column

The Authority

Protected Place

Programme Centre, Defence Science and Technology Agency, Singapore, a copy of which is set out below.



First column

The Authority

 Director Digital & Corporate Transformation/ MINDEF Chief Information Officer Second column

Protected Place

IDEATES @ CONNECTION ONE BLOCK 167 #11-10, SINGAPORE 150167

All that area comprised in Lot 02298K in Mukim No. 1 occupied by "IDEATES @ CONNECTION ONE BLOCK 167 #11-10, SINGAPORE 150167" containing an area of about 1,209 square metres and bounded approximately as follows:

Commencing at a point 29,445.983 metres North and 26,319.387 metres East of the Singapore Land Authority SVY 21 Datum, the boundaries run along successive lines of coordinates approximately as follows:

Easting
26,319.387
26,283.157
26,287.252
26,301.630
26,306.252
26,342.524
26,342.320
26,338.460
26,322.220
26,321.668
26,323.421

to the point of commencement.

The boundaries of "IDEATES @ CONNECTION ONE BLOCK 167 #11-10, SINGAPORE 150167" are more particularly delineated in the Survey Plan No. 00000-2023-L-3000450059-GZ01-L11-OC filed in the office of the Director, Building and Infrastructure

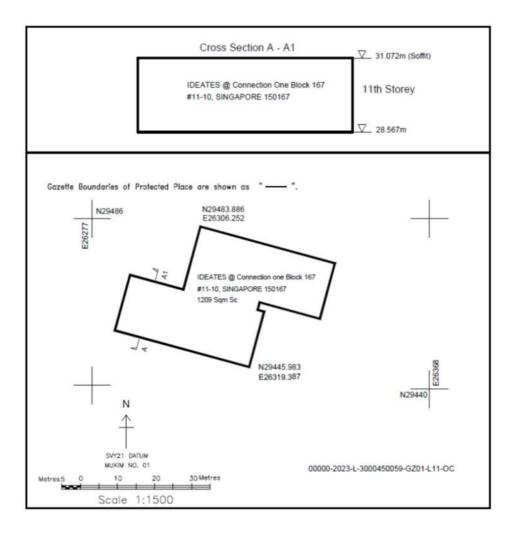
First column

Second column

The Authority

Protected Place

Programme Centre, Defence Science and Technology Agency, Singapore, a copy of which is set out below.



Made on 27 October 2023.

PANG KIN KEONG Permanent Secretary, Ministry of Home Affairs, Singapore.

[SPF/CPS/C/09/12/18; AG/LEGIS/SL/137B/2020/2 Vol. 15]