First published in the Government Gazette, Electronic Edition, on 20 December 2017 at 5 pm.

No. S 738

PROTECTED AREAS AND PROTECTED PLACES ACT (CHAPTER 256)

PROTECTED AREAS (NO. 2) ORDER 2017

ARRANGEMENT OF PARAGRAPHS

Paragraph

- 1. Citation and commencement
- 2. Areas declared to be protected areas
- 3. Revocation
 The Schedule

In exercise of the powers conferred by section 4(1) of the Protected Areas and Protected Places Act, the Minister for Home Affairs makes the following Order:

Citation and commencement

1. This Order is the Protected Areas (No. 2) Order 2017 and comes into operation on 21 December 2017.

Areas declared to be protected areas

- **2.**—(1) The areas described in the second column of the Schedule are declared to be protected areas for the purposes of the Act.
- (2) Every person who is in any of those areas must comply with such directions for regulating the person's movement and conduct as may be given by an authorised officer acting by or on behalf of the authority specified in the first column of the Schedule.

Revocation

3. The Protected Areas (No. 3) Order 2016 (G.N. No. S 697/2016) is revoked.

THE SCHEDULE

First column

Second column

The Authority

Protected Area

Chief Executive Officer, Changi Airport Group (Singapore) Pte. Ltd.

(1) Changi Airport Passenger Terminal Building 4 (1st Storey)

All that area comprised in part of Land Lot 4969P in Mukim No. 31 (Changi), occupied by "Changi Airport Passenger Terminal Building 4 (1st Storey)" containing an area of about 126635.717 square metres and bounded approximately as follows:

Commencing at Point H which is 35972.791 metres North and 44570.832 metres East of the Singapore Land Authority SVY 21 Datum, the boundaries run along successive lines of coordinates approximately as follows:

Northing	Easting
35972.791	44570.832
35862.274	44831.010
35833.961	44818.984
35869.893	44734.383
35865.934	44732.702
35865.900	44732.782
35858.721	44729.733
35858.755	44729.653
35858.322	44729.469
35858.324	44729.463
35856.025	44726.898
35853.686	44725.881
35846.930	44723.011
35783.784	44713.804

THE SCHEDULE — continued

First column	Second column	
The Authority	Protected Area	
35	5781.895	44713.528
35	5778.304	44712.005
35	5771.410	44709.570
35	5767.536	44707.924
35	5758.357	44729.536
35	5754.330	44727.826
35	5752.272	44732.736
35	5742.437	44728.559
35	5743.318	44726.484
35	5740.257	44725.183
35	5739.404	44727.191
35	5739.994	44727.442
35	5737.116	44734.220
35	5733.335	44732.614
35	5735.325	44727.927
35	5729.018	44725.249
35	5729.046	44725.182
35	5728.913	44725.125
35	5728.872	44725.221
35	5727.031	44724.439
35	5728.652	44720.623
35	5721.638	44717.644
35	5721.380	44718.253
35	5720.175	44717.741
35	5719.002	44720.504
35	5716.291	44719.353
35	5715.936	44720.188

THE SCHEDULE — continued

4

First column	Second cold	umn
The Authority	Protected A	Area
	35714.104	44719.410
	35714.463	44718.564
	35705.231	44714.643
	35703.566	44718.562
	35701.299	44717.600
	35702.473	44714.836
	35695.599	44711.917
	35695.882	44711.251
	35687.607	44707.736
	35683.241	44718.016
	35682.977	44717.904
	35682.803	44718.313
	35677.166	44715.919
	35681.543	44705.614
	35681.435	44705.568
	35681.433	44705.573
	35663.662	44698.026
	35663.254	44698.987
	35631.182	44685.365
	35627.766	44693.370
	35627.650	44693.321
	35627.641	44693.336
	35626.617	44692.681
	35625.596	44692.028
	35624.578	44691.367
	35623.613	44690.636
	35622.699	44689.452

THE SCHEDULE — continued

First column	Second column	
The Authority	Protected Area	
3	5622.181	44688.050
3	5622.103	44686.557
3	5622.474	44685.106
3	5623.061	44683.726
3	5624.192	44681.061
3	5626.197	44681.912
3	5626.589	44680.988
3	5624.536	44680.116
3	5619.677	44678.052
3	5612.774	44675.121
3	5604.490	44671.602
3	5586.818	44664.097
3	5584.507	44663.115
3	5584.503	44663.113
3	5584.391	44663.519
3	5584.342	44663.706
3	5584.296	44663.859
3	5584.243	44664.011
3	5584.184	44664.159
3	5584.120	44664.306
3	5584.049	44664.449
3	5583.973	44664.590
3	5583.900	44664.714
3	5583.805	44664.862
3	5583.712	44664.993
3	5583.615	44665.119
3	5583.512	44665.242

THE SCHEDULE — continued

First column	Second cold	umn
The Authority	Protected A	Area
	35583.405	44665.361
	35583.293	44665.475
	35583.176	44665.585
	35583.056	44665.690
	35582.931	44665.790
	35582.802	44665.885
	35582.669	44665.974
	35582.533	44666.059
	35582.394	44666.137
	35582.252	44666.211
	35582.107	44666.278
	35581.959	44666.340
	35581.809	44666.395
	35581.657	44666.445
	35581.503	44666.488
	35581.348	44666.526
	35581.191	44666.557
	35581.033	44666.582
	35580.874	44666.600
	35580.714	44666.612
	35580.554	44666.618
	35580.394	44666.617
	35580.236	44666.610
	35580.075	44666.596
	35579.916	44666.576
	35579.758	44666.550
	35579.602	44666.517

THE SCHEDULE — continued

First column	Second column	
The Authority	Protected Area	
3557	9.447	44666.479
3557	9.293	44666.434
3557	8.924	44666.311
3557	8.672	44666.226
3557	7.763	44665.916
3557	7.721	44665.902
3557	7.568	44665.849
3557	7.569	44665.845
3557	5.660	44665.145
3557	3.751	44664.445
3557	3.656	44664.409
3557	3.652	44664.418
3557	3.589	44664.393
3557	2.613	44664.005
3557	2.413	44663.923
3557	1.021	44663.362
3556	9.637	44662.785
3556	8.258	44662.192
3556	6.887	44661.584
3556	5.522	44660.961
3556	4.165	44660.322
3556	2.815	44659.668
3556	1.473	44658.998
3556	0.136	44658.312
3555	8.940	44657.410
3555	8.158	44656.134
3555	7.901	44654.659

THE SCHEDULE — continued

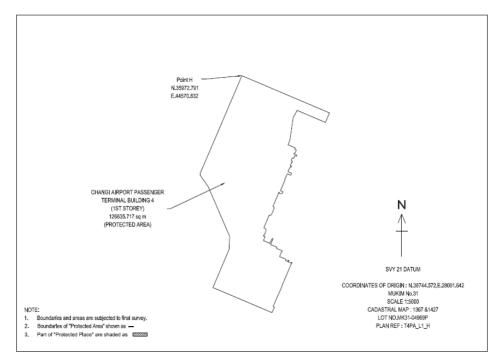
8

First column	Second cold	umn
The Authority	Protected A	Area
	35558.202	44653.194
	35558.546	44652.539
	35558.775	44652.152
	35558.771	44652.150
	35554.109	44650.170
	35537.542	44643.134
	35530.638	44640.202
	35526.499	44638.444
	35523.735	44637.270
	35522.541	44636.763
	35520.836	44636.038
	35519.775	44638.536
	35519.041	44639.844
	35518.034	44640.966
	35516.814	44641.834
	35515.447	44642.413
	35513.975	44642.683
	35512.479	44642.626
	35511.029	44642.249
	35499.208	44637.228
	35499.755	44635.941
	35496.925	44634.739
	35496.065	44636.763
	35495.881	44636.685
	35494.626	44639.640
	35482.988	44634.697
	35474.939	44653.649

First column	Second cold	umn
The Authority	Protected A	Area
	35476.169	44654.172
	35475.905	44654.794
	35487.975	44659.920

to the point of commencement (Point H).

The boundaries of "Changi Airport Passenger Terminal Building 4 (1st Storey)" are more particularly delineated in the Survey Plan Ref. No. T4PA_L1_H set out below.



First column

The Authority

Chief Executive Officer, Changi Airport Group (Singapore) Pte. Ltd. Second column

Protected Area

(2) Changi Airport Passenger Terminal Building 4 (1st Storey Mezzanine)

All that area comprised in part of Land Lot 4969P in Mukim No. 31 (Changi), occupied by "Changi Airport Passenger Terminal Building 4 (1st Storey Mezzanine)" containing:

(a) An area of about 327.969 square metres and bounded approximately as follows:

Commencing at Point J1 which is 35754.426 metres North and 44727.609 metres East the Singapore Land Authority SVY 21 Datum, the boundaries run along coordinates successive lines of approximately as follows:

Northing Easting

First column	Second column	
The Authority	Protected Area	
	35754.426	44727.609
	35750.757	44736.248
	35728.974	44726.997
	35726.315	44733.257
	35723.997	44732.273
	35725.410	44728.944
	35726.920	44729.585
	35730.071	44722.165
	35723.872	44719.532
	35719.242	44730.435
	35717.316	44729.617
	35729.411	44701.141
	35717.900	44696.250
	35717.946	44696.142
	35714.608	44694.724
	35715.612	44692.348
	35718.313	44693.495
	35718.137	44693.909
	35724.127	44696.453
	35723.564	44697.780
	35733.088	44701.825
	35732.395	44703.455
	35736.560	44705.224
	35732.821	44714.028
	35736.455	44715.579
	35734.944	44719.118
	35731.989	44726.042

First column Second column

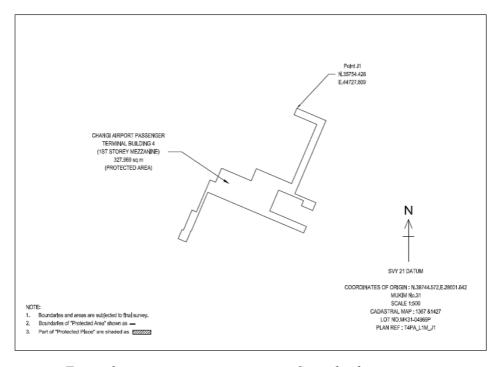
The Authority Protected Area

35749.609 44733.526

35752.479 44726.769

to the point of commencement (Point J1).

The boundaries of "Changi Airport Passenger Terminal Building 4 (1st Storey Mezzanine)" referred to in sub-paragraph (a) are more particularly delineated in the Survey Plan Ref. No. T4PA L1M J1 set out below.



First column

The Authority

Second column

Protected Area

(b) An area of about 46.879 square metres and bounded approximately as follows:

Commencing at Point J2 which is 35471.000 metres North and 44641.561 metres East of the Singapore Land Authority SVY 21 Datum, the boundaries run along successive lines of coordinates approximately as follows:

Northing	Easting
35471.000	44641.561
35469.304	44645.554
35459.349	44641.326
35459.354	44641.329
35461.043	44637.337

First column

The Authority

Second column

Protected Area

35464.773

44638.921

to the point of commencement (Point J2).

(c) An area of about 489.421 square metres and bounded approximately as follows:

Commencing at Point J3 which is 35469.930 metres North and 44666.475 metres East of the Singapore Land Authority SVY 21 Datum, the boundaries run along successive lines of coordinates approximately as follows:

Northing	Easting
35469.930	44666.475
35466.218	44675.269
35465.864	44676.101
35466.129	44676.213
35464.977	44678.926
35455.565	44674.927
35453.996	44678.620
35452.174	44677.846
35449.656	44683.775
35431.950	44676.256
35429.567	44681.867
35417.928	44676.923
35418.172	44676.802
35415.859	44676.161
35417.896	44671.659
35422.017	44673.503

First column Second column

The Authority Protected Area

35421.057 44675.762 35428.572 44678.954

35434.276 44665.522

to the point of commencement (Point J3).

The boundaries of "Changi Airport Passenger Terminal Building 4 (1st Storey Mezzanine)" referred to in sub-paragraphs (b) and (c) are more particularly delineated in the Survey Plan Ref. No. T4PA_L1M_J2 set out below.

CHANGI AIRPORT PASSENGER TERMINAL BUILDING 4 (1ST STOREY MEZZANINE) (PROTECTED AREA) SVY 21 DATUM COORDINATES OF ORIGIN : N.38744 572 E 28001.642 MUKIM No.31 SCALE 1:500 NOTE: CADASTRAL MAP: 1367 &1427 Boundarles and areas are subjected to final survey. LOT NO MK31-04969F 2. Boundaries of "Protected Area" shown as PLAN REF : T4PA_L1M_J2

THE SCHEDULE — continued

First column

Part of "Protected Place" are shaded as

The Authority

Airport Group (Singapore) Pte. Ltd.

Second column

Protected Area

Chief Executive Officer, Changi (3) Changi Airport Passenger **Terminal** Building 4 (2nd Storey)

> All that area comprised in part of Land Lot 4969P in Mukim No. 31 (Changi), occupied by "Changi Airport Passenger Terminal Building 4 (2nd Storey)" containing of about an area 21668.053 square metres and bounded approximately as follows:

> Commencing at Point K which is 35763.966 metres North and 44705.278 metres East of the Singapore Land Authority SVY 21 Datum, the boundaries run along successive lines of coordinates approximately as follows:

> > Northing Easting

THE SCHEDULE — continued

First column	Second column	
The Authority	Protected Area	
	35763.966	44705.278
	35736.077	44693.433
	35736.243	44693.042
	35735.737	44692.827
	35735.803	44692.671
	35721.375	44686.543
	35722.020	44685.024
	35709.825	44679.845
	35709.180	44681.363
	35679.956	44668.952
	35680.601	44667.433
	35668.406	44662.253
	35667.761	44663.772
	35638.537	44651.360
	35639.182	44649.842
	35626.987	44644.662
	35626.342	44646.181
	35597.118	44633.769
	35597.763	44632.250
	35585.567	44627.071
	35584.922	44628.589
	35555.699	44616.178
	35556.344	44614.659
	35544.148	44609.479
	35543.503	44610.998
	35514.280	44598.586
	35514.925	44597.068

THE SCHEDULE — continued

18

First column	Second colu	emn
The Authority	Protected A	rea
	35502.729	44591.888
	35502.084	44593.407
	35486.741	44586.890
	35486.693	44587.003
	35486.135	44586.769
	35486.158	44586.715
	35473.592	44581.378
	35473.493	44581.611
	35471.766	44580.878
	35464.887	44597.075
	35464.732	44597.009
	35462.908	44596.234
	35460.700	44595.297
	35456.285	44593.422
	35454.337	44592.594
	35445.241	44588.731
	35443.287	44593.333
	35462.931	44601.676
	35445.897	44641.782
	35426.210	44633.420
	35425.088	44636.061
	35444.288	44644.216
	35444.756	44644.469
	35443.927	44646.421
	35445.768	44647.202
	35445.781	44647.172
	35452.047	44649.834

THE SCHEDULE — continued

First column	Second column	
The Authority	Protected Area	
	35445.085	44666.226
	35444.994	44666.388
	35438.342	44663.563
	35438.412	44663.398
	35437.767	44663.124
	35437.733	44663.205
	35417.221	44654.493
	35415.920	44657.558
	35434.356	44665.388
	35428.651	44678.821
	35427.764	44678.444
	35426.923	44680.425
	35429.701	44681.605
	35431.519	44677.324
	35441.621	44681.624
	35442.492	44679.573
	35448.021	44681.952
	35445.176	44688.719
	35447.505	44689.708
	35447.302	44690.187
	35453.511	44692.824
	35455.376	44688.434
	35454.799	44688.189
	35455.219	44687.200
	35450.502	44685.196
	35453.972	44677.028
	35452.697	44676.486

1 11 11	\ 1	 	— continued
11112	1)(/	ULE -	— сопинива

First column	Second colu	mn
The Authority	Protected A	rea
	35452.819	44676.198
	35452.691	44676.143
	35454.626	44671.585
	35454.376	44671.479
	35454.847	44670.370
	35455.628	44668.563
	35448.799	44665.663
	35452.553	44656.826
	35454.598	44657.694
	35455.682	44655.141
	35476.694	44664.064
	35477.915	44661.190
	35482.087	44651.497
	35547.658	44679.346
	35543.774	44688.490
	35584.739	44705.889
	35584.548	44706.180
	35584.487	44706.276
	35584.480	44706.286
	35584.017	44707.061
	35583.819	44707.614
	35584.189	44709.030
	35584.195	44709.037
	35584.307	44709.160
	35585.325	44710.089
	35585.340	44710.101
	35586.511	44710.982

THE SCHEDULE — continued

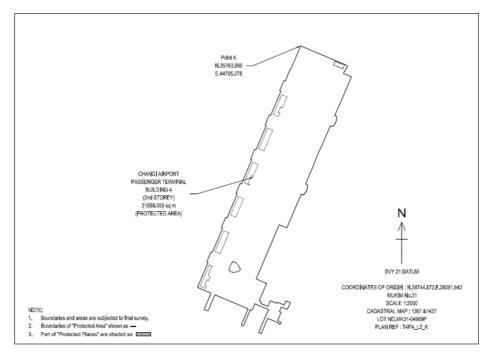
First column	Second column	
The Authority	Protected Area	
	35587.776	44711.755
	35587.789	44711.762
	35589.110	44712.400
	35590.500	44712.913
	35591.934	44713.289
	35593.396	44713.523
	35594.795	44713.613
	35594.952	44713.609
	35596.234	44712.901
	35596.503	44712.362
	35596.738	44711.494
	35596.748	44711.446
	35596.837	44711.027
	35624.122	44722.615
	35624.269	44722.271
	35640.446	44729.141
	35640.300	44729.486
	35667.581	44741.067
	35667.387	44741.363
	35667.325	44741.459
	35667.319	44741.469
	35666.864	44742.230
	35666.654	44742.813
	35667.027	44744.213
	35667.031	44744.218
	35668.171	44745.278
	35669.349	44746.165

First column	Second colu	mn
The Authority	Protected A	rea
	35670.614	44746.937
	35670.627	44746.945
	35671.948	44747.583
	35671.962	44747.589
	35673.339	44748.096
	35673.353	44748.101
	35674.772	44748.472
	35674.787	44748.475
	35676.234	44748.706
	35676.253	44748.708
	35677.798	44748.791
	35679.072	44748.084
	35679.341	44747.544
	35679.576	44746.677
	35679.579	44746.664
	35679.684	44746.208
	35693.927	44752.257
	35693.826	44752.496
	35726.547	44766.394
	35726.647	44766.159
	35726.686	44766.175
	35728.892	44761.004
	35728.734	44760.934
	35730.516	44756.737
	35733.330	44757.932
	35733.066	44758.553
	35736.584	44760.047

First column	Second column		
The Authority	Protected A	rea	
	35736.504	44760.236	
	35739.995	44761.719	
	35740.157	44761.337	
	35744.910	44750.144	

to the point of commencement (Point K).

The boundaries of "Changi Airport Passenger Terminal Building 4 (2nd Storey)" are more particularly delineated in the Survey Plan Ref. No. T4PA_L2_K set out below.



First column

The Authority

Chief Executive Officer, Changi Airport Group (Singapore) Pte. Ltd. Second column

Protected Area

(4) Changi Airport Passenger Terminal Building 4 (2nd Storey Mezzanine)

All that area comprised in part of Land Lot 4969P in Mukim No. 31 (Changi), occupied by "Changi Airport Passenger Terminal Building 4 (2nd Storey Mezzanine)" containing:

(a) An area of about 3186.994 square metres and bounded approximately as follows:

Commencing at Point L1 which is 35763.966 metres North and 44705.278 metres East of the Singapore Land Authority SVY 21 Datum, the boundaries run along successive lines of coordinates approximately as follows:

THE SCHEDULE — continued

First column	Second column	
The Authority	Protected Area	
	Northing	Easting
	35763.966	44705.278
	35721.350	44687.179
	35693.564	44752.602
	35726.499	44766.591
	35730.395	44757.419
	35736.582	44760.046
	35736.501	44760.235
	35739.993	44761.723
	to the point of	commencement

(Point L1).

(b) An area of about 5155.206 square metres and bounded approximately as follows:

Commencing at Point L2 which is 35494.270 metres North and 44641.206 metres East of the Singapore Land Authority SVY 21 Datum, the boundaries run along successive lines of coordinates approximately as follows:

Northing	Easting
35494.270	44641.206
35480.850	44643.089
35494.416	44604.601
35496.051	44602.785
35496.810	44601.761
35497.291	44601.032
35496.998	44598.683
35486.402	44594.183

26

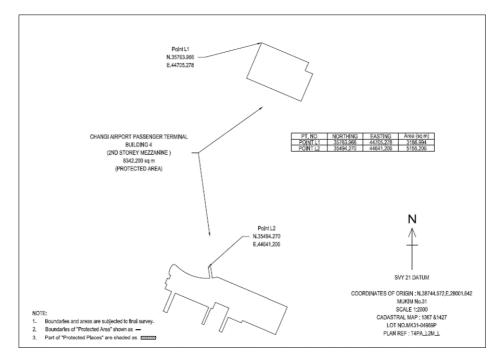
First column	Second column	
The Authority	Protected Area	
	35484.508	44595.604
	35484.364	44596.210
	35479.978	44594.347
	35480.868	44592.251
	35474.617	44589.596
	35473.714	44591.723
	35468.212	44589.386
	35464.853	44597.294
	35441.238	44587.265
	35439.365	44591.675
	35462.926	44601.682
	35445.895	44641.781
	35426.177	44633.406
	35425.056	44636.048
	35444.773	44644.422
	35443.927	44646.415
	35451.914	44649.807
	35445.022	44666.034
	35438.423	44663.232
	35417.317	44654.268
	35415.921	44657.553
	35433.919	44665.203
	35427.188	44681.050
	35430.047	44682.264
	35428.749	44685.318
	35428.743	44685.315
	35428.394	44686.139

THE SCHEDULE — continued

First column	Second colum	ın
The Authority	Protected Are	ea
	35428.343	44686.258
	35419.088	44708.049
	35418.879	44708.620
	35414.417	44718.589
	35412.991	44721.947
	35423.794	44726.535
	35423.781	44726.568
	35441.262	44733.992
	35441.277	44733.955
	35446.278	44736.079
	35453.035	44720.170
	35452.990	44720.151
	35456.010	44713.040
	35456.287	44713.158
	35482.263	44651.996
	35481.139	44646.018
	35494.679	44644.117
	to the point of	commencement

(Point L2).

The boundaries of "Changi Airport Passenger Terminal Building 4 (2nd Storey Mezzanine)" referred to in sub-paragraphs (a) and (b) are more particularly delineated in the Survey Plan Ref. No. T4PA_L2M_L set out below.



First column

The Authority

Chief Executive Officer, Changi Airport Group (Singapore) Pte. Ltd. Second column

Protected Area

(5) Changi Airport Passenger Terminal Building 4 (3rd Storey)

All that area comprised in part of Land Lot 4969P in Mukim No. 31 (Changi), occupied by "Changi Airport Passenger Terminal Building 4 (3rd Storey)" containing:

(a) An area of about 1810.666 square metres and bounded approximately as follows:

Commencing at Point M1 which is 35759.819 metres North and 44713.635 metres East of the Singapore Land Authority SVY 21 Datum, the boundaries run along successive lines of coordinates approximately as follows:

THE SCHEDULE — continued

First column	Second column	
The Authority	Protected Area	
	Northing	Easting
	35759.819	44713.635
	35736.189	44769.272
	35708.225	44757.395
	35724.175	44719.841
	35724.784	44720.100
	35728.473	44711.414
	35729.027	44711.649
	35729.028	44711.646
	35732.432	44703.632
	35736.257	44705.257
	35736.517	44705.367
	35737.103	44703.987
	to the point of (Point M1).	commencement

(b) An area of about 687.777 square metres and bounded approximately as follows:

Commencing at Point M2 which is 35472.522 metres North and 44592.730 metres East of the Singapore Land Authority SVY 21 Datum, the boundaries run along successive lines of coordinates approximately as follows:

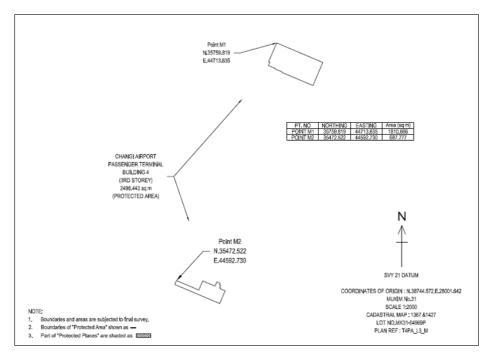
Northing	Easting
35472.522	44592.730
35467.726	44590.694
35444.736	44644.825
35458.268	44650.572

THE	SCHED	IIIE	continued
THE	SCHED	ULL —	continued

30

First column	Second column		
The Authority	Protected Area		
	35458.273	44650.561	
	35460.134	44651.351	
	35462.063	44646.809	
	35462.731	44645.237	
	35464.124	44645.828	
	35464.563	44644.793	
	35466.940	44645.803	
	35467.462	44644.574	
	35469.390	44645.393	
	35471.079	44641.416	
	35465.787	44639.169	
	35468.838	44631.986	
	35468.850	44631.991	
	35472.099	44624.340	
	35461.084	44619.662	
	to the point of (Point M2).	commencement	
	The boundaries of	"Changi Airport	

The boundaries of "Changi Airport Passenger Terminal Building 4 (3rd Storey)" referred to in sub-paragraphs (a) and (b) are more particularly delineated in the Survey Plan Ref. No. T4PA_L3_M set out below.



Made on 19 December 2017.

LAI CHUNG HAN
Second Permanent Secretary,
Ministry of Home Affairs,
Singapore.

[MHA (PS) 12/2/06; AG/LEGIS/SL/256/2015/2 Vol. 2]