First published in the Government Gazette, Electronic Edition, on 8 December 2020 at 5 pm.

# No. S 999

# INFRASTRUCTURE PROTECTION ACT 2017 (ACT 41 OF 2017)

# INFRASTRUCTURE PROTECTION (PROTECTED PLACES) (NO. 16) ORDER 2020

### ARRANGEMENT OF PARAGRAPHS

## Paragraph

- 1. Citation and commencement
- 2. Premises declared to be protected places
- 3. Revocations
  The Schedule

In exercise of the powers conferred by sections 14(1) and 19(1) of the Infrastructure Protection Act 2017, the Minister for Home Affairs makes the following Order:

### Citation and commencement

1. This Order is the Infrastructure Protection (Protected Places) (No. 16) Order 2020 and comes into operation on 9 December 2020.

# Premises declared to be protected places

2. The premises described in the second column of the Schedule are declared to be protected places for the purposes of the Act, and the person specified in the first column of that Schedule is designated as the authority of the corresponding protected place.

### Revocations

- **3.**—(1) The Protected Places (No. 7) Order 2002 (G.N. No. S 546/2002) is revoked.
- (2) The Protected Places (No. 9) Order 2003 (G.N. No. S 395/2003) is revoked.

- (3) Item (13) of the Schedule to the Protected Places (Consolidation) Order (O 4) is deleted.
- (4) Item (11) of the Schedule to the Protected Places (Consolidation) Order (O 14) is deleted.

# THE SCHEDULE

Paragraph 2

First column

Second column

The Authority

Protected Place

1. Base Commander TUAS NAVAL BASE

All that area comprised in part of State Land Lots 03825K, 04275V, 99963K, 99964N, 99852W, 99854P and 03823T in Mukim No. 7 (TUAS) occupied by "TUAS NAVAL BASE" containing an area of about 774,092 square metres and bounded approximately as follows:

Commencing at the northernmost corner of the boundary of "TUAS NAVAL BASE" at a point 31,423.2 metres North and 8,496.8 metres East of the Singapore Land Authority origin of coordinates (30,000 metres North and 30,000 metres East), the boundaries run along successive lines of bearings and distances as follows:

Bearing	Distance in metres
133° 23″	15.3
125° 55″	116.7
141° 19″	267.1
155° 29″	39.6
156° 27″	128.5
150° 53″	23.8
139° 44″	24.0
128° 35″	24.0
117° 28″	21.9
110° 44″	29.4
108° 25″	27.3
106° 06″	27.3

	THE SCHEDULE —	- continued
First column	Se	econd column
The Authority	Protected Place	
	103° 46″	27.3
	101° 26″	27.2
	99° 06″	27.4
	92° 27″	23.3
	88° 08″	23.2
	83° 48″	23.2
	79° 30″	23.2
	75° 12″	23.2
	70° 53″	23.2
	66° 34″	23.2
	62° 16″	23.2
	57° 41″	18.5
	52° 42″	18.5
	47° 51″	12.4
	140° 28″	347.2
	230° 28″	5.0
	140° 28″	134.0
	230° 28″	331.4
	230° 28″	19.9
	239° 31″	537.1 (across the sea)
	190° 07″	177.0 (across the sea)
	319° 41″	726.7 (across the sea)
	354° 47″	225.4 (across the sea)
	50° 26″	301.0 (across the sea)
	50° 26″	60.9
	50° 26″	228.3
	336° 25″	40.2

THE SCHEDULE — continued		ed
First column	Second cold	umn
The Authority	Protected Place	
	335° 27″	36.8
	321° 18″	261.6
	305° 54″	114 6

to the point of commencement.

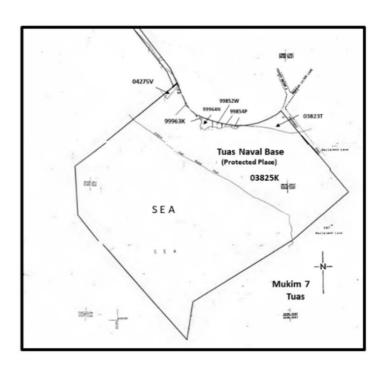
313° 25"

43° 23″

The boundaries of "TUAS NAVAL BASE" are more particularly delineated in the Survey Plan set out below.

17.3

21.6



## THE SCHEDULE — continued

First column

Second column

The Authority

Protected Place

2. Commander, Changi Air Base

# CHANGI AIR BASE (EAST)

All that area comprised in part of State Land Lots 05070T, 05292P and 05322K pt in Mukim No. 31 (CHANGI) occupied by "CHANGI AIR BASE (EAST)" containing an area of about 3,856,036 square metres and bounded approximately as follows:

Commencing at the northernmost corner of the boundary of "CHANGI AIR BASE (EAST)" at a point 38,396.068 metres North and 48,411.439 metres East of the Singapore Land Authority origin of coordinates (30,000 metres North and 30,000 metres East), the boundaries run along successive lines of bearings and distances approximately as follows:

Distance in metres
100.000
485.000
613.500
10.451
10.451
10.451
10.451
10.451
10.451
10.451
10.451
10.451
10.451
10.451

	THE SCHEDULE — conti	nued
First column	Second c	olumn
The Authority	Protected	Place
	177° 41′ 57″	10.451
	183° 19′ 27″	10.451
	188° 56′ 57″	10.451
	194° 34′ 27″	10.451
	200° 11′ 57″	10.451
	203° 00′ 42″	3812.000
	206° 45′ 42″	10.661
	214° 15′ 42″	10.661
	221° 45′ 42″	10.661
	229° 15′ 42″	10.661
	236° 45′ 42″	10.661
	244° 15′ 42″	10.661
	251° 45′ 42″	10.661
	259° 15′ 42″	10.661
	266° 45′ 42″	10.661
	274° 15′ 42″	10.661
	281° 45′ 42″	10.661
	289° 15′ 42″	10.661
	293° 00′ 42″	418.500
	203° 00′ 42″	1438.644
	294° 48′ 42″	35.017
	23° 00′ 42″	1437.544
	293° 00′ 42″	185.000
	203° 00′ 42″	105.000
	293° 00′ 42″	100.000
	23° 00′ 42″	485.000

130.000

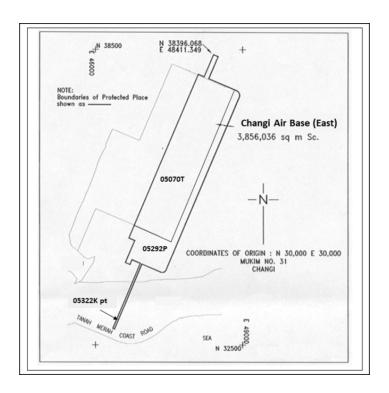
293° 00′ 42″

THE SCHEDULE — continued

First column	Second c	column
The Authority	Protected Place	
	23° 00′ 42″	3620.000
	113° 00′ 42″	130.000
	23° 00′ 42″	485.000

to the point of commencement.

The boundaries of "CHANGI AIR BASE (EAST)" are more particularly delineated in the Survey Plan set out below.



## THE SCHEDULE — continued

First column

Second column

The Authority

Protected Place

3. Commander, Sembawang Air Base CHONG PANG CAMP (SITE A)

All that area comprised in part of State Land Lots 99447C and 5019M in MUKIM No. 13 (SEMBAWANG) occupied by "CHONG PANG CAMP (SITE A)" containing an area of about 24,151 square metres and bounded approximately as follows:

Commencing at a point of "CHONG PANG CAMP (SITE A)" which point is 46,017.148 metres North and 26,994.232 metres East of the Singapore Land Authority origin of coordinates (30,000 metres North and 30,000 metres East), the boundaries run along successive lines of bearings and distances approximately as follows:

Bearing	Distance in metres
183° 11′ 20″	57.883
183° 11′ 20″	121.946
183° 11′ 20″	121.886
183° 11′ 20″	101.993
322° 20′ 01″	62.803
334° 52′ 57″	14.825
342° 03′ 44″	26.661
0° 05′ 09″	137.744
0° 05′ 09″	185.336
96° 29′ 00″	75.320

to the point of commencement.

THE SCHEDULE — continued

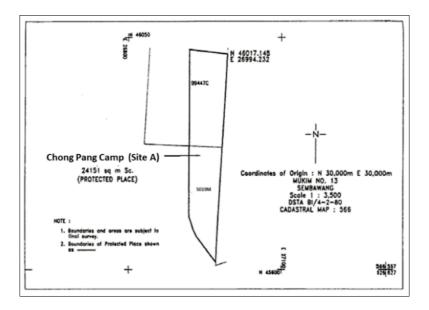
First column

Second column

The Authority

Protected Place

The boundaries of "CHONG PANG CAMP (SITE A)" are more particularly delineated in the Survey Plan set out below.



THE	SCHEDUL	LE — continu	ıed
	SCHEDUL	commu	eu

First column

The Authority

Second column

Protected Place

4. Commander, Sembawang Air Base CHONG PANG CAMP (SITE B)

All that area comprised in part of State Land Lots 6029A, 44T, 1257K and 778X in MUKIM No. 13 (SEMBAWANG) occupied by "CHONG PANG CAMP (SITE B)" containing an area of about 161,967 square metres and bounded approximately as follows:

Commencing at a point northernmost of "CHONG PANG CAMP (SITE B)" which point is 46,308.044 metres North and 27,129.587 metres East of the Singapore Land Authority origin of coordinates (30,000 metres North and 30,000 metres East), the boundaries run along successive lines of bearings and distances approximately as follows:

Bearing	Distance in metres
94° 03′ 04″	11.955 (along existing footpath)
120° 23′ 53″	11.955 (along existing footpath)
132° 58′ 51″	11.955 (along existing drain)
135° 35′ 57″	11.955 (along existing drain)
143° 26′ 53″	11.955 (along existing drain)
162° 55′ 30″	150.573 (along existing drain)
163° 17′ 10″	11.612 (along existing drain)
165° 15′ 00″	11.740 (along existing drain)
167° 22′ 00″	11.750 (along existing drain)
168° 20′ 20″	11.658 (along existing drain)
170° 12′ 30″	17.568 (along existing drain)
170° 12′ 30″	4.460 (along existing drain)
172° 40′ 10″	20.004 (along existing drain)
175° 11′ 10″	29.178 (along existing drain)

	THE SCHEDULE	— continued
First column		Second column
The Authority		Protected Place
	176° 44′ 20″	177.052 (along existing drain)
	176° 36′ 20″	37.452 (along existing drain)
	176° 40′ 20″	47.984 (along existing drain)
	171° 52′ 30″	5.846 (along existing drain)
	181° 51′ 24″	42.029 (along existing drain)
	176° 04′ 30″	99.690 (along existing service road)
	287° 34′ 30″	161.760 (along existing wall)
	251° 02′ 40″	26.730 (along existing wall)
	251° 02′ 40″	27.576 (along existing wall)
	251° 02′ 40″	24.254 (along existing wall)
	251° 02′ 40″	65.198
	3° 11′ 20″	108.376 (along existing drain)
	3° 11′ 20″	121.886 (along existing drain)
	3° 11′ 20″	121.946 (along existing drain)
	3° 11′ 20″	119.500 (along existing drain)
	1° 45′ 30″	189.934 (on top of existing box culvert)
	1° 45′ 30″	22.628 (along existing drain)
	92° 43′ 52″	8.802 (along existing footpath)
	90° 02′ 29″	15.195 (along existing parapet wall)
	87° 21′ 02″	15.195 (along existing parapet wall)

wall)

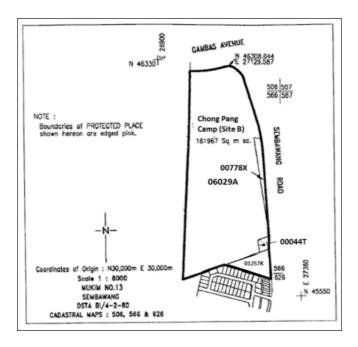
84° 39′ 38″ 15.195 (along existing footpath)

THE SCHEDULE —	continued
----------------	-----------

First column		Second column
The Authority		Protected Place
	81° 58′ 13″	15.195 (along existing footpath)
	79° 16′ 45″	15.195 (along existing footpath)
	76° 35′ 24″	15.195 (along existing footpath)
	73° 53′ 57″	15.195 (along existing footpath)
	78 °01′ 09″	11.955 (along existing footpath)

to the point of commencement.

The boundaries of "CHONG PANG CAMP (SITE B)" are more particularly delineated in the Survey Plan set out below.



Made on 4 December 2020.

PANG KIN KEONG Permanent Secretary, Ministry of Home Affairs, Singapore.

[MHA (PS) 12/2/02; AG/LEGIS/SL/137B/2020/2 Vol. 1]