PROTECTED AREAS AND PROTECTED PLACES ACT (CHAPTER 256, SECTION 5(1))

PROTECTED PLACES (CONSOLIDATION) ORDER

ARRANGEMENT OF PARAGRAPHS

Paragraph	
1.	
2.	
	The Schedule

- **1.** This Order may be cited as the Protected Places (Consolidation) Order.
- 2. The premises described in the second column of the Schedule is hereby declared to be a protected place for the purposes of the Act, and no person shall be in those premises unless he is in the possession of a pass-card or permit issued by the authority specified in the first column of the Schedule or has received the permission of an authorised officer on duty at the premises to enter the premises.

THE SCHEDULE

First column	Second column
The Authority	Protected Place
(1) S 9/2000 [7.1.2000] Commanding Officer, School of Transport	Singapore Armed Forces Driving Circuit.

All that area comprised in part of Lot 2658, part of State Reserve and part of State Land Lot 4527, Mukim No. 23 (PAYA LEBAR), Lots 2397, 2398, 2402, 2552, part of Lots 2399, 2403, part of State Reserve and part of State Land Lots 2549, 2551, Mukim No. 28 (ULU BEDOK) occupied by "SINGAPORE ARMED FORCES DRIVING CIRCUIT" containing an area of

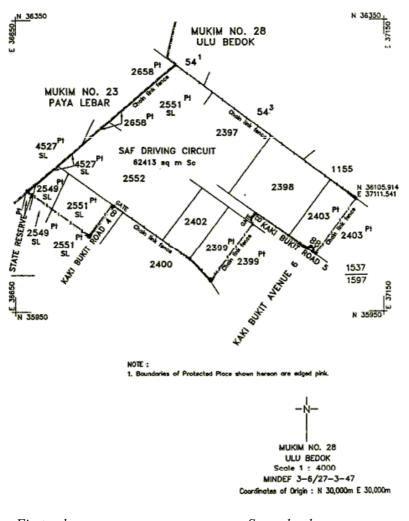
about 62,413 square metres and bounded approximately as follows:

Commencing at the easternmost corner of the perimeter fence of the aforesaid "SINGAPORE ARMED FORCES DRIVING CIRCUIT" which point is 36,105.914 metres North and 37,111.541 metres East of the Survey Department origin of coordinates (30,000 metres North, 30,000 metres East), the boundaries run along successive lines of fence bearings and distances as under:

Bearing	Dis	stance in n	netres
215° 50 34"	94.869		
305° 50 09"	5.651		
35° 16 38"	5.231		
305° 17 06"	6.554	(partly concrete	across a drain)
216° 42 28"	5.259		
305° 42 30"	86.177		
216° 11 50"	12.797	(along across drain)	gate partly a concrete
122° 54 10"	1.588		
160° 39 49"	5.034		
216° 09 47"	96.515		
316° 58 44"	35.321		
305° 50 30"	133.336	. •	gate partly concrete drain)
215° 58 36"	52.915		
305° 41 07"	104.384		
48° 54 29"	266.128		
126° 59 08"	239.095		
126° 32 53"	66.708		

to the point of commencement.

The boundaries of "SINGAPORE ARMED FORCES DRIVING CIRCUIT" are more particularly delineated and edged pink on Survey Plan No. LE/97/212/GAZ filed in the office of the Director, Lands and Estates Organisation, Ministry of Defence, Singapore.



First column

Second column

The Authority

Protected Place

(2) Camp Commandant, CHANGI NAVAL BASE. Changi Naval Base

All that area comprised in part of State Land Lot 4229N in Mukim No. 31 and part of foreshore within the territorial waters of the Republic of Singapore occupied by "CHANGI NAVAL BASE" containing an area of about 969,139.7 square metres and bounded approximately as follows:

Commencing at a point of the aforesaid "CHANGI NAVAL BASE" which point is 33,110.671 metres North and 48,210.206 metres East of the Singapore Land Authority SVY21 Datum, the boundaries run along successive lines of co-ordinates approximately as follows:

Northing	Easting
33,110.671	48,210.206
33,294.591	48,281.072
33,437.079	48,335.974
33,444.542	48,620.595
33,447.481	48,732.671
33,761.973	48,724.425
33,767.421	48,932.239
33,878.783	48,929.319
33,881.782	48,929.240
33,902.829	49,731.964
34,082.064	49,727.266
34,084.790	49,859.872
34,093.014	50,155.949
34,093.474	50,172.493
34,076.144	50,172.930
33,868.213	50,179.024
33,653.886	50,184.649
33,363.498	50,193.163
33,176.976	50,198.632

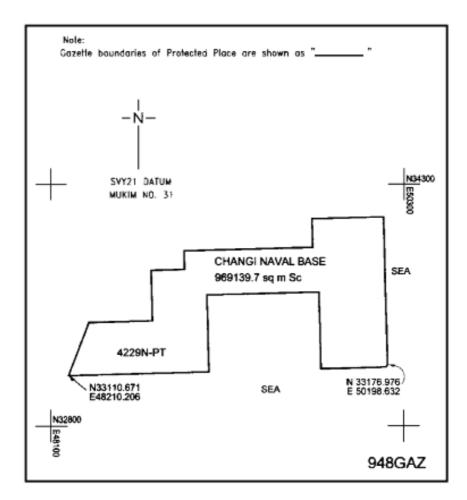
Protected Places		
(Consolidation) Order	[2002 Ed.	p. 5

CAP. 256, O 14

THE SCHEDULE — continued			
33,162.548	50,188.729		
33,161.782	50,159.520		
33,151.953	49,784.665		
33,626.790	49,772.215		
33,608.443	49,072.455		
33,133.606	49,084.905		

The boundaries of "CHANGI NAVAL BASE" are more particularly delineated on the Survey Plan No. 948GAZ filed in the office of the Director, Building and Infrastructure Services, Defence Science and Technology Agency, Singapore, a copy of which is set out below.

[S 540/2010 wef 22/09/2010]



Scale 1: 20000

(3) Deleted by S 702/2008, wef 31/12/2008.

First column Second column

The Authority Protected Place

(4) S 62/2001 Haig Road Camp.

[13.2.2001] Assistant Chief of the General Staff (Training), G6

Army

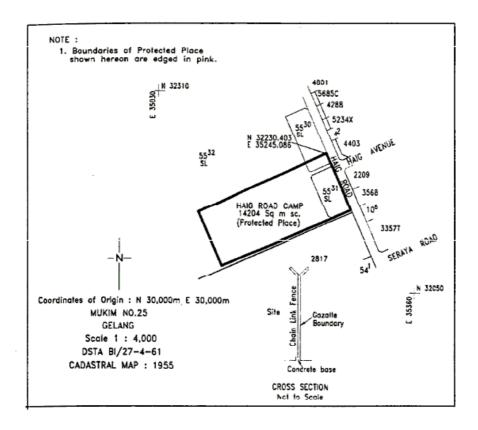
All that area comprised in part of State Land Lots 55-30, 55-31 and 55-32 in MUKIM No. 25 (GELANG) occupied by "HAIG ROAD CAMP" containing an area of about 14,204 square metres and bounded approximately as follows:

Commencing at a point northernmost corner of the aforesaid "HAIG ROAD CAMP" which point is 32,230.403 metres North and 35,245.086 metres East of the Survey Department origin of co-ordinates (30,000 metres North, 30,000 metres East), the boundaries run along successive lines of bearings and distances approximately as under:

Bearing	Dist	ance in metres
156° 11 21"	11.157	(along existing fence)
153° 42 16"	16.645	(along existing gate)
157° 59 35"	52.282	(along existing fence)
244° 47 31"	20.491	(along existing fence)
159° 58 36"	0.598	(along existing fence)
248° 16 53"	1.736	(along existing fence)
308° 37 11"	0.580	(along existing fence)
246° 28 41"	62.393	(along existing fence)
246° 41 23"	41.991	(along existing fence)
247° 21 05"	53.520	(along existing fence)
336° 38 45"	8.933	(along existing fence)
336° 36 16"	12.197	(along existing fence)
336° 09 45"	11.669	(along existing fence)
336° 34 52"	42.661	(along existing fence)
64° 40 14"	21.698	(along existing fence)
65° 34 39"	1.474	(along existing gate)
65° 03 23"	56.093	(along existing fence)
65° 42 26"	27.207	(along existing fence)
65° 06 20"	74.458	(along existing fence)

to the point of commencement.

The boundaries of "HAIG ROAD CAMP" are more particularly delineated and edged pink on Survey Plan No. 25/01/100/GAZ filed in the office of the Director, Building and Infrastructure, Defence Science and Technology Agency, Singapore.



First column

Second column

The Authority

Protected Place

(5) S 82/2001

[14.2.2001]

Managing

- .

Director,

Monetary

Authority of

Singapore

MAS Currency House

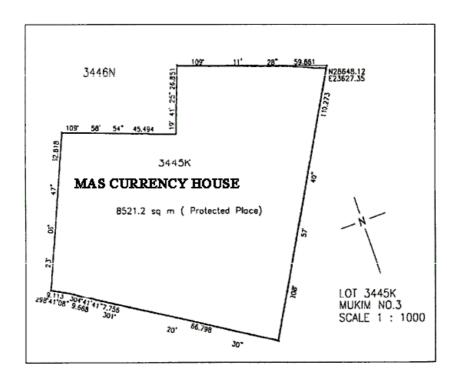
All that area comprised in part of state land lots 3445K, 109 Pasir Panjang Road, occupied by "MONETARY AUTHORITY OF SINGAPORE" containing an area of about 8,521.2 square metres and bounded approximately as follows:

Commencing at the northeastern-most corner of the perimeter fence of the aforesaid "Board of Commissioners of Currency, Singapore" which point is 28,648.12 metres North and 23,627.35 metres East of the Survey Department origin of co-ordinates (30,000 metres North, 30,000 metres East), the boundaries run along successive lines of fence of bearings and distances approximately as under:

Bearing	Distance in metres	
258°58	109.36	(along lines of boundaries walls)
301°20	74.53	(along lines of boundaries walls)
304°20	10.06	along lines of boundaries walls)
298°37	8.62	(along lines of boundaries walls)
23°06	62.71	(along lines of boundaries walls)
109°59	45.50	(along lines of boundaries walls)
19°43	26.61	(along lines of boundaries walls)
109°12	43.06	(along lines of boundaries walls)
111°38	11.26	(along lines of boundaries walls)
109°17	5.30	(along lines of boundaries walls)

to the point of commencement.

The boundaries of "MAS CURRENCY HOUSE" are more particularly delineated in the Plan set out below.



First column

The Authority

(6) Commander,

Commando
Training
Institute

Second column

Protected Place

PASIR RIS CAMP.

All that area comprised in Land Lot 2250K in Mukim No. 29 and occupied by "PASIR RIS CAMP" containing an area of about 261,807.1 square metres and bounded approximately as follows:

Commencing at a point of the aforesaid "PASIR RIS CAMP" which point is 41,390.757 metres North and 39,113.941 metres East of the Singapore Land Authority SVY 21 Datum, the boundaries run along successive lines of coordinates approximately as follows:

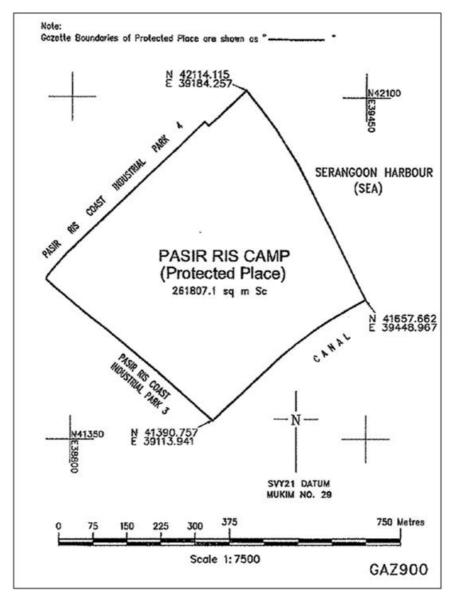
Northing Easting 41,390.757 39,113.941

	THE SCHEDULE — conun	шеи
First column	Second c	column
The Authority	Protected	l Place
	41,391.442	39,113.164
	41,454.264	39,041.904
	41,490.809	39,000.450
	41,598.505	38,871.849
	41,612.764	38,851.775
	41,616.783	38,846.663
	41,649.676	38,806.931
	41,655.332	38,800.099
	41,659.312	38,795.481
	41,680.706	38,770.661
	41,688.645	38,761.450
	41,700.562	38,747.656
	41,701.750	38,746.101
	41,706.909	38,746.138
	41,710.810	38,748.889
	41,747.138	38,779.573
	41,759.581	38,790.533
	41,771.162	38,802.398
	41,887.073	38,925.307
	41,985.468	39,029.640
	42,046.014	39,093.844
	42,037.303	39,102.252
	42,058.140	39,124.493
	42,073.275	39,140.647
	42,098.801	39,167.892
	42,099.502	39,168.640
	42,108.132	39,177.852

THE SCHEDULE —	continued
----------------	-----------

	THE SCHEE SEE		
First column		Second column	
The Authority		Protected Place	
	42,113.541		39,183.625
	42,114.115		39,184.257
	42,073.717		39,217.477
	42,064.011		39,224.732
	42,028.591		39,251.208
	42,000.896		39,268.946
	42,000.286		39,269.337
	41,990.967		39,275.305
	41,951.682		39,300.467
	41,810.320		39,373.204
	41,657.662		39,448.967
	41,647.209		39,430.062
	41,637.585		39,412.781
	41,630.807		39,401.091
	41,614.418		39,372.822
	41,601.663		39,353.943
	41,588.908		39,335.066
	41,561.093		39,298.291
	41,534.459		39,266.474
	41,479.089		39,207.962
	41,441.572		39,168.317
	41,416.135		39,140.675

The boundaries of "PASIR RIS CAMP" are more particularly delineated on the Survey Plan No. GAZ900 filed in the office of the Director, Building and Infrastructure, Defence Science and Technology Agency, Singapore, a copy of which is set out below.



[S 214/2015 wef 15/04/2015]

First column

Second column

The Authority

Protected Place

(7) S 154/2001 [29.3.2001]

1 Total Trace

President, Court
Martial Centre

Singapore Armed Forces Court Martial Centre.

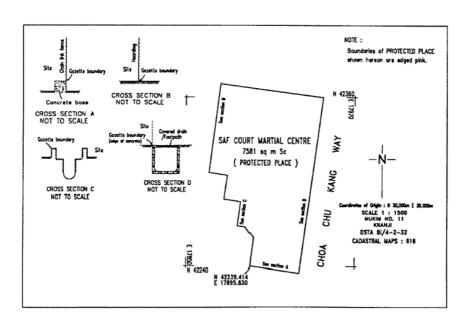
All that area comprised in part of State Land Lot 2173, MUKIM No. 11 (KRANJI), occupied by "SINGAPORE ARMED FORCES COURT MARTIAL CENTRE" containing an area of about 7,581 square metres and bounded approximately as follows:

Commencing at a point southwestern corner of the aforesaid "SINGAPORE ARMED FORCES COURT MARTIAL CENTRE" which point is 42,239.414 metres North and 17,895.830 metres East of the Survey Department origin of co-ordinates (30,000 metres North, 30,000 metres East), the boundaries run along successive lines of bearings and distances approximately as under:

Bearing	Dist	ance in metres
7° 26 08"	20.913	(along existing fence)
322° 30 39"	4.464	(along existing fence)
232° 17 36"	0.753	
322° 28 44"	5.027	(along existing drain)
277° 23 52"	5.484	(along existing drain)
7° 21 57"	18.016	(along existing drain)
277° 09 00"	11.582	
7° 09 00"	17.360	(along existing hoarding)
276° 57 48"	13.737	(along existing hoarding)
7° 44 15"	31.868	(along existing hoarding)
7° 30 34"	29.798	(along existing hoarding)
7° 30 34"	2.120	
97° 30 25"	73.683	
187° 37 09"	27.634	(along existing drain)
187° 35 06"	39.139	(along existing drain)

THE SCHEDULE	— continued	
187° 28 32"	10.003	
187° 33 33"	21.087	(along existing drain)
187° 27 16"	28.124	(along existing drain)
187° 27 16"	0.144	(along existing drain)
277° 39 27"	9.217	
277° 39 27"	12.973	(along existing fence)
277° 40 02"	13.305	(along existing fence)

The boundaries of "SINGAPORE ARMED FORCES COURT MARTIAL CENTRE" are more particularly delineated and edged pink on the Survey Plan No. BI/00/569/GAZ filed in the office of the Director, Building and Infrastructure, Defence Science and Technology Agency, Singapore.



First column

The Authority

Second column

Protected Place

(8) S 240/2001 [27.4.2001]

400 KV SUBSTATION AT AYER RAJAH CRESCENT, SINGAPORE.

Managing
Director of
PowerGrid Ltd

All that area comprised in part of State Land Lots 3106C Mk 3 Pasir Panjang, occupied by "400 KV SUBSTATION AT AYER RAJAH CRESCENT, SINGAPORE" containing an area of about 11,529.1 square metres and bounded approximately as follows:

Commencing at the northeastern-most corner of the perimeter fence of the aforesaid "400 KV SUBSTATION AT AYER RAJAH CRESCENT, SINGAPORE" which the point is 31,106.6 metres North and 23,088.2 metres East of the Survey Department origin of co-ordinates, the boundaries run along successive lines of fence of bearings and distances approximately as under:

Bearing	1	Distance in 1	metres	
213° 21	136.5	(along fence)	chain	link
303° 30	33.3	(along fence)	chain	link
304° 31	1.2	(along w	all)	
32° 51	0.9	(along w	all)	
303° 16	7.6	(across a	gate)	
214° 12	0.9	(along w	all)	
303° 22	10.8	(along w	all)	
216° 05	0.2	(along w	all)	
305° 51	0.3	(along w	all)	
303° 41	25.9	(along fence)	chain	link
25° 10	2.1	(along fence)	chain	link
16° 57	2.1	(along fence)	chain	link

Protected Pla	ices
(Consolidation)	Orde

CAP.	256	\mathbf{O}	141
\sim_{AI} .		\sim	1 1

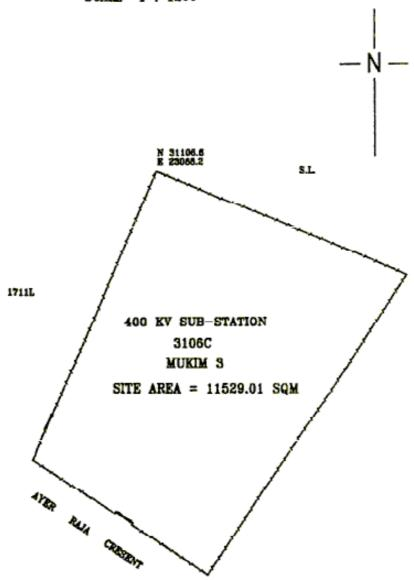
[2002 Ed.	p.	17
-----------	----	----

THE SCHEDUL	E — contin	ued		
22° 46	10.7	(along fence)	chain	link
23° 00	1.2	(across	a gate)	
22° 59	103.6	(along fence)	chain	link

The boundaries of "400 KV SUBSTATION AT AYER RAJAH CRESCENT, SINGAPORE" are more particularly delineated in the Plan set out below.

AYER RAJA CRESENT 400 KV SUB-STATION MUKIM NO. 3

SCALE 1: 1200



First column

Second column

The Authority

Protected Place

(9) S 241/2001 [27.4.2001] Managing Director of PowerGrid Ltd 230 KV SUBSTATION AT PENG NGUAN STREET, SINGAPORE.

All that area comprised in lot 2642X Mk 1, occupied by "230 KV SUBSTATION AT PENG NGUAN STREET, SINGAPORE" containing an area of about 5,053.6 square metres and bounded approximately as follows:

Commencing at the northeastern-most corner of the perimeter fence of the aforesaid "230 KV SUBSTATION AT PENG NGUAN STREET, SINGAPORE" which point is 27,821.2 metres North and 29,454.1 metres East of the Survey Department origin of co-ordinates (30,000 metres North, 30,000 metres East), the boundaries run along successive lines of fence of bearings and distances as under:

Bearing	L	Distance in metres	
141° 10	3.5	(along chain lefence)	ink
232° 02	0.2	(along chain lefence)	ink
141° 36	6.0	(across a gate)	
52° 02	0.2	(along chain lefence)	ink
141° 44	77.6	(along chain lefence)	ink
243° 38	60.4	(along chain lefence)	ink
315° 38	54.2	(along chain lefence)	ink
226° 33	0.4	(along wall)	
321° 24	9.8	(along wall)	
51° 39	0.3	(along wall)	

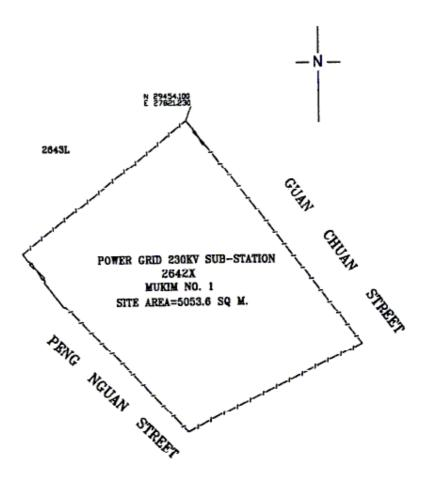
Protected F	Places
(Consolidation	n) Order

[(CAP.	256,	O	14

THE SCHED	OULE — continue	ed		
322° 04	0.2	(along fence)	chain	link
49° 15	0.2	(along fence)	chain	link
321° 27	8.0	(across	a gate)	
232° 58	3 0.2	(along fence)	chain	link
322° 05	5 2.8	(along fence)	chain	link
51° 46	33.2	(along fence)	chain	link
51° 41	31.7	(along fence)	chain	link

The boundaries of "230 KV SUBSTATION AT PENG NGUAN STREET, SINGAPORE" are more particularly delineated in the Plan set out below.

PENG NGUAN 230 KV SUB-STATION MUKIM NO. 1 SCALE 1:750



First column

Second column

The Authority

Protected Place

(10) S 242/2001 [27.4.2000] PIONEER TERMINAL BUILDING AT PIONEER

Managing Director of

SECTOR 1, SINGAPORE.

PowerGrid Ltd

All that area comprised in Lot 2924T MK 7, occupied by "PIONEER TERMINAL BUILDING AT

PIONEER SECTOR 1, SINGAPORE" containing an area of about 12,163.7 square metres and bounded approximately as follows:

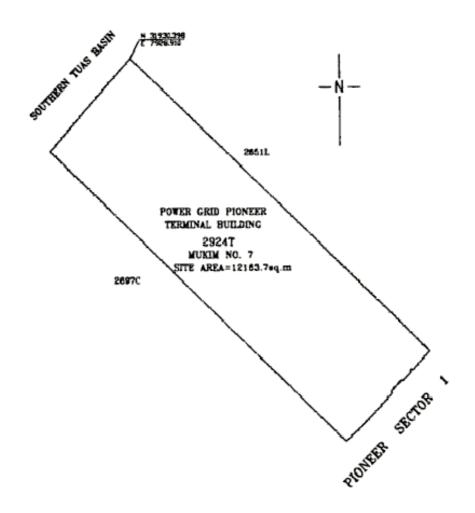
Commencing at the northeastern-most corner of the perimeter fence of the aforesaid "PIONEER TERMINAL BUILDING AT PIONEER SECTOR 1, SINGAPORE" which point is 31,930.4 metres North and 7,928.8 metres East of the Survey Department origin of co-ordinates, the boundaries run along successive lines of fence of bearings and distances as under:

Bearing	Dis	tance in n	netres	
133° 25	78.9	(along fence)	chain	link
133° 27	125.6	(along fence)	chain	link
224° 04	12.5	(along fence)	chain	link
313° 37	0.9	(along fence)	chain	link
223° 12	1.0	(along fence)	chain	link
134° 41	0.8	(along w	all)	
223° 32	6.0	(along w	all)	
315° 34	0.8	(along w	all)	
228° 28	0.6	(along fence)	chain	link
223° 37	6.0	(across a	gate)	
225° 26	1.2	(along fence)	chain	link
136° 21	0.9	along cha	ain link fe	ence)
223° 44	19.9	(along fence)	chain	link
227° 40	12.5	(along fence)	chain	link

THE SCHEDULE	— continue	d		
313° 22	99.9	(along fence)	chain	link
313° 31	101.4	(along fence)	chain	link
41° 18	25.7	(along fence)	chain	link
41° 55	26.0	(along fence)	chain	link
42° 03	2.0	(across a	gate)	
41° 48	6.1	(along fence)	chain	link

The boundaries of "PIONEER TERMINAL BUILDING AT PIONEER SECTOR 1, SINGAPORE" are more particularly delineated in the Plan set out below.

PIONEER TERMINAL BUILDING MUKIM NO. 7 SCALE 1:1200



First column

Second column

The Authority

Protected Place

(11) S 253/2001 [4.5.2001] Commander Air Air Defence Systems Division Complex.

Defence Systems Division

All that area comprised in Lot 1257, State Land Lots 2109, 778 and part of State Land Lot 44, MUKIM No. 13 (SEMBAWANG), occupied by "AIR DEFENCE SYSTEMS DIVISION COMPLEX" containing an area of about 161,967 square metres and bounded approximately as follows:

Commencing at a point northern-most corner of the aforesaid "AIR DEFENCE SYSTEMS DIVISION COMPLEX" which point is 46,308.044 metres North and 27,129.587 metres East of the Survey Department origin of co-ordinates (30,000 metres North, 30,000 metres East), the boundaries run along successive lines of bearings and distances as under:

Bearing	Distance in metres		
94° 03 04"	11.955	(along footpath)	existing
120° 23 53"	11.955	(along footpath)	existing
132° 58 51"	11.955	(along drain)	existing
135° 35 57"	11.955	(along drain)	existing
143° 26 53"	11.955	(along drain)	existing
162° 55 30"	150.573	(along drain)	existing
163° 17 10"	11.612	(along drain)	existing
165° 15 00"	11.740	(along drain)	existing
167° 22 00"	11.750	(along drain)	existing

Protected Pla	ices
(Consolidation)	Order

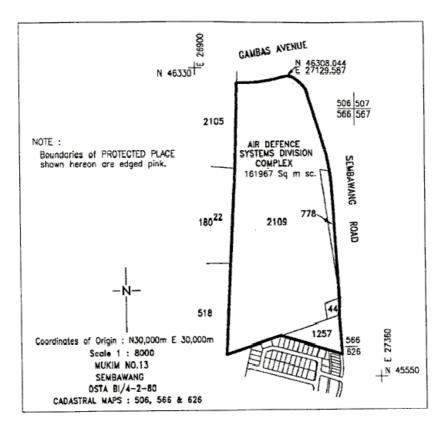
	_
p. 26	2002 Ed.]

[CAP. 256, O 14

 ,			
THE SCHEDULE —	- continued		
168° 20 20"	11.658	(along drain)	existing
170° 12 30"	17.568	(along drain)	existing
170° 12 30"	4.460	(along drain)	existing
172° 40 10"	20.004	(along drain)	existing
175° 11 10"	29.178	(along drain)	existing
176° 44 20"	177.052	(along drain)	existing
176° 36 20"	37.452	(along drain)	existing
176° 40 20"	47.984	(along drain)	existing
171° 52 30"	5.846	(along drain)	existing
181° 51 24"	42.029	(along drain)	existing
176° 04 30"	99.690	(along service roa	existing d)
287° 34 30"	161.760	(along wall)	existing
251° 02 40"	26.730	(along wall)	existing
251° 02 40"	27.576	(along wall)	existing
251° 02 40"	24.254	(along wall)	existing
251° 02 40"	65.198		
3° 11 20"	108.376	(along drain)	existing

THE SO	CHEDULE —	- continued		
39	° 11 20"	121.886	(along drain)	existing
3°	° 11 20"	121.946	(along drain)	existing
3°	° 11 20"	119.500	(along drain)	existing
19	° 45 30"	189.934	(on top of box culvert	_
19	° 45 30"	22.628	along drain)	existing
92	2° 43 52"	8.802	(along footpath)	existing
90	° 02 29"	15.195	(along parapet wal	existing l)
87	o 21 02"	15.195	(along parapet wal	existing 1)
84	° 39 38"	15.195	(along footpath)	existing
81	° 58 13"	15.195	(along footpath)	existing
79	° 16 45"	15.195	(along footpath)	existing
76	5° 35 24"	15.195	(along footpath)	existing
73	° 53 57"	15.195	(along footpath)	existing
78	3 °01 09"	11.955	(along footpath)	existing

The boundaries of "AIR DEFENCE SYSTEMS DIVISION COMPLEX" are more particularly delineated and edged pink on Survey Plan No. 6760-21/00/100/GAZ filed in the office of the Director, Building and Infrastructure, Defence Science and Technology Agency, Singapore.



(12) [Deleted by S 127/2016 wef 24/03/2016]

First column	Second column
The Authority	Protected Place
(13) S 526/2001 [18.10.2001] Catering Maintenance And System Manager SATS Catering	SATS INFLIGHT CATERING CENTRE 1

All that area comprised in part of Lot 3369W MUKIM No. 31 (CHANGI), occupied by "SATS INFLIGHT CATERING CENTRE 1", containing an area of

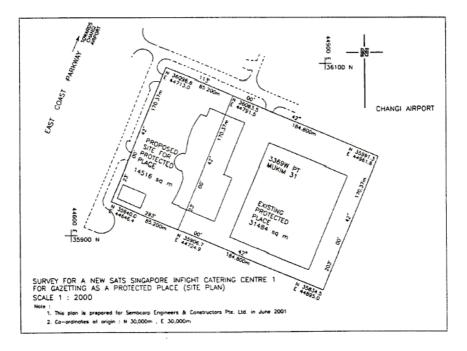
approximately 14,516 square metres and bounded approximately as follows:

Commencing at the northernmost corner of the perimeter fence of the aforesaid "CIVIL AVIATION AUTHORITY OF SINGAPORE" which point is 36,096.8 metres North and 44,713.0 metres East of the Survey Department origin of co-ordinates (30,000 metres North, 30,000 metres East), the boundaries run along successive lines of fence of bearings and distances as under:

Bearing	1	istance in metres	
113° 00 42"	85.20	(along chain link fence)	
203° 00 42"	170.37	(along existing protected line)	
293° 00 42"	85.20	(along chain link fence)	
23° 00 42"	170.37	(along chain link fence and gates)	

to the point of commencement.

The boundaries of "SATS INFLIGHT CATERING CENTRE 1" are more particularly delineated in the Plan set out below.



(14) [Deleted by S 416/2006 wef 12/07/2006]

First column

Second column

The Authority

Protected Place

(15) S 666/2001 [26.12.2001] Commander of Police Coast Guard

POLICE COAST GUARD BRANI BASE

All that area comprised in part of State Land Lots 390PT, Police Coast Guard Brani Base, No. 10 Brani Terminal Ave, Singapore 098658, occupied by "POLICE COAST GUARD" containing an area of about 1,602.99 square metres and bounded approximately as follows:

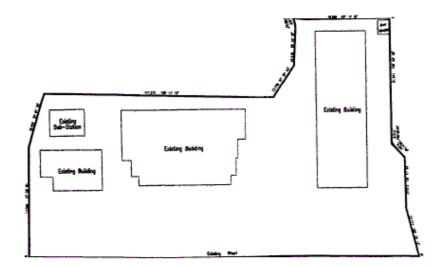
Commencing at the north-easternmost corner of the perimeter fence of the aforesaid "POLICE COAST GUARD BRANI BASE" which point is 54.288 metres North and 26.452 metres East of the Survey Department origin of co-ordinates, (30,000 metres

North, 30,000 metres East), the boundaries run along successive lines of fence of bearings and distances as under:

Bearing	Distance in metres			
17° 50 01"	54.288	(along fence)	chain	link
34° 01 20"	26.452	(along fence)	chain	link
108° 11 19"	111.312	(along fence)	chain	link
51° 37 43"	17.770	(along fence)	chain	link
19° 41 31"	19.419	(along fence)	chain	link
5° 05 53"	3.377	(along fence)	chain	link
107° 14 30"	46.950	(along fence)	chain	link
196° 53 56"	51.341	(along fence)	chain	link
195° 59 24"	8.913	(along fence)	chain	link
158° 21 50"	9.294	(along fence)	chain	link
196° 11 04"	24.913	(along fence)	chain	link
182° 19 14"	24.171	(along fence)	chain	link

to the point of commencement.

The boundaries of "POLICE COAST GUARD BRANI BASE" are more particularly delineated in the Plan set out below.



LEGISLATIVE HISTORY

PROTECTED PLACES (CONSOLIDATION) ORDER (CHAPTER 256, O 14)

This Legislative History is provided for the convenience of users of the Protected Places (Consolidation) Order. It is not part of this Order.

1. G. N. No. S 9/2000 — Protected Places Order 2000

Date of commencement : 7 January 2000

2. G. N. No. S 149/2000 — Protected Places (No. 2) Order 2000

Date of commencement : 30 March 2000

3. G. N. No. S 13/2001 — Protected Places Order 2001

Date of commencement : 5 January 2001

4. G. N. No. S 62/2001 — Protected Places (No. 2) Order 2001

Date of commencement : 13 February 2001

5. G. N. No. S 82/2001 — Protected Places (No. 3) Order 2001

Date of commencement : 14 February 2001

6. G. N. No. S 131/2001 — Protected Places (No. 4) Order 2001

Date of commencement : 16 March 2001

7. G. N. No. S 154/2001 — Protected Places (No. 5) Order 2001

Date of commencement : 29 March 2001

8. G. N. No. S 241/2001 — Protected Places (No. 7) Order 2001

Date of commencement : 27 April 2001

9. G. N. No. S 253/2001 — Protected Places (No. 9) Order 2001

Date of commencement : 4 May 2001

10. G. N. No. S 471/2001 — Protected Areas (No. 10) Order 2001

Date of commencement : 28 September 2001

11. G. N. No. S 526/2001 — Protected Places (No. 11) Order 2001

Date of commencement : 18 October 2001

12. G. N. No. S 548/2001 — Protected Places (No. 12) Order 2001

Date of commencement : 1 November 2001

13. G. N. No. S 666/2001 — Protected Places (No. 13) Order 2001

Date of commencement : 26 December 2001

14. 2002 Revised Edition — Protected Places (Consolidation) Order

Date of operation : 31 January 2002

15. G. N. No. S 534/2002 — Protected Places (Consolidation) (Amendment)
Order 2002

Date of commencement : 1 October 2002

16. G. N. No. S 400/2003 — Protected Places (Consolidation) (Amendment)
Order 2003

Date of commencement : 22 August 2003

17. G. N. No. S 457/2005 — Protected Places (Consolidation) (Amendment) Order 2005

Date of commencement : 13 July 2005

18. G. N. No. S 416/2006 — Protected Places (No. 13) Order 2006

Date of commencement : 12 July 2006

19. G. N. No. S 702/2008 — Protected Places (Consolidation) (Amendment)
Order 2008

Date of commencement : 31 December 2008

20. G. N. No. S 540/2010 — Protected Places (Consolidation) (Amendment)
Order 2010

Date of commencement : 22 September 2010

21. G.N. No. S 214/2015 — Protected Places (Consolidation) (Amendment) Order 2015

Date of commencement : 15 April 2015

22. G.N. No. S 127/2016 — Protected Places (No. 2) Order 2016

Date of commencement : 24 March 2016