PROTECTED AREAS AND PROTECTED PLACES ACT (CHAPTER 256, SECTION 5(1))

PROTECTED PLACES (CONSOLIDATION) ORDER

ARRANGEMENT OF PARAGRAPHS

Paragraph

- 1. Citation
- 2. Protected places, permits and authorised officers The Schedule

Citation

1. This Order may be cited as the Protected Places (Consolidation) Order.

Protected places, permits and authorised officers

2. The premises described in the second column of the Schedule are declared to be protected places for the purposes of the Protected Areas and Protected Places Act, and no person shall be in those premises unless he is in possession of a pass-card or permit issued by the authority specified in the first column of the Schedule or has received the permission of an authorised officer on duty at the premises to enter the premises.

THE SCHEDULE

First column
The Authority

Second column
Protected Place

(1) S 319/91 [26.7.91]

The Director,

Electricity

Department, Public

Utilities Board.

- (1) Deleted by S 124/2008, wef 14/03/2008.
- (2) PUBLIC UTILITIES BOARD 230 KV SUBSTATION AT UPPER JURONG ROAD.

First column
The Authority

Second column
Protected Place

All that area comprised wholly on part of Lot 2271 MK No. 16 occupied by "PUB 230 kv Substation" containing an area of about 15,624.4 square metres and bounded approximately as follows:

Commencing at a point on the south-eastern corner of the perimeter fence of the aforesaid "PUB 230 kv Substation" which point is 34,475.152 metres North and 11,468.205 metres East of the Survey Department origin of co-ordinates, the boundaries run along successive lines of fences of bearings and distances as under:

Bearing	Distance in metres	
270° 07′	88.6 (along fence)	
347° 42′	4.7 (along fence)	
331° 34′	8.9	
0° 00′	154.6	
90° 25′	1.7	
157° 08′	5.0	
168° 47′	2.6	
178° 00′	5.2	
88° 48′	1.0 (at pillar of gate)	
89° 33′	7.2 (along pillars of gate)	
89° 54′	1.2 (along pillars of side gate)	
90° 18′	1.0 (along fence)	
2° 25′	7.8	
16° 35′	2.7	
25° 32′	2.8	
87° 50′	56.4	
150° 13′	3.8	

THE SCHEDULE — continued

First column The Authority		Second column Protected Place	
	90° 58′	1.3 (at pillar of side gate)	
	90° 45′	1.1	
	91° 03′	7.2 (along pillars of main gate)	
	91° 06′	1.0 (along fence)	
	19° 00′	4.2	
	87° 46′	6.6	
	180° 02′	170.8	

to the point of Commencement.

- (3) Deleted by S 124/2008, wef 14/03/2008.
- (4) PUBLIC UTILITIES BOARD 230 KV SUBSTATION AT WEST ADMIRALTY ROAD.

All that area comprised partly in Lot 1680 and partly in Lot 1681Pt MK No. 13 occupied by "PUB 230/66 KV Substation" containing an area of 6,968.2 square metres and bounded approximately as follows:

Commencing at a point on the south-western corner of the perimeter fence of the aforesaid "PUB Substation" which point is 49,254.244 metres North and 25,466.347 metres East of the Survey Department of origin of co-ordinates, the boundaries run along successive lines of fences of bearings and distances as under:

Bearing	Distance in metres	
333° 54′	10.1 (along fence frontin Sembawang)	
52° 32′	0.4	
334° 00′	32.1	
333° 31′	12.6	

First column	Se	cond column
The Authority	Protected Place	
	330° 01′	16.1
	48° 34′	0.5
	329° 41′	18.5
	329° 33′	3.3
	37° 14′	17.7
	64° 13′	26.8 (along fence fronting Admiralty Road West)
	154° 22′	7.4
	62° 56′	0.9
	63° 57′	10.2 (along a gate)
	66° 57′	0.6 (along a fence)
	335° 08′	7.4
	64° 04′	18.1
	154° 22′	41.8
	154° 27′	25.0
	154° 17′	22.5
	63° 35′	0.5
	155° 14′	12.0
	244° 27′	44.4
	244° 38′	25.6

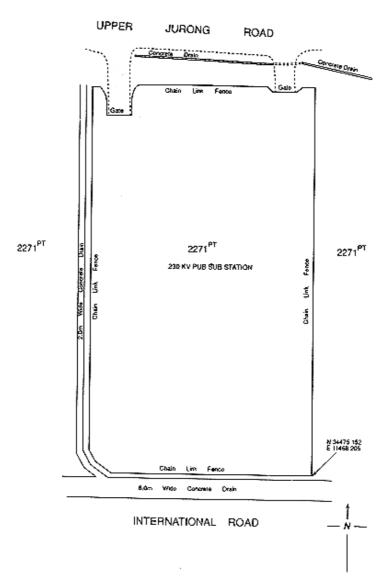
to the point of commencement.

The boundaries of the Public Utilities Board 230 KV Substations at Pasir Panjang Road, Upper Jurong Road, Ubi Avenue 3 and West Admiralty Road are delineated in the Plans set out hereunder.

- (1) Form 1 Deleted by S 124/2008, wef 14/03/2008.
- (2) Public Utilities Board 230 KV Substation at Upper Jurong Road

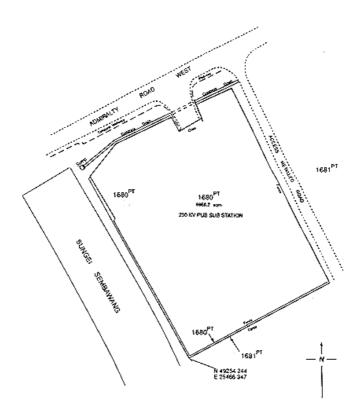
First column
The Authority

Second column
Protected Place



- (3) Form 3 Deleted by S 124/2008, wef 14/03/2008.
- (4) Public Utilities Board 230 KV Substation at West Admiralty Road

First column The Authority Second column Protected Place



First column The Authority Second column Protected Place

(2) S 330/91 General & Engineering Limited.

[2.8.91] SINGAPORE SHIPBUILDING & Manager, ENGINEERING LIMITED PREMISES, NO. Singapore Shipbuilding 16 BENOI ROAD SINGAPORE 2262.

> All that area comprised wholly in Lot 203 MK No. 7 (TUAS) occupied by the "SINGAPORE **SHIPBUILDING** & **ENGINEERING** LIMITED" containing an area of about 20,224.2 square bounded metres and approximately as follows:

First column
The Authority

Second column
Protected Place

Commencing at the southern-most corner of the perimeter fence of the aforesaid "SINGAPORE SHIPBUILDING & ENGINEERING LIMITED" which point is 31,480.060 metres North and 10,772.082 metres East of the Survey Department origin of co-ordinates, the boundaries run along successive lines of fences of bearings and distances as under:

Bearing	Distance in metres
315° 17′	76.6 (along bottom of slope)
315° 15′	87.4 (along bottom of slope)
82° 52′	36.2
49° 12′	0.1
82° 54′	60.8
82° 46′	51.9
82° 44′	53.5
172° 35′	5.3
262° 56′	4.8 (along concrete
202 30	access)
187° 24′	\ <i>\</i>
	access)
187° 24′	access) 0.2
187° 24′ 173° 03′	access) 0.2 2.6 (at bin centre)
187° 24′ 173° 03′ 157° 52′	access) 0.2 2.6 (at bin centre) 0.3
187° 24′ 173° 03′ 157° 52′ 83° 31′	access) 0.2 2.6 (at bin centre) 0.3 4.4
187° 24′ 173° 03′ 157° 52′ 83° 31′ 172° 22′	access) 0.2 2.6 (at bin centre) 0.3 4.4 4.9 (along a wall)
187° 24′ 173° 03′ 157° 52′ 83° 31′ 172° 22′ 173° 00′	access) 0.2 2.6 (at bin centre) 0.3 4.4 4.9 (along a wall) 8.0 (across an access road)

First column	Second column			
The Authority		Protected Place		
	265° 47′	0.3		
172° 33′ 6.1 (pa		6.1 (partly along a wall)		
	172° 33′	7.7 (across an access)		
	172° 46′	6.2 (partly along a wall)		
	88° 38′	0.3		
	172° 52′	13.8 (along bottom of slope)		
	177° 12′	3.6 (along bottom of slope)		
	219° 29′	16.2 (along bottom of slope)		
	258° 39′	3.6		
	262° 52′	45.4		
	262° 41′	41.5		

to the point of commencement.

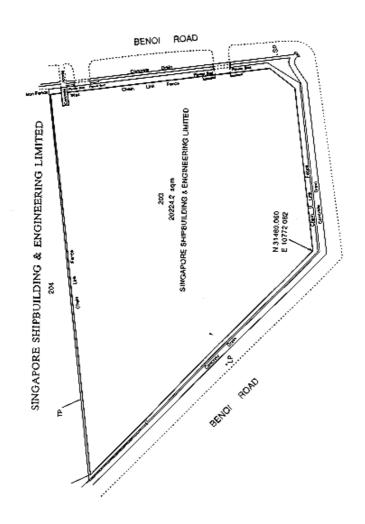
The boundaries of "SINGAPORE SHIP-BUILDING & ENGINEERING LIMITED" are delineated in the Plan set out hereunder.

First column

Second column

The Authority

Protected Place



First column

Second column

The Authority

Protected Place

The Director,

(3) S 345/91 (1) [8.8.91] (1) PUBLIC UTILITIES BOARD 230/66/22KV SUBSTATION AT KALLANG BASIN.

Electricity

Department.

First column
The Authority

Second column
Protected Place

All that area comprised wholly in Lots 6541,5241 and 6535 MK No. 24 occupied by "PUB 230/66/22KV substation" containing an area of 17,417.2 square metres and bounded approximately as follows:

Commencing at the southern-west point of the perimeter fence of the aforesaid "PUB substation" which point is 33,514.518 metres North and 32,160.033 metres East of the Survey Department of origin of co-ordinates, the boundaries run along successive lines of fences of bearings and distances as under:

Bearing	Distance in metres	
275° 14′	37.6 (along fence beside a concrete drain)	
327° 10′	8.5	
310° 30′	4.9	
327° 14′	26.1	
328° 50′	38.0	
14° 51′	7.3 (along fence)	
57° 49′	28.9 (along fence fronting Kallang Bahru)	
54° 32′	0.2	
58° 11′	20.3	
58° 19′	1.2 (along a side gate)	
58° 12′	9.5 (to another side gate)	
59° 55′	1.2 (along a side gate)	
57° 38′	18.2 (along fence)	
59° 32′	2.8	
82° 25′	2.8	
32° 16′	0.1	

First column		Second column
The Authority		Protected Place
	58° 08′	3.4 (along a gate)
	97° 30′	0.1
	57° 16′	14.2 (along a fence)
	7° 06′	0.1
	55° 01′	2.1
	58° 05′	5.3 (along a gate)
	58° 24′	46.8
	110° 12′	11.4
	148° 15′	30.7 (along fence fronting Geylang Bahru)
	148° 30′	36.0
	149° 46′	5.6
	151° 23′	6.1
	152° 54′	18.0 (across a concrete drain)
	238° 02′	58.7
	238° 15′	19.4
	237° 04′	2.5
	238° 26′	44.0
	239° 28′	7.8
	238° 51′	0.2
	255° 59′	2.9 (across a concrete drain)

to the point of commencement.

The boundaries of the "PUB 230/66/22KV substation" are more particularly delineated in the Plan set out hereunder.

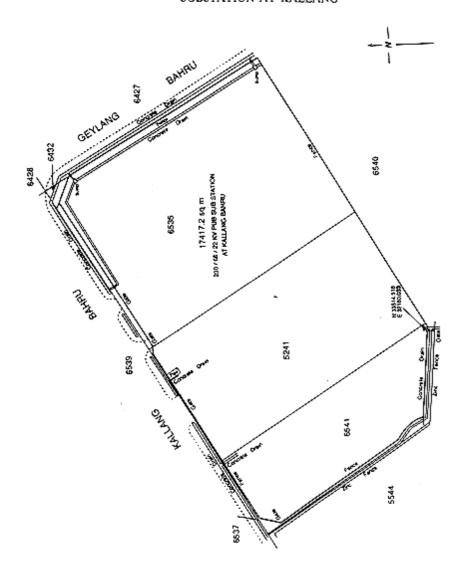
Order

THE SCHEDULE — continued

First column
The Authority

Second column
Protected Place

PUBLIC UTILITIES BOARD SUBSTATION AT KALLANG



The Director, Electricity Department.

(2) PUBLIC UTILITIES BOARD 230/66/22KV SUBSTATION AT AYER RAJAH CRESCENT.

First column
The Authority

Second column
Protected Place

All that area comprised wholly in Lot 1711 MK No. 3 occupied by "PUB 230/66/22KV substation" containing an area of 13,518.6 square metres and bounded approximately as follows:

Commencing at the south-easterly corner of the perimeter fence of the aforesaid "PUB substation" which point is 30,997.930 metres North and 23,042.284 metres East of the Survey Department of origin of co-ordinates, the boundaries run along successive lines of fences of bearings and distances as under:

Bearing	Distance in metres	
292° 17′	2.7 (along fence)	
293° 40′	0.8 (concrete gate pillar)	
20° 31′	0.6	
292° 47′	5.9 (along gate)	
204° 24′	0.6 (concrete gate pillar)	
293° 32′	0.8	
305° 21′	5.8 (along fence)	
303° 26′	32.5	
292° 53′	64.8	
342° 04′	2.9	
339° 53′	9.8	
22° 25′	15.5	
22° 55′	1.3 (along small gate)	
22° 36′	9.2 (along big gate)	
22° 25′	1.2 (along small gate)	
23° 28′	0.2 (across concrete gate pillar)	
292° 52′	0.1 (along brick wall)	

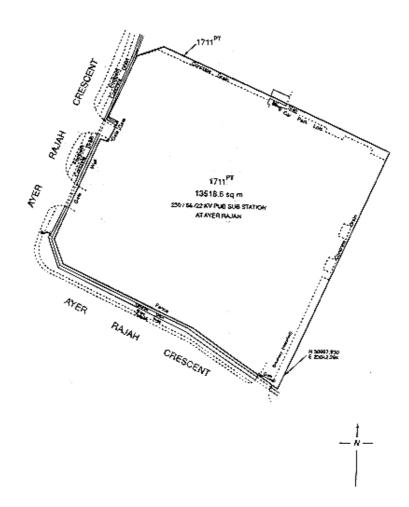
First column		Second column
Γhe Authority		Protected Place
	22° 52′	23.0 (along outer face of brick wall fronting Ayer Rajah Crescent)
	112° 38′	4.3
	21° 23′	0.9
	22° 28′	7.3 (along big gate)
	22° 12′	0.8 (across concrete gate pillar)
	22° 32′	1.0 (along small gate)
	292° 41′	4.4 (along outer face of brick wall)
	23° 01′	0.4
	74° 10′	0.1 (along fence)
	22° 55′	31.5
	68° 33′	13.0

to the point of commencement.

The boundaries of the "PUB 230/66/22KV substation" are more particularly delineated in the Plan set out hereunder.

First column The Authority Second column Protected Place

PUBLIC UTILITIES BOARD SUBSTATION AT AYER RAJAH CRESCENT



Department.

The Director, Electricity (3) PUBLIC UTILITIES BOARD 230/66/22KV SUBSTATION AT TAMPINES ROAD.

> All that area comprised wholly in Lot 999 MK No. 29 occupied by "PUB 230/66/22KV substation" containing an area of 14,828.7 square metres and bounded approximately as follows:

First column
The Authority

Second column
Protected Place

Commencing at the south-easterly corner of the perimeter fence of the aforesaid "PUB substation" which point is 39,107.490 metres North and 39,971.614 metres East of the Survey Department of origin of co-ordinates, the boundaries run along successive lines of fences of bearings and distances as under:

Bearing	Distance in metres
278° 01′	32.3 (along fence)
278° 11′	26.9
278° 06′	33.0
278° 11′	26.8
278° 10′	36.1
8° 06′	32.8
8° 07′	24.0
8° 12′	36.2
87° 48′	7.1 (along fence fronting Tampines Road)
185° 09′	1.0
186° 17′	3.8 (along a gate)
97° 33′	13.0 (along fence)
98° 20′	1.2
98° 34′	3.8
98° 03′	7.8 (along a gate)
95° 44′	1.1
7° 18′	9.7
87° 35′	11.6
89° 25′	30.5
101° 19′	

THE SCHEDULE — continued

First column The Authority		Second column Protected Place
	111° 57′	6.3
	125° 17′	9.3
	140° 18′	33.0
	157° 26′	6.1
	146° 00′	12.8
	188° 05′	32.1
	188° 09′	29.8

to the point of commencement.

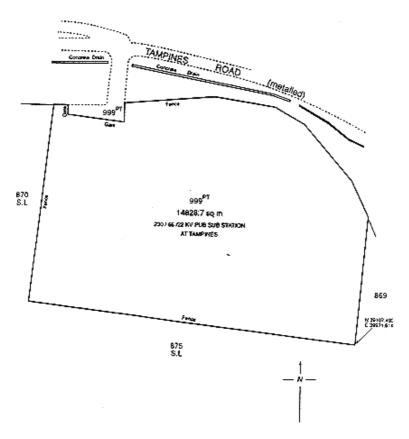
The boundaries of the "PUB 230/66/22KV substation" are more particularly delineated in the Plan set out hereunder:

Order

THE SCHEDULE — continued

First column The Authority Second column Protected Place

PUBLIC UTILITIES BOARD SUBSTATION AT TAMPINES ROAD



Department.

The Director, Electricity (4) PUBLIC UTILITIES BOARD 230/66/22KV SUBSTATION AT CHOA CHU KANG ROAD.

> All that area comprised wholly in Lot 1529 MK No. 10 occupied by "PUB 230/66/22KV substation" containing an area of 8,313.9 square metres and bounded approximately as follows:

> Commencing at the south-westerly corner of the perimeter fence of the aforesaid "PUB substation"

First column
The Authority

Second column Protected Place

which point is 39,750.911 metres North and 19,303.460 metres East of the Survey Department of origin of co-ordinates, the boundaries run along successive lines of fences of bearings and distances as under:

Bearing	Distance in metres
1° 42′	33.9 (along fence)
1° 44′	34.7
1° 57′	33.2
80° 01′	10.3 (along fence fronting Choa Chu Kang Road)
73° 22′	13.0
68° 05′	15.8
183° 44′	5.3
91° 01′	0.6
91° 30′	11.5 (along a gate)
92° 12′	2.0 (along a fence)
1° 43′	8.8
66° 42′	15.9
67° 12′	11.3
181° 25′	23.0
181° 57′	32.8
181° 58′	27.7
182° 33′	42.1
271° 12′	33.8
271° 28′	23.0
252° 43′	9.7
271° 25′	9.0

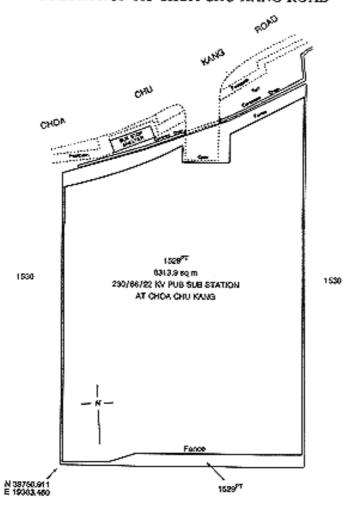
First column
The Authority

Second column
Protected Place

to the point of commencement.

The boundaries of the "PUB 230/66/22KV substation" are more particularly delineated in the Plan set out hereunder:

PUBLIC UTILITIES BOARD SUBSTATION AT CHOA CHU KANG ROAD



First column
The Authority
Protected Place

(4) S 368/91 [23.8.91] MRT OPERATIONS CONTROL CENTRE. Managing Director, Singapore MRT Ltd.

All the building (excluding its walkway at the ground level) and area known as "MRT OPERATIONS CONTROL CENTRE" comprised in part of Lots 371 and 401 T.S. No. 11 containing an area of about 5,380 square metres and bounded approximately as follows:

Commencing at the northern-most corner of the aforesaid "MRT OPERATIONS CONTROL CENTRE" which point is 30,824.0 metres North and 30,014.7 metres East of the Survey Department origin of co-ordinates, the boundaries run along successive lines of bearings and distances as under:

Bearing	Distance in metres
121° 50′	27.6 (along the outer face of corrugated wall)
121° 59′	35.7
122° 45′	3.5
212° 02′	10.5 (along the outer face of pillars)
122° 02′	0.1
211° 48′	16.8 (along the outer face of pillars)
125° 21′	0.1 (along the outer face of pillars)
212° 06′	7.7 (along fence and gate)

thence along successive lines of wall of bearings and distances approximately as under:

Bearing	Distance in metres
302° 15′	0.4

Order

THE SCHEDULE — continued

First column		Second column
The Authority		Protected Place
	212° 00′	24.3
	299° 29′	26.5

thence along the common wall between MRT OPERATIONS CONTROL CENTRE AND MRT HEADQUARTERS on a bearing of approximately 209° 37′ for a distance of about 12.9 metres, thence following the exterior limits of the upper floor, the boundaries run along successive lines of bearings and distances approximately as under:

Bearing	Distance in metres
299° 28′	53.2
351° 54′	10.0
44° 21′	53.6
118° 10′	3.3

to a point where it meets another corner of the building and following the exterior wall of the building and the details at the ground level, the boundaries run along successive lines of bearings and distances approximately as under:

Bearing	Distance in metres
199° 59′	0.9
209° 59′	0.2 (along outer face of building)
119° 38′	3.2
31° 06′	2.1 (along gap, outer face of pillars and gate)
31° 31′	8.3 (along outer face of pillars and gate)
31° 55′	5.0 (along gate and outer face of corrugated wall)

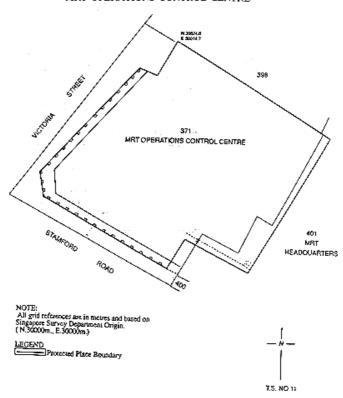
to the point of commencement.

First column
The Authority

Second column
Protected Place

The boundaries of "MRT OPERATIONS CONTROL CENTRE" are more particularly delineated in the Plan set out hereunder:

MRT OPERATIONS CONTROL CENTRE



First column

Second column

The Authority

Protected Place

(5) S 398/91 [13.9.91] (1) [Deleted by S 230/2016 wef 24/05/2016] Managing Director, Singapore MRT Ltd.

Managing Director, (2) MRT CHANGI DEPOT Singapore MRT Ltd.

Order

THE SCHEDULE — continued

First column
The Authority

Second column
Protected Place

All that area comprised in part of State Land Lots 433, 434, 454, 436, 455, 437, 456, 438, 439, 440, 442, 443, 1727, 1726, 447, 448, 1482, 1483, 1484, 1485, 1486, 1487, 1489, 1490, 1491, 1492, 1493, 1494, 1495, 1496, 1497, 1498, 1499, 1257, 1538, 3666, part of State Reserve and whole of State Land Lots 441, 445, 1844 Mukim No. 27 (BEDOK), occupied by MRT CHANGI DEPOT containing an area of about 162,812 square metres and bounded approximately as follows:

Commencing at the southern-most corner of the aforesaid "MRT CHANGI DEPOT" which point is 34,298.3 metres North and 42,490.7 metres East of the Survey Department origin of co-ordinates, the boundaries run along successive lines of bearings and distances as under:

Bearing	Distance in metres
305° 39′	278.9
307° 23′	231.2
281° 12′	67.8
264° 33′	230.4
308° 52′	89.0
257° 24′	52.7
329° 03′	4.7
20° 06′	2.0
37° 56′	1.8
69° 49′	3.1
80° 04′	3.2
350° 57′	7.1 (along a gate)
260° 42′	9.7
327° 45′	36.8

	Second column
	Protected Place
58° 32′	11.5
328° 34′	9.5 (along a gate)
238° 09′	5.0 (along outer wall of bin centre)
328° 09′	0.2 (along outer wall of bin centre)
237° 18′	6.5
328° 08′	112.7
58° 08′	1.4
328° 20′	4.3
238° 15′	1.4
328° 15′	136.4
68° 59′	17.1
83° 51′	11.6
111° 19′	12.0
122° 39′	29.8
112° 55′	110.5
146° 54′	41.3
130° 55′	21.5
106° 18′	20.2 (along outer wall of concrete deck)
14° 02′	1.2 (along outer wall of concrete deck)
104° 02′	0.4 (along outer wall of concrete deck)
194° 02′	0.3 (along outer wall of concrete deck)
106° 44′	14.8
106° 32′	135.7
	328° 34′ 238° 09′ 328° 09′ 328° 09′ 237° 18′ 328° 08′ 58° 08′ 328° 20′ 238° 15′ 68° 59′ 83° 51′ 111° 19′ 122° 39′ 112° 55′ 146° 54′ 130° 55′ 106° 18′ 104° 02′ 194° 02′ 194° 02′

Order

THE SCHEDULE — continued

First column		Second column
The Authority		Protected Place
	106° 34′	193.0
	193° 35′	5.6
	106° 35′	35.8
	126° 54′	3.0
	106° 47′	100.8
	104° 14′	36.3
	106° 26′	89.3
	106° 28′	116.7
	106° 35′	105.0
	127° 29′	26.6
	137° 41′	1.6
	146° 35′	6.5 (along a gate)
	137° 20′	3.0
	146° 31′	5.9
	152° 25′	33.1
	181° 50′	23.6
	192° 55′	47.0
	199° 44′	105.1
	210° 41′	30.3
	258° 43′	13.1

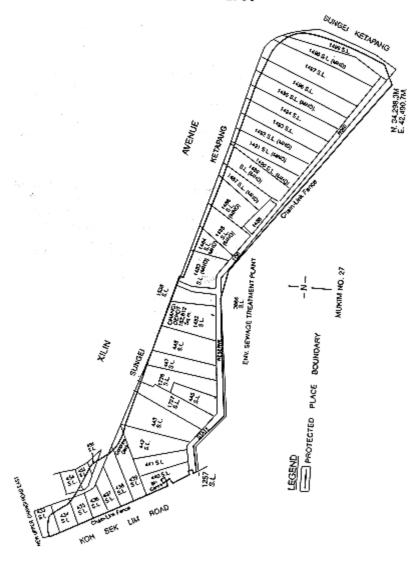
to the point of commencement.

The boundary of "MRT CHANGI DEPOT" is more particularly delineated in the Plan set out hereunder.

First column
The Authority

Second column
Protected Place

MRT CHANGI DEPOT



Managing Director, (3) MRT ULU PANDAN DEPOT Singapore MRT Ltd.

All that area comprised in part of State Land Lots 4051, 2001, 2006, 4049, 206, 4053, 4055, 212, 263,

First column
The Authority

Second column
Protected Place

262, 259, 261, 260, 253, 2001, 2002, 246, 245, 244, 1982, 240, 239, 430, 297, 298, 299, part of State Reserve and whole of State Land Lots 247, 248, 249, 243, 242, 241, Mukim No. 5 (PANDAN) occupied by MRT ULU PANDAN DEPOT containing an area of about 165,192 square metres and bounded approximately as follows:

Commencing at the western-most corner of the aforesaid "MRT ULU PANDAN" which point is 34,397.0 metres North and 19,645.8 metres East of the Survey Department origin of co-ordinates, the boundaries run along successive lines of bearings and distances as under:

Bearing	Distance in metres
88° 36′	32.8
91° 06′	42.2
89° 56′	38.7
65° 07′	37.6
40° 28′	35.6
34° 34′	36.6
5° 43′	18.3
9° 56′	62.3
354° 25′	9.4
356° 14′	78.7
36° 09′	18.9
1° 34′	76.6
337° 46′	28.6
342° 43′	3.3
336° 46′	35.6
68° 48′	12.5

	THE SCHEDULE	commuca
First column		Second column
The Authority		Protected Place
	69° 19′	13.5
	349° 18′	22.5
	327° 22′	52.2
	329° 47′	55.4
	342° 45′	19.5
	342° 48′	12.3
	342° 29′	12.3
	344° 56′	4.9
	344° 50′	8.8
	261° 01′	0.2 (along a wall)
	351° 01′	12.2 (along a gate and wall)
	81° 01′	0.2 (along a wall)
	351° 00′	14.0
	350° 52′	14.0
	351° 11′	16.8
	353° 20′	5.7
	359° 38′	5.9
	3° 32′	8.8
	3° 09′	27.2
	3° 33′	13.8
	359° 08′	8.7
	2° 33′	23.8
	6° 41′	10.1
	19° 25′	41.8
	33° 32′	7.5
	45° 56′	8.5
	54° 11′	14.9

	THE SCHEDULE —	- commueu
First column		Second column
The Authority		Protected Place
	61° 26′	2.7 (along a wall)
	68° 18′	7.4
	80° 06′	9.8
	89° 29′	9.8
	99° 44′	10.1
	104° 01′	35.5
	97° 33′	45.2
	103° 08′	16.1
	183° 21′	11.5
	179° 32′	63.4
	179° 55′	29.9
	179° 57′	30.1
	180° 02′	33.0
	179° 57′	36.5
	180° 00′	69.7
	180° 02′	59.5
	179° 55′	23.3
	262° 54′	25.9
	180° 00′	22.9
	99° 32′	25.9
	180° 03′	59.0
	180° 00′	54.5
	180° 03′	30.0
	180° 03′	73.8
	179° 53′	57.2
	180° 04′	55.3
	180° 01′	74.1

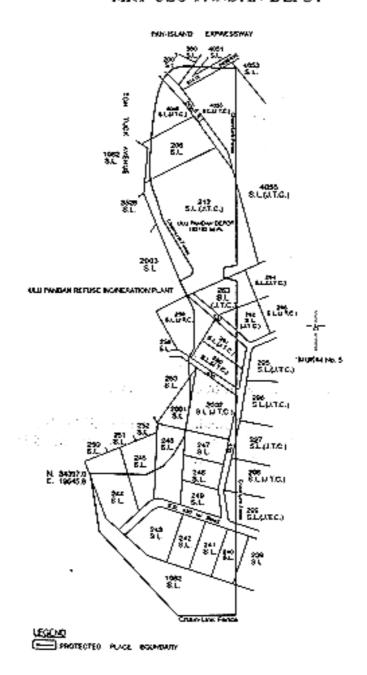
THE SCHEDULE — continued

First column		Second column
The Authority		Protected Place
	179° 54′	55.8
	180° 07′	47.5
	179° 58′	56.0
	179° 58′	24.3
	179° 57′	40.5
	180° 02′	47.2
	269° 59′	50.8
	269° 53′	68.6
	316° 46′	39.0
	316° 47′	68.9
	316° 51′	70.9
	316° 45′	50.0
	350° 19′	42.5
	350° 18′	76.4

to the point of commencement.

The boundary of "MRT ULU PANDAN DEPOT" is more particularly delineated in the Plan set out hereunder.

MRT ULU PANDAN DEPOT



First column
The Authority

Second column
Protected Place

(6) S 399/91 [13.9.91] (1) KHALSA CRESCENT PRISON Director of Prisons.

All that area comprised in part of State Land Lots 932 and 2006 Mukim No. 13 (Sembawang) occupied by KHALSA CRESCENT PRISON containing an area of about 27,499 square metres and bounded approximately as follows:

Commencing at the northern-most corner of the perimeter fence of the aforesaid KHALSA CRESCENT PRISON which point is 48,265.1 metres North and 22,421.1 metres East of the Survey Department origin of co-ordinates (30,000 metres North, 30,000 metres East), the boundary runs along successive lines of fences of bearings and distances as under:

Bearing	Distance in metres
163° 11′	140.3
257° 23′	8.5
259° 39′	56.9 (partly along a gate)
306° 04′	18.0
206° 50′	8.8
200° 08′	5.6
285° 29′	6.1 (along a gate)
196° 26′	14.0 (partly along a gate)
286° 32′	127.1
238° 23′	4.0
267° 22′	5.4
11° 19′	4.8 (along a gate)
286° 26′	42.5
21° 50′	66.1
73° 36′	114.6

First column
The Authority

Second column
Protected Place

79° 43′

91.3

to the point of commencement.

The boundaries of KHALSA CRESCENT PRISON are more particularly delineated and edged pink on Survey Plan No. S.P. 20013 filed in the office of the Chief Surveyor, Singapore.

Director of Prisons.

(2) FALKLAND CENTRE AND ANCILLARIES (PASSAGEWAY AND PARADE SQUARE)

All those areas comprised in parts of State Land Lot 1300 Mukim No 13 (Sembawang) occupied by "FALKLAND CENTRE" and its ancillary facilities namely "PASSAGEWAY" and "PARADE SQUARE" containing areas of about 5,826 square metres, 228 square metres and 3,926 square metres, respectively, and bounded approximately as follows:

(a) FALKLAND CENTRE

Commencing at a northern-most corner of the perimeter fence of the aforesaid "FALKLAND CENTRE" which point is 49,258.3 metres North and 27,240.2 metres East of the Survey Department origin of co-ordinates (30,000 metres North, 30,000 metres East), the boundaries run along successive lines of fences of bearings and distances as under:

Bearing	Distance in metres
119° 06′	41.4
209° 34′	5.9
119° 19′	36.1
37° 52′	3.4
119° 58′	23.5
206° 46′	2.9

First column
The Authority

Order

THE SCHEDULE — continued

	Second column Protected Place
117° 44′	11.9
202° 20′	21.7
204° 10′	1.2 (along a gate)
202° 35′	4.0 (along a gate)
297° 51′	5.7
210° 55′	42.9
301° 33′	56.6
297° 28′	0.9 (along a gate)
302° 57′	1.9
18° 40′	39.2
9° 59′	7.8
299° 28′	43.0
34° 22′	26.9

to the point of commencement.

(b) PASSAGEWAY ANCILLARY TO FALKLAND CENTRE

Commencing at a northern-most corner of the perimeter fence of the aforesaid "PASSAGEWAY ANCILLARY" to "FALKLAND CENTRE" which point is 49,166.6 metres North and 27,246.6 metres East of the Survey Department origin of coordinates (30,000 metres North, 30,000 metres East), the boundaries run along successive lines of fences of bearings and distances as under:

Bearing	Distance in metres
124° 42′	0.3
114° 49′	2.4 (along a gate)
109° 22′	0.8
199° 46′	33.8

THE SCHEDULE — continued

First column		Second column
The Authority		Protected Place
	190° 02′	17.6
	208° 16′	1.1 (along a gate)
	211° 23′	0.7
	294° 23′	0.8
	300° 09′	2.4 (along a gate)
	300° 06′	0.6
	298° 10′	2.8
	19° 47′	51.2
	35° 12′	1.1

to the point of commencement; and

(c) PARADE SQUARE ANCILLARY TO FALKLAND CENTRE

Commencing at a northern-most corner of perimeter fence of the aforesaid "PARADE SQUARE ANCILLARY TO FALKLAND CENTRE" which point is 49,116.3 metres North and 27,231.1 metres East of the Survey Department origin of co-ordinates (30,000 metres North, 30,000 metres East), the boundaries run along successive lines of fences of bearings and distances as under:

Bearing	Distance in metres
124° 06′	0.6
120° 09′	2.4 (along a gate)
114° 23′	0.8
119° 57′	83.4
211° 18′	45.4
300° 07′	86.2
30° 08′	45.1

to the point of commencement.

First column
The Authority

Second column
Protected Place

The boundaries of "FALKLAND CENTRE" together with those of the "PASSAGEWAY" and "PARADE SQUARE ANCILLARY" to the "FALKLAND CENTRE" are more particularly delineated and edged pink on Survey Plan No. 20015 filed in the office of the Chief Surveyor, Singapore.

Director of Prisons

(3) SELARANG PARK CENTRE

All that area comprised in part of State Land Lot 1610 MUKIM NO. 31 (CHANGI) occupied by "SELARANG PARK CENTRE" containing an area of about 1,549 square metres and bounded approximately as follows:

Commencing at the northern-most point of the aforesaid "SELARANG PARK CENTRE" which point is 39,445.7 metres North and 44,150.4 metres East of the Survey Department origin of co-ordinates (30,000 metres North, 30,000 metres East), the boundary runs along successive lines of fences of bearings and distances as under:

Bearing	Distance in metres
108° 39′	30.0 (partly along a gate)
103° 28′	10.1 (along building wall)
184° 17′	0.1 (along building wall)
105° 35′	1.8 (along a gate)
103° 15′	17.7
157° 17′	20.2 (partly along a gate)
158° 29′	3.4
165° 14′	2.4
182° 47′	3.3
277° 45′	33.3

First column The Authority		Second column Protected Place	
	283° 05′	2.0	
	283° 29′	10.1 (along building wall)	
	10° 32′	0.8 (along building wall)	
	319° 38′	36.9	
	13° 47′	7.9	

to the point of commencement.

The boundary of "SELARANG PARK CENTRE" are more particularly delineated and edged pink on Survey Plan No. S.P. 30016 filed in the office of the Chief Surveyor, Singapore.

(4) [Deleted by S 19/2013 wef 16/01/2013]

(5) TANAH MERAH CENTRE

All that area comprised in part of State Land Lot 341-2 MUKIM NO. 31 (CHANGI) occupied by "TANAH MERAH CENTRE" containing an area of about 10,819 square metres and bounded approximately as follows:

Commencing at the northern-most point of the aforesaid "TANAH MERAH CENTRE" which point is 39,098.0 metres North and 44,308.9 metres East of the Survey Department origin of co-ordinates (30,000 metres North, 30,000 metres East), the boundaries run along successive lines of fences of bearings and distances as under:

Bearing	Distance in metres
146° 53′	26.2
236° 02′	46.5
325° 49′	3.6
236° 50′	18.4
165° 03′	50.9

Director of Prisons.

Order

	THE SCHEDULE	commuca
First column		Second column
The Authority		Protected Place
	174° 22′	3.6
	161° 03′	8.7
	179° 11′	30.2
	94° 49′	32.3
	184° 31′	63.9
	226° 17′	58.7
	323° 45′	12.4
	325° 53′	5.9
	331° 22′	3.0
	340° 04′	3.0
	345° 04′	3.0
	350° 38′	3.1
	359° 59′	6.0
	6° 32′	3.0
	13° 51′	3.1
	15° 24′	40.0
	7° 07′	6.0
	359° 03′	11.2
	21° 25′	2.8
	1° 36′	7.4 (along a gate)
	339° 03′	4.5
	272° 44′	3.5
	2° 39′	5.6
	322° 10′	44.3
	320° 16′	14.0
	326° 57′	13.5
	236° 38′	3.0

THE SCHEDULE — continued

First column		Second column
The Authority		Protected Place
	314° 57′	3.7
	319° 59′	4.0 (along a gate)
	330° 17′	3.2
	322° 35′	6.2
	55° 57′	10.2
	48° 35′	4.2
	36° 20′	5.0
	43° 59′	2.0
	47° 23′	2.6
	55° 28′	2.5
	59° 59′	1.9
	58° 48′	16.7
	48° 28′	15.1
	47° 45′	7.2
	57° 50′	32.9
	61° 42′	11.9
	64° 52′	13.1

to the point of commencement.

The boundaries of "TANAH MERAH CENTRE" are more particularly delineated and edged pink on Survey Plan No. S.P.30013 filed in the office of the Chief Surveyor, Singapore.

Director of Prisons.

(6) PRISON HEADQUARTERS

All that areas comprised in part of State Land Lots 341-1, 341-2, 341-4, 365, 1312 and part of UPPER CHANGI ROAD NORTH Mukim No. 31 (CHANGI), occupied by "PRISON HEADQUARTERS" containing an area of about 42,236 square metres and bounded approximately as follows:

First column
The Authority

Second column
Protected Place

Commencing at the northern-most point of the aforesaid "PRISON HEADQUARTERS" which point is 39,224.7 metres North and 44,614.2 metres East of the Survey Department origin of co-ordinates (30,000 metres North, 30,000 metres East), the boundaries run along successive lines of fences of bearings and distances as under:

Bearing	Distance in metres
122° 52′	3.1
169° 51′	20.0
211° 38′	5.2 (along a gate)
124° 53′	5.2
160° 07′	32.4
88° 09′	11.7
170° 13′	21.2
193° 33′	52.5
114° 27′	4.7
202° 25′	2.8
187° 21′	54.3
238° 31′	25.2
203° 04′	42.3
202° 59′	100.9
293° 02′	86.7
315° 32′	28.2
226° 44′	11.4
315° 48′	44.9
47° 16′	37.7
318° 21′	17.9

THE SCHEDULE — continued

First column		Second column
The Authority	Protected Place	
	1° 01′	10.0 (across a gap)
	58° 08′	15.9
	38° 31′	23.4
	327° 17′	76.4
	68° 34′	5.8

to meet a point at the corner of a garden wall, thence along the outer face of the garden wall on successive lines of fences of bearings and distances as under:

Bearing	Distance in metres
340° 15′	0.2
70° 57′	3.7
159° 34′	0.6
68° 51′	0.4
158° 23′	0.3

to meet a gate, thence along the said gate on a line of bearing of 85° 34′ for a distance of 9.1 metres to meet a point at the corner of a pillar on successive lines of fences of bearings and distances as under:

Bearing	Distance in metres
351° 04′	0.3
79° 27′	0.3

to meet a point along another garden wall, thence partly along the outer face of the said garden wall on a line of bearing of 9° 39′ for a distance of 0.8 metres to meet another point, thence across the garden wall on a line of bearing of 83° 55′ for a distance of 0.1 metre to meet a fence, thence along successive lines of fences of bearings and distances as under:

First column
The Authority

THE SCHEDULE — continued

Second column Protected Place
Distance in metres
26.7
24.1
19.7
7.3
31.4
21.0
3.0
13.7
21.2
47.8
4.9

to the point of commencement.

The boundaries of "PRISON HEADQUARTERS" are more particularly delineated and edged pink on Survey Plan No. S.P.30014 filed in the office of the Chief Surveyor, Singapore.

Director of Prisons.

(7) CLEMENTI CENTRE

All that area comprised in part of State Land Lot 79-4 MUKIM No. 3 (PASIR PANJANG) occupied by "CLEMENTI CENTRE" containing an area of about 5,195 square metres and bounded approximately as follows:

Commencing at the northern-most point of the aforesaid "CLEMENTI CENTRE" which point is 30,372.2 metres North and 21,556.0 metres East of the Survey Department origin of coordinates (30,000 metres North, 30,000 metres East), the boundaries run along successive lines of fences of bearings and distances as under:

First column The Authority	Second column Protected Place	
	Bearing	Distance in metres
	112° 46′	36.0
	195° 06′	42.5
	195° 58′	63.7
	288° 09′	17.3
	288° 40′	5.1 (along a gate)
	288° 26′	36.1
	23° 38′	39.5
	42° 10′	6.7
	28° 25′	64.3

to the point of commencement.

The boundaries of "CLEMENTI CENTRE" are more particularly delineated and edged pink on Survey Plan No. S.P. 40011 filed in the office of the Chief Surveyor, Singapore.

[S 19/2013 wef 16/01/2013]

First column

Second column

The Authority

Protected Place

(7) S 422/91 [27.9.91] Chief SINGAPORE ELECTRONIC & Executive Officer ENGINEERING (PRIVATE) LIMITED (VP/GM), Singapore PREMISES.
Electronic & Engineering (Private) Limited

All that area comprised in part of Lot 8882 No. 18 (ANG MO KIO), occupied by "SINGAPORE ELECTRONIC & ENGINEERING (PRIVATE) LIMITED PREMISES" containing an area of about 14,760 square metres and bounded approximately as follows:

First column

Second column

The Authority

Protected Place

Commencing at a point on the northern-most corner of the perimeter fence of the aforesaid "SINGAPORE ELECTRONIC & ENGINEERING (PRIVATE) LIMITED PREMISES" which point is 41,566.9 metres North and 29,828.7 metres East of the Survey Department origin of co-ordinates (N 30,000m, E. 30,000 m), the boundaries run along successive lines of fence of bearings and distances as under:

Bearing	Distance in metres
94° 47′	6.0
100° 08′	6.0
111° 08′	6.2
120° 01′	6.0
126° 29′	5.7
135° 50′	5.8
142° 49′	6.0
150° 14′	5.9
162° 53′	6.0
169° 54′	6.2
179° 00′	6.2
184° 50′	63.6
267° 19′	32.6
267° 33′	107.6 (along two successive gates)
353° 41′	2.0
356° 03′	6.6 (along a gate)
359° 28′	0.9

First column

Second column

The Authority

Protected Place

to meet a building wall, thence along successive lines following the building wall of bearings and distances as under:

Bearing	Distance in metres
269° 06′	0.1
359° 06′	0.1
272° 19′	0.1
352° 11′	0.3
82° 11′	0.1
357° 11′	2.5 (successively along a wall, a gate and a wall)
269° 59′	0.1
356° 14′	0.1

to meet a fence, thence along successive lines of fence of bearings and distances as under:

Bearing	Distance in metres
267° 47′	1.7
353° 59′	18.8
351° 32′	21.1

to meet a wall, thence along successive lines following the wall of bearings and distances as under:

Bearing	Distance in metres
258° 14′	0.2
348° 14′	6.5

to meet a gate, thence along a line following the gate on an approximate bearing of 347° 56′ and for a distance of approximately 10.7 metres to meet a wall, thence along successive lines

First column

Second column

The Authority

Protected Place

following the wall of bearings and distances as under:

Bearing	Distance in metres
347° 03′	12.8
31° 31′	10.3
83° 51′	2.5
173° 51′	0.1

to meet a fence, thence along successive lines of fence of bearings and distances as under:

Bearing	Distance in metres
83° 36′	33.3
166° 25′	0.6
78° 31′	15.3
351° 01′	0.7
72° 56′	36.5
80° 58′	13.0
82° 46′	15.4

to the point of commencement.

The boundaries of "SINGAPORE ELECTRONIC & ENGINEERING (PRIVATE) LIMITED PREMISES" are more particularly delineated and edged pink on survey Plan No. 20009 filed in the office of the Chief Surveyor, Singapore.

First column

Second column

(8) [Deleted by S 399/2017 wef 19/07/2017]

First column

Second column

The Authority

Protected Place

(9) S 525/91 [29.11.91]

Senior Terminals Security Manager, PSA Corporation Limited

1. TANJONG PAGAR TERMINAL AND KEPPEL TERMINAL.

All that area occupied by "TANJONG PAGAR TERMINAL AND KEPPEL TERMINAL" containing an area of approximately 1,809,270 square metres and bounded by Telok Blangah Road, Keppel Road, East Coast Parkway, East Lagoon and Keppel Harbour.

The boundary commences at the westernmost corner of the aforesaid "TANJONG PAGAR TERMINAL AND KEPPEL TERMINAL" which point bears the co-ordinates North 27,288.561 metres and East 26,954.409 metres of the Singapore Land Authority SVY 21 Datum and runs approximately as follows:

Northing	Easting
27,288.561	26,954.409
27,315.175	26,954.984
27,318.082	26,954.964
27,337.162	26,963.051
27,351.153	26,965.498
27,358.912	26,970.195
27,361.688	26,971.963
27,372.455	26,981.430
27,373.654	26,983.049
27,377.914	26,981.702
27,378.740	26,981.327
27,381.150	26,981.504
27,383.022	26,985.973
27,379.215	26,987.591

THE SCHEDOLE — commune			
First column		Second column	
The Authority	Protected P		
	27,379.415	26,988.301	
	27,385.683	26,994.936	
	27,393.209	27,004.604	
	27,398.341	27,012.101	
	27,400.033	27,015.329	
	27,413.454	27,014.838	
	27,428.445	27,041.817	
	27,431.563	27,080.573	
	27,464.607	27,140.062	
	27,468.036	27,138.109	
	27,468.228	27,138.316	
	27,469.051	27,137.767	
	27,560.185	27,301.680	
	27,600.507	27,283.438	
	27,629.183	27,316.940	
	27,613.965	27,329.420	
	27,639.169	27,359.872	
	27,654.806	27,346.576	
	27,661.056	27,353.573	
	27,662.665	27,353.236	
	27,665.939	27,350.309	
	27,667.169	27,351.686	
	27,675.586	27,339.379	
	27,678.822	27,334.349	
	27,685.652	27,323.978	
	27,693.994	27,314.921	
	27,697.606	27,311.572	

First column	Second column		
The Authority		Protected Place	
	27,706.728	27,313.336	
	27,720.638	27,319.210	
	27,725.603	27,322.394	
	27,732.500	27,328.193	
	27,740.425	27,336.280	
	27,754.637	27,351.036	
	27,774.702	27,371.864	
	27,788.815	27,386.922	
	27,798.287	27,394.565	
	27,809.373	27,399.588	
	27,821.365	27,401.671	
	27,833.495	27,400.681	
	27,838.901	27,404.912	
	27,866.770	27,437.288	
	27,876.639	27,445.861	
	27,884.427	27,451.484	
	27,911.673	27,469.999	
	27,929.623	27,486.251	
	27,970.834	27,522.963	
	27,993.227	27,544.716	
	28,016.965	27,570.518	
	28,034.198	27,589.873	
	28,084.594	27,644.829	
	28,097.615	27,660.711	
	28,105.347	27,670.773	
	28,120.318	27,696.919	
	28,137.003	27,715.711	

THE SCHEDULE — continued			
First column	Second column		
The Authority	Protected F	Protected Place	
	28,149.812	27,727.424	
	28,165.873	27,746.083	
	28,168.250	27,751.162	
	28,169.435	27,752.830	
	28,177.733	27,758.767	
	28,199.879	27,786.439	
	28,200.750	27,787.858	
	28,207.214	27,795.396	
	28,209.233	27,798.145	
	28,244.092	27,842.131	
	28,256.447	27,862.379	
	28,260.953	27,866.487	
	28,269.949	27,876.876	
	28,277.875	27,888.550	
	28,271.185	27,896.661	
	28,251.772	27,920.335	
	28,254.900	27,923.267	
	28,237.421	27,944.783	
	28,224.528	27,952.073	
	28,216.033	27,961.828	
	28,217.055	27,981.487	
	28,217.382	27,988.546	
	28,219.238	28,041.733	
	28,293.862	28,039.157	
	28,296.737	28,123.789	
	28,292.988	28,123.971	
	28,293.382	28,134.752	

THE SCHEDULE — continued			
First column	Second column		
The Authority	Protected	Protected Place	
	28,293.826	28,147.079	
	28,293.173	28,147.103	
	28,293.181	28,148.450	
	28,293.888	28,148.515	
	28,294.433	28,162.779	
	28,295.205	28,180.232	
	28,295.388	28,183.873	
	28,295.663	28,188.835	
	28,296.103	28,195.700	
	28,296.384	28,199.704	
	28,297.097	28,209.756	
	28,297.371	28,216.992	
	28,297.719	28,225.824	
	28,296.491	28,228.070	
	28,297.177	28,237.342	
	28,295.977	28,238.054	
	28,294.545	28,238.756	
	28,292.492	28,239.203	
	28,290.449	28,239.461	
	28,280.507	28,239.855	
	28,279.301	28,242.334	
	28,277.559	28,244.773	
	28,275.173	28,246.566	
	28,272.261	28,247.480	
	28,251.124	28,248.225	
	28,251.192	28,253.853	
	28,241.668	28,254.206	

First column	Second	column	
The Authority		Second column Protected Place	
1110 1 10001101101	28,206.440	28,255.380	
	28,213.594	28,446.423	
		•	
	28,214.010	28,447.397	
	28,214.038	28,448.623	
	28,213.688	28,449.334	
	28,213.870	28,454.811	
	28,214.442	28,454.787	
	28,214.493	28,456.136	
	28,213.919	28,456.155	
	28,220.074	28,625.930	
	28,220.274	28,625.923	
	28,220.316	28,627.268	
	28,220.099	28,627.276	
	28,220.351	28,633.383	
	28,222.773	28,695.635	
	28,236.930	28,695.411	
	28,260.479	28,694.641	
	28,266.305	28,688.483	
	28,290.861	28,687.516	
	28,292.144	28,716.138	
	28,281.504	28,716.614	
	28,281.578	28,719.446	
	28,276.450	28,719.571	
	28,276.695	28,728.098	
	28,278.482	28,760.958	
	28,279.741	28,770.186	
	28,283.471	28,781.374	

THE SCHEDOLE — Communed			
First column	Second column		
The Authority	Protected	Protected Place	
	28,291.727	28,796.185	
	28,293.378	28,798.955	
	28,294.678	28,801.702	
	28,304.683	28,830.095	
	28,143.519	28,902.777	
	28,143.519	28,907.018	
	28,143.793	28,911.505	
	28,144.630	28,915.387	
	28,146.665	28,918.799	
	28,149.861	28,922.202	
	28,153.709	28,924.848	
	28,158.030	28,926.615	
	28,188.743	28,912.941	
	28,203.801	28,947.700	
	28,176.248	28,960.033	
	28,179.347	28,966.446	
	28,182.609	28,973.196	
	28,189.526	28,988.965	
	28,190.334	28,990.765	
	28,187.192	28,992.133	
	28,162.044	29,003.283	
	28,158.511	29,007.277	
	28,156.829	29,009.839	
	28,155.694	29,012.622	
	28,155.289	29,015.499	
	28,155.275	29,021.272	
	28,157.888	29,028.168	

Order

		•
First column Second colum		column
The Authority	Protecte	ed Place
	28,160.179	29,030.537
	28,182.444	29,052.492
	28,206.369	29,075.512
	28,309.629	29,175.792
	28,310.138	29,176.432
	28,314.891	29,185.470
	28,319.268	29,193.790
	28,322.874	29,204.336
	28,323.369	29,221.990
	28,323.790	29,236.872
	28,324.192	29,251.881
	28,324.923	29,279.653
	28,325.327	29,296.683
	28,323.684	29,308.619
	28,321.863	29,321.685
	28,320.386	29,332.813
	28,318.867	29,344.285
	28,317.647	29,353.526
	28,316.331	29,362.723
	28,312.790	29,398.566
	28,312.187	29,404.489
	28,309.771	29,415.319
	28,307.354	29,426.153
	28,304.939	29,436.987
	28,298.788	29,436.506
	28,299.193	29,432.366
	28,282.821	29,418.139

	THE SCHEDULE — commuea		
First column	Second column		
The Authority	Protected	Protected Place	
	28,228.771	29,478.082	
	28,234.171	29,483.259	
	28,253.850	29,501.045	
	28,277.983	29,474.291	
	28,297.214	29,452.972	
	28,298.156	29,446.858	
	28,299.942	29,444.978	
	28,303.939	29,444.453	
	28,301.832	29,456.225	
	28,299.941	29,467.512	
	28,298.479	29,476.076	
	28,296.616	29,487.504	
	28,295.294	29,495.946	
	28,293.933	29,504.895	
	28,292.127	29,516.752	
	28,290.768	29,525.688	
	28,289.633	29,534.551	
	28,288.583	29,546.403	
	28,288.035	29,555.331	
	28,287.783	29,564.309	
	28,287.909	29,576.266	
	28,288.240	29,585.294	
	28,288.778	29,594.177	
	28,289.957	29,606.242	
	28,291.121	29,615.187	
	28,292.530	29,624.104	
	28,294.830	29,635.814	

Order

	THE SCHEDOLE commuca	
First column	Second column	
The Authority	Protected Place	
	28,296.857	29,644.655
	28,299.093	29,653.331
	28,302.434	29,664.741
	28,305.202	29,673.364
	28,308.153	29,681.860
	28,311.909	29,691.227
	28,316.751	29,702.180
	28,320.679	29,710.418
	28,324.761	29,718.301
	28,330.347	29,728.768
	28,334.631	29,736.812
	28,339.071	29,744.630
	28,344.998	29,755.060
	28,349.449	29,762.919
	28,353.847	29,770.663
	28,359.742	29,781.089
	28,364.208	29,788.978
	28,368.630	29,796.768
	28,374.561	29,807.247
	28,379.015	29,815.090
	28,383.481	29,822.974
	28,389.232	29,833.618
	28,393.251	29,841.690
	28,396.958	29,849.819
	28,401.728	29,860.845
	28,405.176	29,869.131
	28,408.404	29,877.492

	THE SCHEDULE — conti	nuea	
First column	Second column		
The Authority	Pro	Protected Place	
	28,411.556	29,886.317	
	28,415.369	29,897.567	
	28,417.918	29,906.246	
	28,420.767	29,916.774	
	28,420.658	29,917.023	
	28,382.205	30,005.821	
	28,381.488	30,005.599	
	28,370.914	30,029.930	
	27,341.159	30,031.019	
	27,341.122	29,995.624	
	27,341.447	29,991.642	
	27,285.471	29,930.011	
	27,112.430	30,086.125	
	27,111.065	30,086.485	
	27,110.223	30,086.136	
	27,109.371	30,085.124	
	27,110.173	30,084.349	
	27,030.637	29,996.286	
	27,031.421	29,995.579	
	27,031.529	29,995.161	
	27,030.853	29,994.363	
	27,029.943	29,991.865	
	27,029.860	29,988.866	
	27,031.261	29,986.731	
	27,033.963	29,984.310	
	27,033.990	29,983.887	
	27,288.386	29,754.485	

First column	Second coli	ımn	
The Authority		Protected Place	
	27,532.704	29,533.896	
	27,701.845	29,381.276	
	27,705.730	29,377.742	
	27,569.127	29,226.270	
	27,569.506	29,225.869	
	27,563.658	29,219.389	
	27,277.850	29,446.321	
	27,220.347	29,491.732	
	27,218.182	29,492.958	
	27,215.737	29,493.562	
	27,213.356	29,493.486	
	27,210.806	29,492.610	
	27,210.631	29,492.835	
	27,122.366	29,410.332	
	27,122.578	29,410.121	
	27,121.056	29,407.724	
	27,120.565	29,405.151	
	27,121.014	29,402.551	
	27,122.474	29,400.290	
	27,176.869	29,341.473	
	27,792.537	28,681.009	
	27,793.534	28,673.972	
	27,794.609	28,664.939	
	27,795.666	28,652.547	
	27,796.732	28,639.004	
	27,797.102	28,625.791	
	27,796.841	28,612.939	

First column	Second	column
The Authority	Protected Place	
	27,769.631	27,860.065
	27,764.032	27,854.695
	27,720.028	27,776.643
	27,657.202	27,665.809
	27,652.809	27,657.386
	27,652.547	27,657.533
	27,512.874	27,411.859
	27,404.963	27,220.955
	27,293.460	27,024.529
	27,292.603	27,022.266
	27,288.662	27,007.212
	27,288.344	27,004.825
	27.288.511	26.975.614

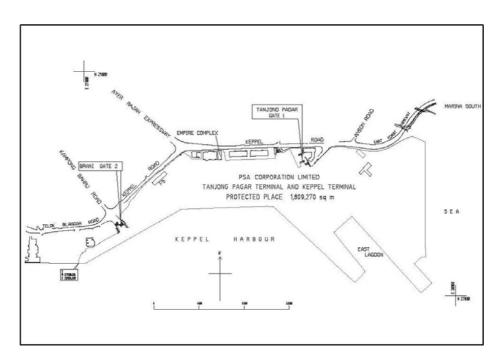
to the point of commencement and are delineated in the Plan set out below.

First column

Second column

The Authority

Protected Place



Director (Corporate Development), PSA Corporation Limited 2. Deleted by S 620/2009 wef 15/12/2009.

Senior Terminals Security Manager, PSA Corporation Limited

3. SEMBAWANG WHARVES.

All that area occupied by "SEMBAWANG WHARVES" containing an area of approximately 312,500 square metres and bounded by Fiji Road, Jamaica Road, Sembawang Shipyard, H M Dockyard, Stores Road, Stores Basin, Sembawang Park and Deptford Road.

The boundary commences at the westernmost corner of the aforesaid "SEMBAWANG WHARVES" which point bears the coordinates North 49,342.274 metres and East

First column

Second column

The Authority

Protected Place

27,216.569 metres of the Singapore Land Authority SVY 21 Datum and runs approximately as follows:

Northing	Easting
49,342.274	27,216.569
49,383.623	27,239.331
49,386.861	27,240.369
49,406.042	27,251.743
49,408.954	27,256.526
49,439.994	27,314.658
49,470.282	27,370.933
49,478.734	27,386.622
49,485.217	27,398.838
49,490.240	27,408.064
49,489.903	27,407.978
49,486.849	27,412.203
49,495.094	27,426.829
49,506.771	27,447.666
49,522.803	27,476.531
49,558.642	27,542.619
49,584.126	27,589.381
49,563.317	27,625.639
49,545.591	27,656.885
49,524.579	27,693.334
49,512.606	27,714.162
49,506.148	27,720.383
49,498.448	27,723.726

Order

THE SCHEDULE — continued			
First column	Second column		
The Authority	Protected Pl	Protected Place	
	49,490.251	27,723.287	
	49,367.320	27,654.402	
	49,327.834	27,633.993	
	49,324.491	27,634.413	
	49,324.480	27,634.615	
	49,321.503	27,639.675	
	49,319.456	27,642.940	
	49,318.621	27,644.951	
	49,306.532	27,666.063	
	49,309.041	27,667.707	
	49,362.714	27,698.153	
	49,352.393	27,716.567	
	49,345.243	27,729.151	
	49,337.805	27,742.036	
	49,336.487	27,741.436	
	49,335.211	27,742.644	
	49,332.835	27,746.785	
	49,335.447	27,748.622	
	49,328.286	27,761.364	
	49,323.858	27,769.138	
	49,299.424	27,811.861	
	49,298.193	27,814.483	
	49,298.921	27,816.904	
	49,294.152	27,826.134	
	49,418.344	27,896.971	
	49,436.914	27,907.607	
	49,432.845	27,915.070	

THE SCHEDULE — confinued			
First column	Second column		
The Authority	Protec	Protected Place	
	49,428.228	27,923.827	
	49,409.221	27,957.193	
	49,402.618	27,953.432	
	49,397.173	27,962.990	
	49,403.777	27,966.751	
	49,394.125	27,983.695	
	49,331.379	27,947.978	
	49,310.869	27,936.303	
	49,270.023	27,913.052	
	49,144.539	27,840.798	
	49,135.868	27,855.999	
	49,120.928	27,847.477	
	49,060.531	27,953.363	
	49,204.882	28,035.533	
	49,490.843	28,198.423	
	49,523.064	28,216.814	
	49,523.813	28,217.620	
	49,524.347	28,218.694	
	49,534.917	28,277.248	
	49,532.348	28,277.649	
	49,531.656	28,282.298	
	49,531.189	28,292.387	
	49,530.623	28,302.471	
	49,528,379	28,312.319	
	49,526.356	28,322.520	
	49,524.826	28,332.200	
	49,524.009	28,341.565	

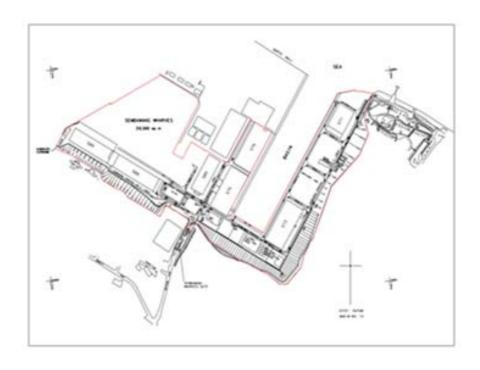
THE SCHEDULE — continued			
First column	Second column		
The Authority	Pro	Protected Place	
	49,512.554	28,332.037	
	49,505.888	28,331.358	
	49,502.035	28,329.033	
	49,494.968	28,331.228	
	49,464.222	28,319.241	
	49,459.292	28,316.802	
	49,456.660	28,316.198	
	49,443.757	28,311.595	
	49,411.690	28,318.489	
	49,391.358	28,325.782	
	49,320.824	28,294.648	
	49,287.256	28,262.325	
	49,216.070	28,194.101	
	49,206.827	28,190.555	
	49,190.406	28,184.503	
	49,170.057	28,176.685	
	49,119.571	28,157.523	
	49,039.203	28,127.767	
	49,038.474	28,125.064	
	49,034.967	28,121.225	
	49,019.994	28,114.291	
	48,997.663	28,103.972	
	48,986.153	28,096.359	
	48,946.197	28,086.729	
	48,891.087	28,037.195	
	48,890.310	28,015.309	
	48,890.263	28,012.609	

THE SCHEDULE — continued			
First column	Se	Second column	
The Authority	Pr	Protected Place	
	48,918.562	27,977.621	
	48,958.734	27,896.637	
	48,959.885	27,894.195	
	48,960.848	27,891.672	
	48,968.830	27,868.403	
	49,031.306	27,761.988	
	49,089.903	27,718.284	
	49,093.244	27,712.477	
	49,065.978	27,696.904	
	49,078.106	27,676.425	
	49,094.024	27,685.852	
	49,101.529	27,688.623	
	49,107.770	27,687.208	
	49,125.633	27,656.414	
	49,127.151	27,654.182	
	49,130.745	27,650.018	
	49,132.107	27,647.687	
	49,132.977	27,645.131	
	49,133.531	27,642.488	
	49,144.421	27,623.487	
	49,151.382	27,611.341	
	49,146.732	27,605.203	
	49,114.757	27,587.394	
	49,116.313	27,585.187	
	49,154.850	27,517.487	
	49,180.186	27,473.456	
	49,191.550	27,463.665	

THE SCHEDULE — continued

First column	Second column		
The Authority	Protecte	Protected Place	
	49,195.567	27,459.344	
	49,200.601	27,451.763	
	49,203.512	27,443.565	
	49,207.536	27,431.836	
	49,214.886	27,419.105	
	49,236.372	27,382.089	
	49,258.798	27,374.738	
	49,299.275	27,306.430	
	49,318.316	27,273.429	
	49,332.545	27,235.404	

to the point of commencement and are delineated in the Plan set out below.



First column

Second column

The Authority

Protected Place

Senior Terminals Security Manager, PSA Corporation Limited 4. BRANI TERMINAL.

All that area occupied by "BRANI TERMINAL" containing an area of approximately 861,550 square metres and bounded by Keppel Channel and Selat Sengkir.

The boundary commences at the north-westernmost corner of the aforesaid "BRANI TERMINAL" which point's co-ordinates are North 27,282.754 metres and East 26,954.037 metres of the Singapore Land Authority SVY 21 Datum and runs approximately as follows:

Northing	Easting
27,282.671	26,974.813
27,143.905	26,971.892
27,098.134	26,973.362
27,054.962	26,979.408
27,004.854	26,992.499
26,965.480	27,007.922
27,346.614	27,676.713
27,348.670	27,684.214
27,372.258	28,306.732
27,367.908	28,318.637
26,715.732	29,018.546
26,711.540	29,018.687
26,703.631	29,011.312
26,568.339	28,738.715
26,625.258	28,716.742
26,640.101	28,711.007

Order

	THE SCHEDOLE commuca	
First column	Second column	
The Authority	Protected Pla	ace
	26,649.390	28,700.920
	26,510.506	28,410.419
	26,510.031	28,409.534
	26,684.759	28,222.272
	26,734.009	28,268.294
	26,843.412	28,150.950
	26,858.152	28,152.300
	26,879.854	28,152.007
	26,906.040	28,092.816
	26,918.169	28,079.219
	26,980.779	28,032.001
	27,001.006	28,014.544
	27,003.125	28,012.535
	27,005.077	28,010.363
	27,006.413	28,007.876
	27,007.614	28,005.101
	27,009.514	27,999.595
	27,010.299	27,996.778
	27,012.020	27,987.919
	27,012.625	27,984.956
	27,015.805	27,979.841
	27,017.559	27,977.380
	27,019.459	27,975.031
	27,021.509	27,972.952
	27,023.786	27,971.127
	27,028.521	27,967.577
	27,030.889	27,966.053

THE SCHEDOLE — communed			
First column	Second co	Second column	
The Authority	Protected 1	Place	
	27,035.134	27,963.379	
	27,047.805	27,955.510	
	27,060.791	27,947.970	
	27,071.501	27,942.308	
	27,087.484	27,933.997	
	27,098.340	27,928.621	
	27,114.201	27,920.078	
	27,138.605	27,903.120	
	27,159.632	27,882.831	
	27,192.922	27,838.645	
	27,194.952	27,727.938	
	27,208.999	27,709.952	
	27,195.263	27,699.415	
	27,170.613	27,681.265	
	27,172.023	27,679.296	
	27,168.680	27,676.734	
	27,167.810	27,673.945	
	27,155.978	27,662.569	
	27,161.009	27,652.201	
	27,161.403	27,649.708	
	27,147.469	27,642.903	
	27,135.424	27,627.167	
	27,118.144	27,632.846	
	27,112.386	27,633.479	
	27,109.451	27,631.953	
	27,059.091	27,639.291	
	26,985.829	27,648.927	

	THE SCHEDULE communica	
First column	Second column	
The Authority	Protected Pla	ice
	26,947.180	27,654.087
	26,947.299	27,656.260
	26,927.086	27,658.074
	26,916.067	27,662.260
	26,920.548	27,673.584
	26,920.189	27,683.253
	26,914.099	27,685.491
	26,913.937	27,687.058
	26,913.491	27,688.569
	26,912.139	27,691.221
	26,910.730	27,693.843
	26,909.217	27,696.407
	26,906.532	27,700.359
	26,903.935	27,703.505
	26,899.559	27,707.726
	26,841.036	27,749.978
	26,786.606	27,744.569
	26,784.233	27,751.868
	26,782.890	27,751.460
	26,783.129	27,750.671
	26,778.261	27,749.137
	26,778.041	27,749.881
	26,764.045	27,745.374
	26,764.829	27,742.870
	26,763.810	27,740.898
	26,761.233	27,740.080
	26,766.284	27,724.136

THE SCHEDOLE — communed		
First column	Second column	
The Authority	Protected	Place
	26,753.655	27,719.951
	26,751.593	27,720.684
	26,749.897	27,720.069
	26,627.574	27,676.337
	26,666.293	27,575.810
	26,594.677	27,548.619
	26,593.337	27,548.991
	26,576.685	27,542.690
	26,599.144	27,484.123
	26,616.362	27,490.598
	26,624.662	27,488.309
	26,631.078	27,481.968
	26,636.879	27,472.832
	26,636.573	27,470.327
	26,631.044	27,467.291
	26,642.331	27,446.767
	26,647.921	27,449.867
	26,648.975	27,448.635
	26,653.155	27,440.078
	26,660.638	27,421.505
	26,670.114	27,393.015
	26,685.407	27,356.027
	26,691.076	27,336.822
	26,696.656	27,317.590
	26,701.472	27,298.462
	26,704.458	27,278.560
	26,707.946	27,258.842

First column	Second	column
The Authority	Protected Place	
	26,712.614	27,239.369
	26,714.657	27,229.759
	26,740.345	27,188.240
	26,760.431	27,158.096
	26,782.017	27,129.633
	26,808.932	27,097.493
	26,836.945	27,068.912
	26,858.297	27,049.555
	26,883.156	27,030.838
	26,923.059	27,005.782
	26,955.682	26,989.603
	26,998.826	26,971.958
	27,049.137	26,959.172
	27,097.206	26,952.664
	27,144.382	26,951.034
	27,282.754	26,954.037

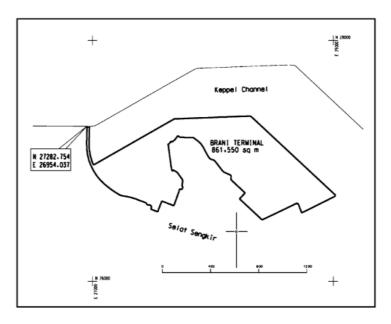
to the point of commencement and are delineated in the Plan set out below.

First column

Second column

The Authority

Protected Place



Senior Terminals Security Manager, PSA Corporation Limited

5. PSA Corporation Limited (KEPPEL DISTRIPARK).

All that area occupied by "PSA Corporation Limited (KEPPEL DISTRIPARK) — PROTECTED PLACE" containing an area of approximately 170, 769 square metres and bounded by Keppel Road, Kampong Bahru Road and Ayer Rajah Expressway.

The boundary commences at the northern-most corner of the aforesaid "PSA Corporation Limited (KEPPEL DISTRIPARK) — PROTECTED PLACE" which point's adopted co-ordinates are North 28,573.4 metres and East 27,517.9 metres. The point of commencement is 1,426.6 metres south and 2,482.1 metres west of the Survey Department origin (30,000 metres North, 30,000 metres East) of co-ordinates and runs approximately as under:

THE SCHEDULE — continued			
First column		Second column	
The Authority		Protected Place	
	Bearing.	Distance in metres.	
	133° 02′	15.0	
	133° 36′	255.0	
	133° 55′	50.0	
	134° 01′	58.8	
	180° 34′	5.5	
	196° 38′	10.9	
	220° 05′	18.9	
	218° 40′	22.5	
	227° 17′	73.6	
	227° 16′	160.3	
	227° 28′	78.6	
	228° 33′	220.0	
	228° 35′	136.7	
	316° 11′	49.3	
	331° 42′	23.3	
	344° 43′	85.1	
	356° 16′	63.5	
	09° 35′	58.5	
	348° 23′	23.8	
	299° 04′	20.2	
	339° 49′	7.3	
	65° 31′	33.9	
	62° 39′	27.7	
	65° 53′	33.1	
	55° 38′	11.1	
	48° 36′	11.3	

THE SCHEDULE — continued

First column		Second column
The Authority		Protected Place
	43° 23′	27.8
	49° 03′	54.5
	49° 31′	17.7
	78° 01′	10.9
	104° 15′	16.7
	123° 37′	13.0
	137° 27′	103.4
	47° 14′	81.7
	317° 19′	108.3
	337° 02′	9.6
	354° 16′	11.9
	22° 00′	9.9
	48° 23′	61.0
	43° 46′	12.1
	37° 45′	11.1
	47° 07′	7.8
	21° 46′	32.1
	357° 57′	31.8
	353° 40′	24.3
	335° 06′	28.4
	343° 23′	35.3
	343° 28′	8.2
	01° 04′	12.9
	25° 23′	13.5
	41° 49′	19.9

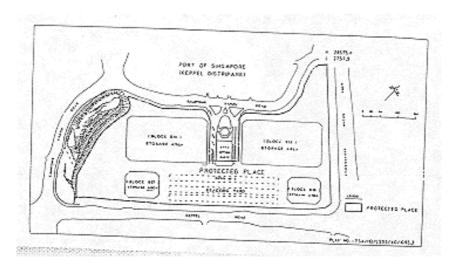
to the point of commencement and are delineated in the Plan set out hereunder.

First column

Second column

The Authority

Protected Place



Senior Terminals
Security Manager,

Corporation Limited

6. [Deleted by S 295/2017 wef 09/06/2017]

Senior Terminal Security and Safety Manager,

PSA

PSA Corporation Limited

7. [Deleted by s 620/2009, wef 15/12/2009]

[S 295/2017 wef 09/06/2017] [S 486/2014 wef 24/07/2014]

[S 61/2012 wef 13/02/2012]

[S 506/93 wef 17/12/1993]

[S 40/1998 wef 23/01/1998]

[S 591/2009 wef 01/12/2009]

[S 552/2011 wef 29/09/2011]

First column
The Authority

Second column

Protected Place

(10) S 580/91 [27.12.91] SHELL INSTALLATION AT PANDAN ROAD.

Marketing Director,

Shell Companies

(Pte.) Ltd.

First column
The Authority

Second column
Protected Place

All those areas comprised in PRIVATE LOT A10269 and PRIVATE LOT A10270 (also known as part of Government survey Lot 4789 Mukim No. 5 Pandan) containing areas of about 10,438.8 square metres and 51,707 square metres, respectively, and bounded approximately as follows:

Private Lot A10269

Commencing at a point which is 31,087.5 metres North and 18,286.8 metres North and 18,286.8 metres East of the Survey Department origin of coordinates (N. 30,000m, E. 30,000m) the boundaries run along successive lines of bearings and distances as under:

Bearing	Distance in metres
15° 07′ 30″	213.786
285° 08′ 30″	48.020
195° 09′ 00″	214.992

and bounded at the shoreline by rubble wall along successive lines of bearings and distances as under:

Bearing	Distance in metres
109° 53′ 21″	16.587
119° 24′ 03″	14.438
105° 52′ 16″	8.508
57° 45′ 44″	8.552
106° 06′ 34″	3.285

to the point of commencement.

Private Lot A10270

Commencing at a point which is 31,119.9 metres North and 18,172.7 metres East of the Survey Department origin of co-ordinates (N. 30,000m E.

First	column
The A	uthority

Second column

Protected Place

30,000m) the boundaries run along successive lines of bearings and distances as under:

Bearing	Distance in metres
15° 09′ 00″	101.219
105° 09′ 00″	43.5
15° 09′ 00″	113.0
285° 09′ 00″	15.208
236° 09′ 00″	9.29
285° 08′ 40″	24.384
15° 07′ 12″	36.545
18° 41′ 18″	111.696
272° 57′ 10″	110.197
262° 22′ 10″	11.87

and bounded at the shoreline by rubble wall along successive lines of bearings and distances as under:

211° 33′ 23″	28.230
204° 59′ 52″	29.610
205° 13′ 08″	117.393
220° 58′ 58″	45.554
188° 08′ 36″	44.442
163° 56′ 27″	31.635
141° 06′ 13″	30.691
134° 55′ 48″	16.281
122° 47′ 37″	30.918
120° 55′ 01″	22.416
113° 05′ 48″	17.243
106° 01′ 23″	20.860

First column
The Authority

Second column
Protected Place

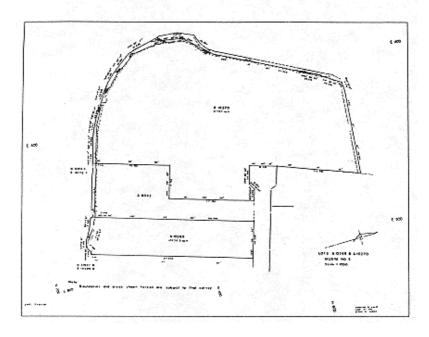
102° 09′ 13″

17.634

to the point of commencement.

The boundaries of "SHELL INSTALLATION AT PANDAN ROAD" are more particularly delineated in the Plan set out hereunder.

SHELL INSTALLATION AT PANDAN ROAD



First column
The Authority

Second column
Protected Place

President and Chief GENERAT Executive Officer of Senoko Energy Pte.

Ltd.

PUBLIC U
GENERAT STATION.

PUBLIC UTILITIES BOARD GAS TURBINE GENERATING PLANT AT SENOKO POWER STATION.

First column

Second column

All that area comprised in land Lot 1985, Mukim 13 (Sembawang) at Senoko Road, surrounded by a fencing containing an area of about 23,016.0 square metres and bounded approximately as follows:

Commencing at the south-western corner of the chain link fence which point is 49,699.619 metres North and 24,377.873 metres East of the Survey Department origin of co-ordinates 30,000 metres North, 30,000 metres East, the boundaries run along successive lines of fences of bearings and distances as under:

Bearing	Distance in metres
327° 19′ 50″	151.766
327° 19′ 50″	3.229
58° 17′ 24″	52.057
50° 19′ 39″	59.920
43° 52′ 09″	23.434
56° 42′ 18″	11.051
147° 20′ 30″	15.263
147° 20′ 30″	151.834
237° 21′ 27″	56.499
237° 21′ 27″	88.808

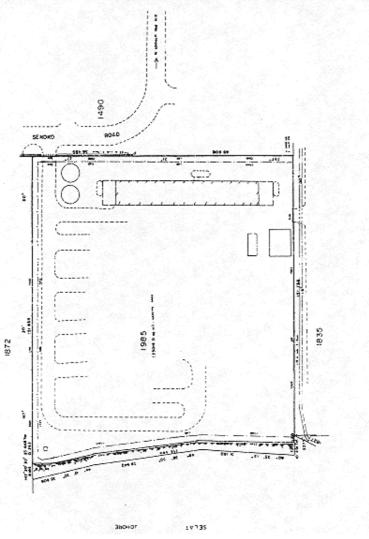
to the point of commencement.

The boundaries of the "PUBLIC UTILITIES BOARD GAS TURBINE GENERATING PLANT at Senoko Power Station" are more particularly delineated in the Plan set out hereunder.

First column

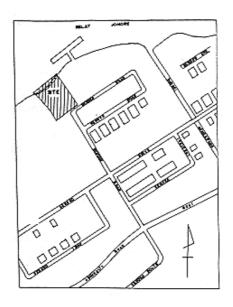
Second column

PUBLIC UTILITIES BOARD GAS TURBINE GENERATING PLANT SENOKO POWER STATION



First column

Second column



Location Plan Approx Scale 1:10,000 Geotex Surveyors Ptc. Ltd. 1 Goldhill Plaza #03-29, Podium Block Singapore 1130 Tel: 2537422 (2 lines) Fax: 2531700

Job Title Survey and Preparation of Plans and Descriptions for Gazetting of Gas Turbine

Plant Site at Senoko Mukim No. 13 Name: Sembawang Scale = 1:500 Co-ordinates of Origin: N. 30,000 m E. 30,000 m

res:

Horizontal datum adopted from Government Cadastral Plan
All grid values, dimensions and levels shown are in metres
Date of survey:— October 1991.

H.W.M. = High Water Mark

[S 490/2014 wef 25/07/2014]

First column Second column The Authority Protected Place

(12) S 71/92 [28.2.92] MANDAI RANGE

> Assistant Chief of General Staff

(Training).

First column

Second column

All that area comprised in State Land being part of Lot 60-15 and part of Lot 60-20, MUKIM NO. 14 (MANDAI) occupied by "MANDAI RANGE" containing an area of about 84,248 square metres and bounded approximately as follows:

Commencing at the northern-most gate post of the aforesaid "MANDAI RANGE" which point is 42,771.1 metres North and 21,931.7 metres East of the Survey Department origin of co-ordinates (30,000 metres North and 30,000 metres East), the boundaries run along successive lines of bearings and distances as under:

Bearing	Distance in metres
5° 05′	2.2
91° 46′	7.2
19° 33′	2.0
97° 39′	2.7
90° 01′	149.1
84° 12′	16.9
89° 41′	29.8
104° 29′	10.3
130° 05′	6.0
157° 11′	6.2
178° 53′	43.2
180° 44′	83.8
173° 48′	47.2
164° 46′	12.0
182° 31′	8.9
190° 14′	8.9
210° 41′	8.7
222° 11′	3.0

Order

First column		Second column
	225° 52′	5.9
	240° 46′	9.1
	248° 03′	3.0
	250° 59′	3.2
	260° 25′	8.8
	268° 54′	28.1
	268° 57′	30.0
	176° 12′	34.8
	184° 15′	17.8
	186° 02′	47.8
	178° 07′	14.9
	168° 27′	8.9
	153° 39′	9.1
	157° 11′	2.9
	163° 42′	3.0
	166° 30′	6.0
	184° 52′	24.1
	191° 43′	2.9
	196° 06′	3.0
	200° 14′	3.1
	204° 53′	2.9
	213° 24′	5.9
	222° 57′	6.0
	232° 02′	6.1
	240° 18′	6.0
	248° 18′	6.0
	261° 19′	9.1
	269° 55′	98.9

First column	Sec	cond column
	273° 33′	9.0
	285° 47′	6.0
	291° 19′	6.0
	300° 37′	3.1
	307° 36′	5.9
	322° 39′	9.0
	338° 25′	8.9
	357° 14′	6.0
	19° 13′	20.5
	14° 12′	23.8
	79° 52′	4.4
	0° 49′	206.3
	63° 33′	5.1
	62° 34′	4.6 (across a drain)
	334° 11′	8.9
	346° 27′	5.9
	355° 02′	3.0
	0° 47′	6.0
	4° 40′	47.1
	20° 11′	32.9
	12° 41′	31.5
	284° 53′	11.4
	294° 05′	6.1
	5° 05′	4.1
	5° 05′	6.4 (along a gate)

to the point of commencement.

The boundaries of "MANDAI RANGE" are more particularly delineated and edged pink on Survey

Order

THE SCHEDULE — continued

First column

Second column

Plan No. LE/91/59 GAZETTE filed in the office of the Director, Lands and Estates Organisation, Ministry of Defence, Singapore.

First column

Second column

The Authority

Protected Place

80/92 (13) S[6.3.92] TUAS NAVAL BASE Officer Tuas

Commanding,

Naval Base.

All that area comprised in part of State Land Lots 46-4, 46-5, 46-7, 46-8, 54-1, 54-3, 838, State Land Lot 46-6, part of reclaimed land Lot 987 and part of the sea, Mukim No. 7 (TUAS), containing an area of about 774,092 square metres and bounded approximately as follows:

Commencing at the northern-most corner of the boundary of the aforesaid "TUAS NAVAL BASE" which point is 31,423.2 metres North and 8,496.8 metres East of the Survey Department origin of coordinates (30,000 metres North and 30,000 metres East), the boundaries run along successive lines of bearings and distances as under:

Bearing	Distance in metres
133° 23′	15.3
125° 55′	116.7
141° 19′	267.1
155° 29′	39.6
156° 27′	128.5
150° 53′	23.8
139° 44′	24.0
128° 35′	24.0
117° 28′	21.9

	THE SCHEDULE —	- сопинией
First column		Second column
The Authority		Protected Place
	110° 44′	29.4
	108° 25′	27.3
	106° 06′	27.3
	103° 46′	27.3
	101° 26′	27.2
	99° 06′	27.4
	92° 27′	23.3
	88° 08′	23.2
	83° 48′	23.2
	79° 30′	23.2
	75° 12′	23.2
	70° 53′	23.2
	66° 34′	23.2
	62° 16′	23.2
	57° 41′	18.5
	52° 42′	18.5
	47° 51′	12.4
	140° 28′	347.2
	230° 28′	5.0
	140° 28′	134.0
	230° 28′	331.4
	230° 28′	19.9
	239° 31′	537.1 (across the sea)
	190° 07′	177.0 (across the sea)
	319° 41′	726.7 (across the sea)
	354° 47′	225.4 (across the sea)
	50° 26′	301.0 (across the sea)

THE SCHEDULE — continued

First column		Second column
The Authority		Protected Place
	50° 26′	60.9
	50° 26′	228.3
	336° 25′	40.2
	335° 27′	36.8
	321° 18′	261.6
	305° 54′	114.6
	313° 25′	17.3
	43° 23′	21.6

to the point of commencement.

The boundaries of "TUAS NAVAL BASE" are more particularly delineated and edged pink on Survey Print No. LE/91/60 GAZETTE filed in the office of the Director, Lands and Estates Organisation, Ministry of Defence, Singapore.

First column

Second column

The Authority

Protected Place

(14) S 105/92 [20.3.92] TUAS JETTY

Singapore Technologies Logistics Pte. Ltd.

All that area comprised in part of Lot 1502, Mukim No. 7 (TUAS) part of foreshore and part of seabed to the south-west of the mainland occupied by "TUAS JETTY" containing an area of about 1.60 hectares and bounded approximately as follows:

Commencing at the northern-most corner of the perimeter fence of the aforesaid "TUAS JETTY" which point's co-ordinates are 30,416.2 metres North and 4,204.5 metres East of the Survey Department origin of co-ordinates (30,000 metres North and 30,000 metres East), the boundaries run

7	ГНЕ SCHEDULE —	continued
First column		Second column
The Authority		Protected Place
	along successiv under:	e lines of bearings and distances as
	Bearing	Distance in metres
	149° 23′	52.0 (along chain link fence and gates)
	239° 20′	52.1 (along chain link fence)
	328° 22′	10.8 (along chain link fence)
	229° 24′	48.0 (about one metre offset from slipway)
	319° 04′	9.0 (along slipway)
	49° 28′	50.1 (about one metre offset from slipway)
	239° 23′	854.8 (about one metre offset from jetty)
	202° 39′	13.5 (about one metre offset from jetty)
	157° 29′	50.6 (about one metre offset from jetty)
	247° 31′	18.0 (about one metre offset from jetty)
	337° 29′	132.0 (about 2 metres offset from jetty)
	67° 39′	18.0 (about one metre offset from jetty)
	157° 28′	50.6 (about one metre offset from jetty)
	111° 58′	13.2 (about one metre offset from jetty)
	59° 23′	852.5 (about one metre offset from jetty)
	330° 39′	20.0 (along chain link fence)

First column

Second column

The Authority

Protected Place

59° 24′

52.1 (along chain link fence)

to the point of commencement.

The boundaries of "TUAS JETTY" are more particularly delineated and edged pink on Survey Plan No. LE/92/1/GAZETTE filed in the office of the Director, Lands and Estates Organisation, Ministry of Defence, Singapore.

First column

Second column

The Authority

Protected Place

(15) S 144/92 [27.3.92] Commander, HQ 2 PDF Command. NEE SOON WAREHOUSE

All that area comprised in part of State Land Lots 15, 17 and part of State Reserve (Old Sembawang Road), Mukim No. 19 (NORTH SELETAR) occupied by "NEE SOON WAREHOUSE" containing an area of about 7,406 square metres and bounded approximately as follows:

Commencing at the southern-most corner of the perimeter fence of the aforesaid "NEE SOON WAREHOUSE" which point is 43,516.7 metres North and 26,683.2 metres East of the Survey Department origin of co-ordinates (30,000 metres North and 30,000 metres East), the boundaries run along successive lines of fence of bearings and distances as under:

Bearing	Distance in metres
276° 49′	25.0
296° 13′	39.9
330° 17′	4.2
26° 05′	36.8
19° 18′	23.8

THE SCHEDULE — continued

First column		Second column
The Authority		Protected Place
	21° 16′	31.4
	44° 14′	18.1
	116° 06′	60.4
	207° 03′	6.0
	196° 16′	38.1
	205° 59′	32.0
	207° 26′	1.4 (across gate)
	206° 11′	12.2 (across gate)
	206° 14′	13.9

to the point of commencement.

The boundaries of "NEE SOON WAREHOUSE" are more particularly delineated and edged pink on Survey Plan No. LE/92/3/GAZETTE filed in the office of the Director, Lands and Estates Organisation, Ministry of Defence, Singapore.

First column

The Authority

Protected Place

(16) S 146/92 [27.3.92] S 212/92 The Director, Electricity Department, Public Utilities Board.

(16) S 146/92 [27.3.92] S PUBLIC UTILITIES BOARD 230/66/22/6.6 KV 212/92 The Director, SUBSTATION AT KAMPONG JAVA ROAD.

All that area comprised in part of Lot 801 TS No. 28 occupied by "PUB 230/66/22/6.6 KV SUBSTATION" containing an area of about 11,005 square metres and bounded approximately as follows:

Commencing at a point on the northernmost corner of the perimeter fence of the aforesaid "PUB SUBSTATION", which point is 32,866.4 metres North and 29,286.6 metres East of the Survey Department origin of co-ordinates (30,000 metres North, 30,000 metres East), the boundaries

First column

Second column

The Authority

Protected Place

run along successive lines of fence of bearings and distances as under:

Bearing	Distance in metres
201° 42′	36.9
199° 35′	35.5
197° 45′	35.7
204° 53′	36.2
197° 08′	10.1
296° 43′	44.3
207° 45′	0.5
297° 03′	31.1
297° 11′	6.0 (along a gate)
297° 03′	14.1
351° 21′	35.3
77° 25′	7.9
69° 54′	26.8
55° 01′	36.0
30° 19′	21.3
314° 02′	9.8
350° 13′	0.2
82° 55′	24.7

to a point where it meets a wall, thence along successive lines which follow a series of walls, gates and fence of bearings and distances as under:

Bearing	Distance in metres
82° 45′	4.7 (along a wall)
83° 06′	9.0 (along a gate)
83° 11′	4.7 (along a wall)

THE SCHEDULE —	continued
----------------	-----------

First column		Second column	
The Authority		Protected Place	
	83° 15′	15.4 (along a fence)	
	82° 05′	4.7 (along a wall)	
	82° 55′	8.3 (along a gate)	
	83° 03′	4.7 (along a wall)	
	84° 16′	3.8 (along a fence)	

President and Chief UBI AVENUE 4, SINGAPORE 408754

to the point of commencement.

The boundaries of the "PUB 230/66/22/6.6 KV SUBSTATION" are more particularly delineated and edged pink on Survey Plan No. 30017 filed in the office of the Chief Surveyor, Singapore.

Second column

Protected Place

First column

The Authority 351/92 The TOPPAN LEEFUNG PTE. LTD. UBI PLANT, 97 (17) S

Executive Officer, Toppan Leefung Pte.

Ltd.

All that area comprised in part of Lot 3134 Pt, Mukim 23, Paya Lebar, occupied by Toppan Leefung Pte. Ltd. and Toppan Security Printing Pte. Ltd. containing an area of approximately 5,501.7 square metres and bounded approximately as follows:

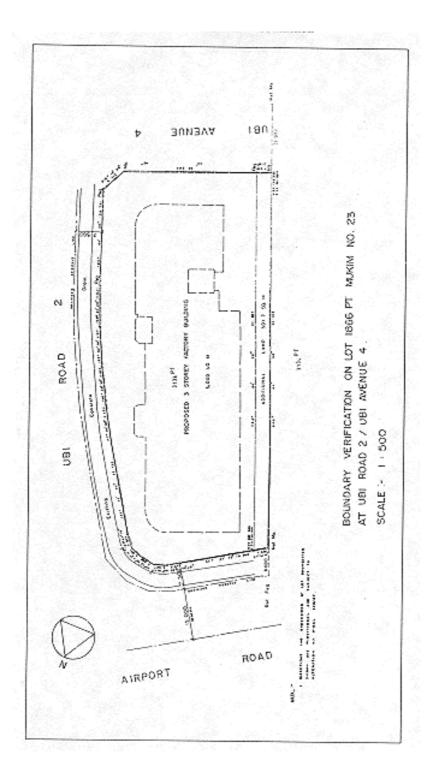
Commencing at a point on the southern corner of the perimeter fence of the aforesaid Toppan Leefung Pte. Ltd. and Toppan Security Printing Pte. Ltd., which is approximately 35,149.244 metres North and 34,761.004 metres East of the Survey Department origin of co-ordinates, the boundary runs along a fence on a bearing of 66° 44' 44" for a distance of 43.784 metres (partly across the main entrance gate), thence along

successive lines of fences of bearings and distances as under:

Bearing	Distance in metres
25° 12′ 30″	8.712
338° 05′ 30″	28.701
336° 34′ 20″	11.921
333° 32′ 00″	11.921
330° 30′ 20″	11.923
327° 28′ 00″	11.922
325° 56′ 20″	26.724
317° 37′ 10″	3.946
292° 34′ 50″	3.991
270° 13′ 50″	3.988
246° 19′ 40″	3.987
236° 43′ 20″	6.841
237° 07′ 40″	19.366
237° 51′ 14″	4.555
156° 44′ 40″	111.125

to the point of commencement.

The boundaries of Toppan Leefung Pte. Ltd. and Toppan Security Printing Pte. Ltd. are more particularly delineated in the Plan set out hereunder.



[S 637/2015 wef 04/11/2015]

First column
The Authority

Second column
Protected Place

(18) S 505/92 [11.12.92 Assistant Chief of General Staff (Training).

(18) S 505/92 [11.12.92] PULAU TEKONG M203 RANGE

All that area comprised in parts of State Land Lots 482, 49, 503, 533, 545, 298, part of foreshore, part of seabed, part of Sungei Seminei and part of State Reserve, Mukim No. 33 (PULAU TEKONG) occupied by "PULAU TEKONG M203 RANGE" containing an area of about 168,078 square metres and bounded approximately as follows:

Commencing at a point on the northern-most corner of the boundary of the aforesaid "PULAU TEKONG M203 RANGE" which point is 42,884.0 metres North and 50,435.6 metres East of the Survey Department origin of co-ordinates (30,000 metres North and 30,000 metres East), the boundaries run along successive lines of bearings and distances as under:

Bearing	Distance in metres
109° 15′	170.0 (partly across Sungei Seminei)
176° 53′	17.7 (to meet the northern edge of cattle fence)
176° 53′	39.3 (along cattle fence)
175° 21′	50.4 (along cattle fence)
167° 22′	22.9 (along cattle fence)
162° 29′	27.7 (along cattle fence)
158° 34′	25.1 (along cattle fence)
143° 50′	32.0 (along cattle fence)

Order

[1993 Ed. p. 99

THE SCHEDULE — continued

	Second column
	Protected Place
183° 58′	12.7 (along cattle fence)
200° 13′	14.9 (along cattle fence)
189° 49′	85.2 (along cattle fence)
189° 49′	277.5 (partly across the sea)
295° 43′	410.0 (across the sea)
26° 02′	520.0 (partly across the sea)
	200° 13′ 189° 49′ 189° 49′ 295° 43′

to the point of commencement.

The boundaries of "PULAU TEKONG M203 RANGE" are more particularly delineated and edged pink on Survey Plan No. LE/92/16 GAZETTE filed in the office of the Director, Lands and Estates Organisation, Ministry of Defence, Singapore.

[S 506/93 wef 17/12/1993] [S 458/96 wef 01/01/1995]

LEGISLATIVE HISTORY

PROTECTED PLACES (CONSOLIDATION) ORDER (CHAPTER 256, O 4)

This Legislative History is provided for the convenience of users of the Protected Places (Consolidation) Order. It is not part of this Order.

1. G. N. No. S 319/1991 — Protected Places (Consolidation) Order 1991

Date of commencement : Date not available

2. G. N. No. S 366/1993

Date of commencement : Date not available

3. G. N. No. S 506/1993

Date of commencement : Date not available

4. 1993 Revised Edition — Protected Places (Consolidation) Order

Date of operation : 1 April 1993

5. G. N. No. S 458/1996 — Protected Places (Consolidation) (Amendment)
Order 1996

Date of commencement : 1 January 1995

6. G. N. No. S 40/1998 — Protected Places (Consolidation) (Amendment)
Order 1998

Date of commencement : 23 January 1998

7. G. N. No. S 418/2000 — Protected Places (Consolidation) (Amendment)
Order 2000

Date of commencement : 20 September 2000

8. G. N. No. S 75/2005 — Protected Places (Consolidation) (Amendment)
Order 2005

Date of commencement : 15 February 2005

9. G. N. No. S 344/2005 — Protected Places (Consolidation) (Amendment No. 2) Order 2005

Date of commencement : 3 June 2005

10. G. N. No. S 298/2006 — Protected Places (Consolidation) (Amendment) Order 2006

Date of commencement : 8 June 2006

11. G. N. No. S 124/2008 — Protected Places (No. 2) Order 2008

Date of commencement : 14 March 2008

12. G. N. No. S 591/2009 — Protected Places (Consolidation) (Amendment) Order 2009

Date of commencement : 1 December 2009

13. G. N. No. S 620/2009 — Protected Places (Consolidation) (Amendment No. 2) Order 2009

Date of commencement : 15 December 2009

14. G. N. No. S 611/2010 — Protected Places (Consolidation) (Amendment) Order 2010

Date of commencement : 26 October 2010

15. G. N. No. S 552/2011 — Protected Places (Consolidation) (Amendment) Order 2011

Date of commencement : 29 September 2011

16. G.N. No. S 61/2012 — Protected Places (Consolidation) (Amendment)
Order 2012

Date of commencement : 13 February 2012

17. G.N. No. S 19/2013 — Protected Places (Consolidation) (Amendment) Order 2013

Date of commencement : 16 January 2013

18. G.N. No. S 486/2014 — Protected Places (Consolidation) (Amendment No. 4) Order 2014

Date of commencement : 24 July 2014

19. G.N. No. S 490/2014 — Protected Places (Miscellaneous Amendments)
Order 2014

Date of commencement : 25 July 2014

20. G.N. No. S 637/2015 — Protected Places (Miscellaneous Amendments) (No. 2) Order 2015

Date of commencement : 4 November 2015

21. G.N. No. S 230/2016 — Protected Places (No. 3) Order 2016

Date of commencement : 24 May 2016

22. G.N. No. S 295/2017 — Protected Places (No. 3) Order 2017

Date of commencement : 9 June 2017

23. G.N. No. S 399/2017 — Protected Places (Miscellaneous Amendments) Order 2017

Date of commencement : 19 July 2017