First published in the Government Gazette, Electronic Edition, on 20th May 2013 at 5:00 pm.

## No. S 306

# PROTECTED AREAS AND PROTECTED PLACES ACT (CHAPTER 256)

## PROTECTED PLACES (NO. 5) ORDER 2013

#### ARRANGEMENT OF PARAGRAPHS

## Paragraph

- 1. Citation and commencement
- 2. Premises declared to be protected places The Schedule

In exercise of the powers conferred by section 5(1) of the Protected Areas and Protected Places Act, the Minister for Home Affairs hereby makes the following Order:

## Citation and commencement

**1.** This Order may be cited as the Protected Places (No. 5) Order 2013 and shall come into operation on 20th May 2013.

## Premises declared to be protected places

2. The premises described in the second column of the Schedule are hereby declared to be protected places for the purposes of the Act, and no person shall be in those premises unless he is in possession of a pass-card or permit issued by the authority specified in the first column of the Schedule or has received the permission of an authorised officer on duty at the premises to enter the premises.

## THE SCHEDULE

First column

Second column

The Authority

Protected Place

Managing Director, SP Powergrid Ltd (1) Banyan Drive 66kV Sub Station.

All that area comprised in part of Lot 1124P - MK34, along Banyan Drive occupied by "Banyan Drive 66kV Sub Station" containing an area of about 2603.4 square metres and bounded approximately as follows:

Commencing at the corner of the aforesaid "Banyan Drive 66kV Sub Station" which point is 27082.813 metres North and 10353.505 metres East of the Singapore Land Authority SVY 21 Datum, the boundaries run along successive lines of coordinates approximately as follows:

Northing	Easting
27082.813	10353.505
27116.706	10400.618
27080.357	10426.767
27046.338	10379.660

to the point of commencement.

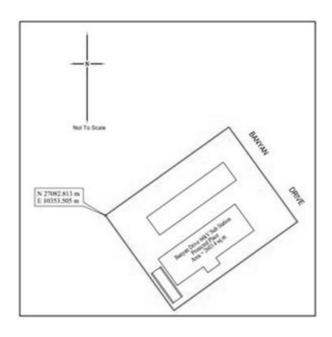
The boundaries of "Banyan Drive 66kV Sub Station" are more particularly delineated on the Survey Plan set out below.

First column

Second column

The Authority

Protected Place



First column

The Authority

Managing Director, SP Powergrid Ltd Second column

Protected Place

(2) Boon Lay Way 66kV Sub Station.

All that area comprised in part of Lot 6691A - MK05, along Boon Lay Way occupied by "Boon Lay Way 66kV Sub Station" containing an area of about 5289.6 square metres and bounded approximately as follows:

Commencing at the corner of the aforesaid "Boon Lay Way 66kV Sub Station" which point is 34767.191 metres North and 18620.918 metres East of the Singapore Land Authority SVY 21 Datum, the boundaries run along successive lines of co-ordinates approximately as follows:

Northing

Easting

THE SCHEDULE — continued

First column	Se	cond column
The Authority	Protected Place	
	34767.191	18620.918
	34768.464	18632.032
	34769.450	18642.553
	34770.145	18647.765
	34729.154	18652.102
	34709.615	18654.231
	34690.944	18656.771
	34684.829	18657.652
	34681.770	18658.063
	34672.131	18659.380
	34654.286	18661.871
	34644.080	18663.190
	34655.057	18650.747
	34663.117	18641.729
	34663.314	18641.560
	34664.293	18640.434
	34664.478	18640.234
	34667.638	18636.487
	34672.550	18631.169
	34673.037	18630.607
	34676.931	18626.181
	34677.377	18625.613
	34680.838	18621.702
	34712.461	18585.597
	34720.175	18579.096
	34738.083	18595.420
	34740.426	18597.250

First column

Second column

The Authority

Protected Place

34742.780

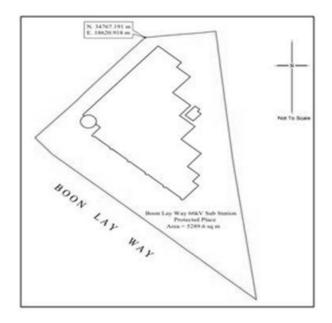
18599.251

34760.438

18614.810

to the point of commencement.

The boundaries of "Boon Lay Way 66kV Sub Station" are more particularly delineated on the Survey Plan set out below.



First column

Second column

The Authority

Protected Place

Managing Director, SP Powergrid Ltd

(3) Gul Channel 66kV Sub Station.

All that area comprised in part of Lot 778L - MK07, along Gul Road occupied by "Gul Channel 66kV Sub Station" containing an area of about 5001.3 square metres and bounded approximately as follows:

THE SCHEDULE — continued

First column

Second column

The Authority

Protected Place

Commencing at the corner of the aforesaid "Gul Channel 66kV Sub Station" which point is 32154.761 metres North and 9326.705 metres East of the Singapore Land Authority SVY 21 Datum, the boundaries run along successive lines of coordinates approximately as follows:

Northing	Easting
32154.761	9326.705
32154.781	9326.912
32161.468	9380.918
32141.572	9383.463
32129.464	9385.070
32110.654	9387.503
32092.589	9389.900
32082.922	9391.124
32073.485	9392.311
32071.085	9392.371
32070.968	9392.372
32064.147	9337.980
32078.026	9336.330
32084.132	9335.573
32110.790	9332.227
32133.633	9329.402
32147.047	9327.739
32153.150	9326.964
32154.583	9326.734

to the point of commencement.

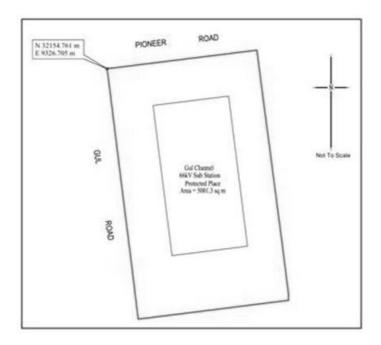
First column

Second column

The Authority

Protected Place

The boundaries of "Gul Channel 66kV Sub Station" are more particularly delineated on the Survey Plan set out below.



First column

The Authority

Managing Director, SP Powergrid Ltd Second column

Protected Place

(4) International Road 66kV Sub Station.

All that area comprised in part of Lot 824C - MK06, along Kian Teck Avenue occupied by "International Road 66kV Sub Station" containing an area of about 2875.2 square metres and bounded approximately as follows:

Commencing at the corner of the aforesaid "International Road 66kV Sub Station" which point is 34520.019 metres North and 12448.725 metres East of the Singapore Land Authority SVY 21

First column

Second column

The Authority

Protected Place

Datum, the boundaries run along successive lines of co-ordinates approximately as follows:

Northing	Easting
34520.019	12448.725
34507.812	12448.378
34506.942	12448.080
34501.980	12448.048
34501.112	12449.282
34481.987	12449.020
34481.120	12447.861
34476.196	12447.823
34472.704	12448.070
34472.842	12509.352
34519.963	12509.473
34520.170	12452.378

to the point of commencement.

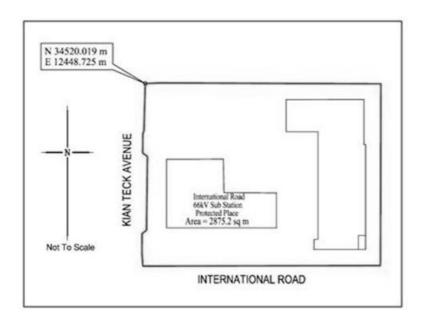
The boundaries of "International Road 66kV Sub Station" are more particularly delineated on the Survey Plan set out below.

First column

Second column

The Authority

Protected Place



First column

The Authority

Managing Director, SP Powergrid Ltd Second column

Protected Place

(5) Jurong Harbour 66kV Sub Station.

All that area comprised in part of Lot 482N - MK06, along Jalan Buroh occupied by "Jurong Harbour 66kV Sub Station" containing an area of about 3033.1 square metres and bounded approximately as follows:

Commencing at the corner of the aforesaid "Jurong Harbour 66kV Sub Station" which point is 32149.397 metres North and 9561.610 metres East of the Singapore Land Authority SVY 21 Datum, the boundaries run along successive lines of co-ordinates approximately as follows:

Northing

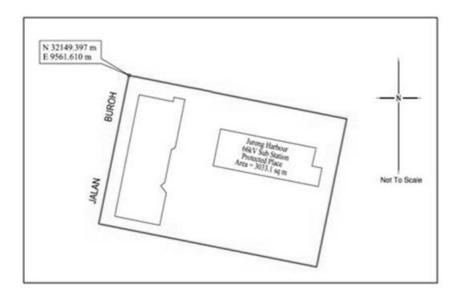
Easting

THE SCHEDULE — continued

First column	Second column	
The Authority	Protected Place	
	32149.397	9561.610
	32147.313	9561.133
	32132.063	9558.066
	32104.825	9552.491
	32091.847	9617.963
	32136.321	9627.045
	32144.370	9586.643
	32144.528	9586.368
	32145.739	9580.289
	32145.692	9580.166

to the point of commencement.

The boundaries of "Jurong Harbour 66kV Sub Station" are more particularly delineated on the Survey Plan set out below.



THE	<b>SCHEDUL</b>	F	continued
THE	OCHEDUL	L	comunuea

First column

Second column

The Authority

Protected Place

Managing Director, SP Powergrid Ltd (6) New Mobil 66kV Sub Station.

All that area comprised in part of Lot 1292N - MK6, along Pioneer Road occupied by "New Mobil 66kV Sub Station" containing an area of about 1774.3 square metres and bounded approximately as follows:

Commencing at the corner of the aforesaid "New Mobil 66kV Sub Station" which point is 32669.787 metres North and 11469.168 metres East of the Singapore Land Authority SVY 21 Datum, the boundaries run along successive lines of co-ordinates approximately as follows:

Northing	Easting
32669.787	11469.168
32670.143	11469.625
32670.171	11469.660
32673.391	11477.185
32673.346	11477.394
32678.646	11487.078
32678.341	11487.189
32674.206	11488.899
32673.194	11489.094
32672.360	11489.023
32671.373	11525.460
32643.395	11525.125
32640.804	11525.055
32640.816	11511.782
32640.794	11495.624
32640.869	11476.025
32640.840	11470.250

First column

Second column

The Authority

Protected Place

32654.045

11469.709

32669.136

11469.190

to the point of commencement.

The boundaries of "New Mobil 66kV Sub Station" are more particularly delineated on the Survey Plan set out below.



First column

Second column

The Authority

Protected Place

Managing Director, SP Powergrid Ltd (7) Northern Tuas 66kV Sub Station.

All that area comprised in part of Lot 2228N - MK07, along Tuas Avenue 11 occupied by "Northern Tuas 66kV Sub Station" containing an area of about 4319.8 square metres and bounded approximately as follows:

First column

Second column

The Authority

Protected Place

Commencing at the corner of the aforesaid "Northern Tuas 66kV Sub Station" which point is 34256.911 metres North and 6558.600 metres East of the Singapore Land Authority SVY 21 Datum, the boundaries run along successive lines of co-ordinates approximately as follows:

Northing	Easting
34256.911	6558.600
34255.762	6559.836
34252.614	6563.216
34238.689	6577.989
34238.499	6577.810
34233.958	6582.645
34234.169	6582.845
34230.008	6587.223
34220.553	6597.043
34205.742	6582.967
34178.621	6557.501
34161.345	6541.003
34175.979	6525.494
34197.686	6502.547
34215.665	6519.526
34247.716	6549.885

to the point of commencement.

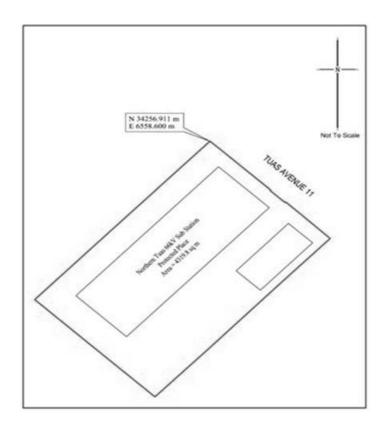
The boundaries of "Northern Tuas 66kV Sub Station" are more particularly delineated on the Survey Plan set out below.

First column

Second column

The Authority

Protected Place



First column

Second column

The Authority

Protected Place

Managing Director, SP Powergrid Ltd (8) Pulau Ayer Merbau I 66kV Sub Station.

All that area comprised in part of Lot 408X - MK34, along Ayer Merbau Road occupied by "Pulau Ayer Merbau I 66kV Sub Station" containing an area of about 5472.8 square metres and bounded approximately as follows:

Commencing at the corner of the aforesaid "Pulau Ayer Merbau I 66kV Sub Station" which point is 28559.137 metres North and 14594.138 metres East

First column

Second column

The Authority

Protected Place

of the Singapore Land Authority SVY 21 Datum, the boundaries run along successive lines of co-ordinates approximately as follows:

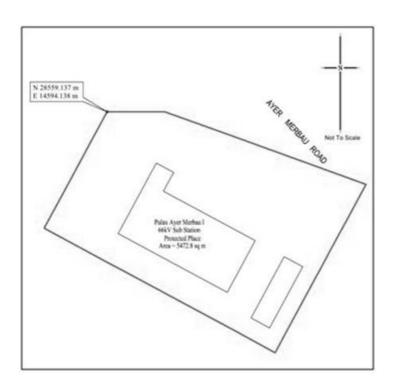
Easting
14594.138
14594.030
14587.797
14581.583
14572.173
14572.188
14592.650
14607.634
14621.617
14635.406
14635.477
14640.250
14640.382
14652.910
14653.057
14656.665
14667.635
14668.547
14672.925
14679.370
14684.721
14684.825
14684.614

THE SCHEDULE — continued

First column	Second column	
The Authority	Protected Place	
	28535.784	14678.951
	28550.919	14637.287
	28559 136	14614 316

to the point of commencement.

The boundaries of "Pulau Ayer Merbau I 66kV Sub Station" are more particularly delineated on the Survey Plan set out below.



First column

Second column

The Authority

Protected Place

Managing Director, SP Powergrid Ltd (9) Pulau Ayer Merbau II 66kV Sub Station.

First column

Second column

The Authority

Protected Place

All that area comprised in part of Lot 669W - MK34, within the Petrochemical Corporation of Singapore (PCS) premises occupied by "Pulau Ayer Merbau II 66kV Sub Station" containing an area of about 3518.6 square metres and bounded approximately as follows:

Commencing at the corner of the aforesaid "Pulau Ayer Merbau II 66kV Sub Station" which point is 27930.287 metres North and 15641.417 metres East of the Singapore Land Authority SVY 21 Datum, the boundaries run along successive lines of co-ordinates approximately as follows:

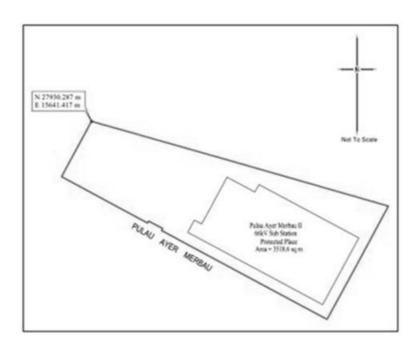
Northing	Easting
27930.287	15641.417
27910.930	15630.988
27901.617	15648.182
27894.737	15660.890
27895.409	15661.247
27892.831	15666.167
27892.069	15665.764
27891.926	15666.028
27891.968	15666.062
27889.024	15671.477
27888.984	15671.546
27879.641	15688.835
27871.037	15704.767
27861.062	15723.345
27879.571	15733.379
27900.657	15744.685
27907.288	15721.685

THE SCHEDULE — continued

First column	Second column		
The Authority	Protecte	Protected Place	
	27916.518	15689.681	
	27921.352	15672.715	
	27925.510	15658.149	

to the point of commencement.

The boundaries of "Pulau Ayer Merbau II 66kV Sub Station" are more particularly delineated on the Survey Plan set out below.



First column

Second column

The Authority

Protected Place

Managing Director, SP Powergrid Ltd

(10) Pulau Merlimau New 66kV Sub Station.

All that area comprised in part of Lot 2356N - MK34, within the Singapore Refining Company (SRC) premises occupied by "Pulau Merlimau New 66kV Sub Station" containing an area of about

First column

Second column

The Authority

Protected Place

3326.9 square metres and bounded approximately as follows:

Commencing at the corner of the aforesaid "Pulau Merlimau New 66kV Sub Station" which point is 30069.999 metres North and 13814.700 metres East of the Singapore Land Authority SVY 21 Datum, the boundaries run along successive lines of co-ordinates approximately as follows:

Northing	Easting
30069.999	13814.700
30066.839	13826.359
30064.420	13835.424
30061.367	13846.522
30058.964	13855.307
30056.592	13864.784
30055.838	13868.126
30055.824	13868.185
30055.877	13868.196
30055.908	13868.211
30055.866	13868.393
30054.358	13873.785
30054.298	13873.969
30054.206	13873.935
30054.017	13874.395
30043.281	13871.510
30019.867	13865.251
30005.466	13861.360
30002.480	13860.475
30002.320	13860.424

THE	SCHEDU	LE —	continued

20

First column	Second column	
The Authority	Protected Place	
	30002.262	13860.407
	30003.178	13856.647
	30003.588	13853.263
	30008.315	13835.961
	30011.505	13824.360
	30015.433	13809.851
	30017.771	13801.331
	30018.339	13801.215
	30029.998	13804.233
	30041.614	13807.255
	30056.020	13811.030

to the point of commencement.

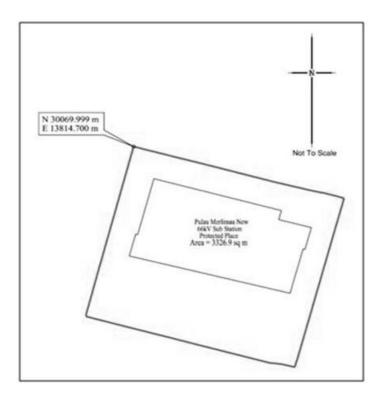
The boundaries of "Pulau Merlimau New 66kV Sub Station" are more particularly delineated on the Survey Plan set out below.

First column

Second column

The Authority

Protected Place



First column

Second column

The Authority

Protected Place

Managing Director, SP Powergrid Ltd (11) Pulau Sakra 66kV Sub Station.

All that area comprised in part of Lot 0856N - MK34, along Sakra Road occupied by "Pulau Sakra 66kV Sub Station" containing an area of about 3912.9 square metres and bounded approximately as follows:

Commencing at the corner of the aforesaid "Pulau Sakra 66kV Sub Station" which point is 27368.338 metres North and 13500.356 metres East of the Singapore Land Authority SVY 21 Datum, the

First column

Second column

The Authority

Protected Place

boundaries run along successive lines of co-ordinates approximately as follows:

Northing	Easting
27368.338	13500.356
27341.119	13541.153
27340.331	13542.363
27337.293	13546.785
27316.675	13525.472
27283.145	13490.648
27303.134	13471.470
27320.555	13454.752
27322.321	13453.111
27324.720	13455.542
27324.153	13456.076
27328.477	13460.553
27332.218	13464.383
27332.792	13463.849

to the point of commencement.

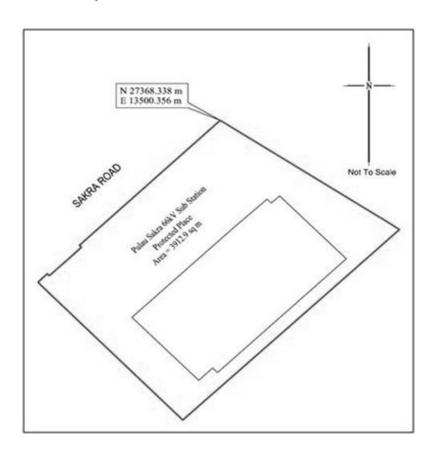
The boundaries of "Pulau Sakra 66kV Sub Station" are more particularly delineated on the Survey Plan set out below.

First column

Second column

The Authority

Protected Place



First column

The Authority

Managing Director, SP Powergrid Ltd

Second column

Protected Place

(12) Pulau Seraya I 66kV Sub Station.

All that area comprised in part of Lot 00715P - MK34, within the Pulau Seraya Power Station premises occupied by "Pulau Seraya I 66kV Sub Station" containing an area of about 4237.5 square metres and bounded approximately as follows:

Commencing at the corner of the aforesaid "Pulau Seraya I 66kV Sub Station" which point is 29418.667

First column

Second column

The Authority

Protected Place

metres North and 16191.749 metres East of the Singapore Land Authority SVY 21 Datum, the boundaries run along successive lines of coordinates approximately as follows:

Northing	Easting
29418.667	16191.749
29397.695	16213.404
29396.556	16212.306
29395.498	16213.403
29367.700	16242.175
29366.820	16243.064
29356.586	16253.682
29348.835	16246.180
29345.173	16249.977
29324.012	16229.562
29326.648	16226.735
29325.598	16225.748
29331.155	16220.002
29332.198	16221.037
29335.884	16217.263
29336.659	16216.461
29329.608	16209.648
29343.706	16195.061
29345.027	16196.316
29345.857	16195.443
29347.725	16193.477
29353.095	16198.718
29355.874	16195.851

THE SCHEDULE — continued

First column	Second column	
The Authority	Protected Place	
	29358.044	16197.949
	29359.746	16196.188
	29364.564	16191.201
	29363.648	16190.316
	29355.727	16182.664
	29368.273	16169.734
	29379.555	16158.139
	29387.358	16165.662
	29388.418	16166.518
	29390.797	16168.811
	29391.821	16167.730
	29401.838	16177.402
	29402.892	16176.294
	29407.943	16181.122
	29405.801	16183.257
	29407.820	16185.266
	29409.841	16183.200

to the point of commencement.

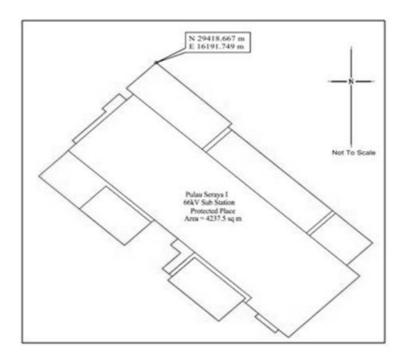
The boundaries of "Pulau Seraya I 66kV Sub Station" are more particularly delineated on the Survey Plan set out below.

First column

Second column

The Authority

Protected Place



First column

The Authority

Managing Director, SP Powergrid Ltd Second column

Protected Place

(13) Pulau Seraya II 66kV Sub Station.

All that area comprised in part of Lot 0365K - MK34, within the Pulau Seraya Power Station premises occupied by "Pulau Seraya II 66kV Sub Station" containing an area of about 6508.0 square metres and bounded approximately as follows:

Commencing at the corner of the aforesaid "Pulau Seraya II 66kV Sub Station" which point is 29006.277 metres North and 16052.636 metres East of the Singapore Land Authority SVY 21 Datum, the boundaries run along successive lines of co-ordinates approximately as follows:

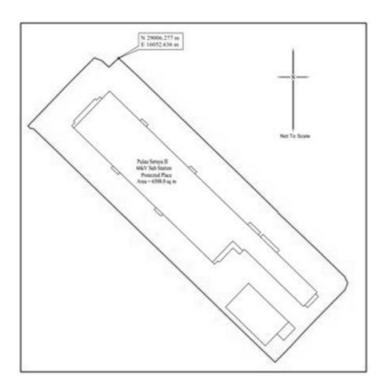
First column	Second	l column
The Authority	Protect	ed Place
	Northing	Easting
	29006.277	16052.636
	29002.525	16048.583
	29005.247	16045.660
	29006.405	16042.500
	28995.771	16031.904
	28978.000	16014.808
	28976.895	16015.858
	28976.989	16016.934
	28973.140	16020.983
	28968.693	16025.617
	28952.913	16041.892
	28925.815	16069.969
	28913.317	16082.914
	28901.081	16095.525
	28892.176	16104.792
	28879.496	16117.970
	28886.395	16124.769
	28890.980	16128.922
	28896.477	16134.170
	28909.785	16147.265
	28912.477	16148.262
	28915.112	16147.149
	28925.553	16136.418
	28937.916	16123.340
	28941.586	16119.394
	28942.167	16119.146

THE SCHEDULE — continued

First column	Second	column	
The Authority	Protecto	Protected Place	
	28952.436	16108.654	
	28967.227	16093.346	
	28981.591	16078.469	
	28994.062	16065.579	
	29000.304	16059.116	
	29000.659	16058.636	

to the point of commencement.

The boundaries of "Pulau Seraya II 66kV Sub Station" are more particularly delineated on the Survey Plan set out below.



First column

Second column

The Authority

Protected Place

Managing Director, SP Powergrid Ltd

(14) Pioneer Crescent 66kV Sub Station.

All that area comprised in part of Lot 4436W - MK06, along Pioneer Crescent occupied by "Pioneer Crescent 66kV Sub Station" containing an area of about 3529.9 square metres and bounded approximately as follows:

Commencing at the corner of the aforesaid "Pioneer Crescent 66kV Sub Station" which point is 32621.396 metres North and 12437.074 metres East of the Singapore Land Authority SVY 21 Datum, the boundaries run along successive lines of co-ordinates approximately as follows:

Northing	Easting
32621.396	12437.074
32635.111	12463.602
32634.316	12464.024
32638.629	12472.329
32639.425	12471.906
32642.428	12477.763
32572.394	12507.834
32552.901	12462.638

to the point of commencement.

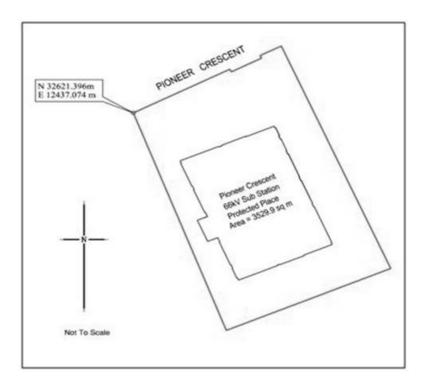
The boundaries of "Pioneer Crescent 66kV Sub Station" are more particularly delineated on the Survey Plan set out below.

First column

Second column

The Authority

Protected Place



First column

The Authority

Managing Director, SP Powergrid Ltd Second column

Protected Place

(15) Pioneer Road 66kV Sub Station.

All that area comprised in part of Lot 01347X - MK07, along Pioneer Road occupied by "Pioneer Road 66kV Sub Station" containing an area of about 6260.2 square metres and bounded approximately as follows:

Commencing at the corner of the aforesaid "Pioneer Road 66kV Sub Station" which point is 33133.663 metres North and 8286.644 metres East of the Singapore Land Authority SVY 21 Datum, the

First column

Second column

The Authority

Protected Place

boundaries run along successive lines of co-ordinates approximately as follows:

Northing	Easting
33133.663	8286.644
33100.341	8321.852
33094.346	8328.068
33080.710	8315.323
33072.460	8307.412
33068.038	8303.126
33045.189	8281.639
33032.221	8269.385
33023.265	8260.794
33023.491	8241.477
33030.096	8234.710
33053.134	8210.203
33069.856	8226.062

to the point of commencement.

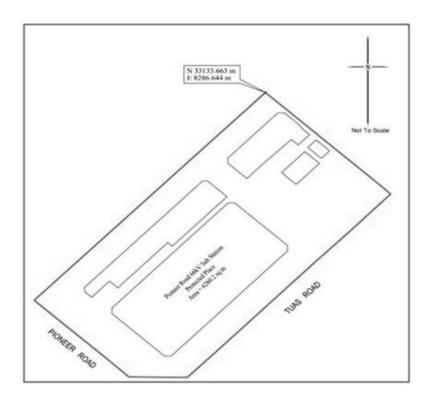
The boundaries of "Pioneer Road 66kV Sub Station" are more particularly delineated on the Survey Plan set out below.

First column

Second column

The Authority

Protected Place



First column

The Authority

Managing Director, SP Powergrid Ltd Second column

Protected Place

(16) Sakra II 66kV Sub Station.

All that area comprised in part of Lot 1128N - MK34, along Sakra Road occupied by "Sakra II 66kV Sub Station" containing an area of about 2571.4 square metres and bounded approximately as follows:

Commencing at the corner of the aforesaid "Sakra II 66kV Sub Station" which point is 26941.693 metres North and 13057.391 metres East of the Singapore Land Authority SVY 21 Datum, the boundaries run

First column

Second column

The Authority

Protected Place

along successive lines of co-ordinates approximately as follows:

Northing	Easting
26941.693	13057.391
26940.486	13059.927
26935.872	13070.983
26931.735	13080.860
26931.384	13081.003
26922.939	13100.410
26905.325	13092.751
26880.127	13081.734
26903.000	13029.401
26904.288	13026.742
26905.202	13024.312
26916.782	13034.129
26918.564	13035.822
26918.619	13035.873
26918.654	13035.835
26918.857	13036.040
26922.048	13039.182
26922.256	13039.385
26921.696	13039.966
26925.978	13044.157
26926.504	13043.620
26926.775	13043.885
26929.275	13046.328
26930.128	13045.468

First column

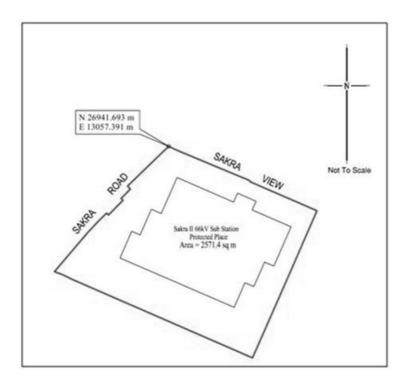
Second column

The Authority

Protected Place

to the point of commencement.

The boundaries of "Sakra II 66kV Sub Station" are more particularly delineated on the Survey Plan set out below.



First column

Second column

The Authority

Protected Place

Managing Director, SP Powergrid Ltd

(17) Soxal 66kV Sub Station.

All that area comprised in part of Lot 3939V - MK06, along Jalan Buroh occupied by "Soxal 66kV Sub Station" containing an area of about 302.0 square metres and bounded approximately as follows:

THE SCHEDULE — continued

First column

Second column

The Authority

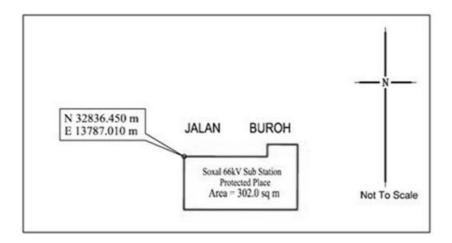
Protected Place

Commencing at the corner of the aforesaid "Soxal 66kV Sub Station" which point is 32836.450 metres North and 13787.010 metres East of the Singapore Land Authority SVY 21 Datum, the boundaries run along successive lines of co-ordinates approximately as follows:

Northing	Easting
32836.450	13787.010
32824.896	13786.991
32824.840	13811.554
32839.095	13811.609
32839.121	13805.071
32836.446	13805.037

to the point of commencement.

The boundaries of "Soxal 66kV Sub Station" are more particularly delineated on the Survey Plan set out below.



First column
The Authority

Managing Director, SP Powergrid Ltd Second column

Protected Place

(18) Tuas South Avenue 14 66kV Sub Station.

All that area comprised in part of Lot 4162K - MK07, along Tuas South Avenue 14 occupied by "Tuas South Avenue 14 66kV Sub Station" containing an area of about 4607.0 square metres and bounded approximately as follows:

Commencing at the corner of the aforesaid "Tuas South Avenue 14 66kV Sub Station" which point is 28613.264 metres North and 5388.493 metres East of the Singapore Land Authority SVY 21 Datum, the boundaries run along successive lines of co-ordinates approximately as follows:

Northing	Easting
28613.264	5388.493
28611.991	5401.078
28612.070	5401.087
28603.744	5479.460
28603.638	5479.449
28602.682	5488.363
28554.986	5483.275
28555.322	5479.963
28556.275	5480.069
28556.301	5479.755
28557.166	5471.861
28557.529	5468.811
28556.583	5468.697
28563.713	5402.238
28583.351	5386.313
28604.287	5388.372

First column

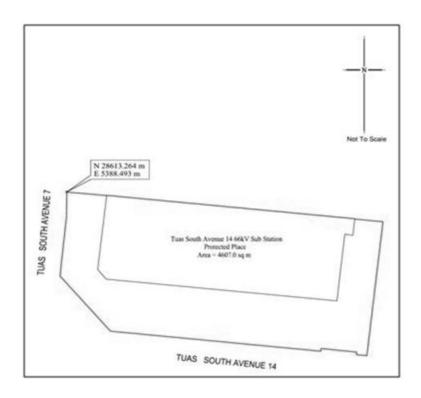
Second column

The Authority

Protected Place

to the point of commencement.

The boundaries of "Tuas South Avenue 14 66kV Sub Station" are more particularly delineated on the Survey Plan set out below.



First column

Second column

The Authority

Protected Place

Managing Director, SP Powergrid Ltd (19) Tuas South Avenue 3 66kV Sub Station.

All that area comprised in part of Lot 3108A - MK07, along Tuas South Avenue 3 occupied by "Tuas South Avenue 3 66kV Sub Station" containing an area of about 3979.9 square metres and bounded approximately as follows:

First column

Second column

The Authority

Protected Place

Commencing at the corner of the aforesaid "Tuas South Avenue 3 66kV Sub Station" which point is 32485.756 metres North and 4979.071 metres East of the Singapore Land Authority SVY 21 Datum, the boundaries run along successive lines of co-ordinates approximately as follows:

Northing	Easting
32485.756	4979.071
32485.709	4979.197
32467.812	5027.599
32395.732	5000.759
32413.795	4952.194
32485.629	4979.023

to the point of commencement.

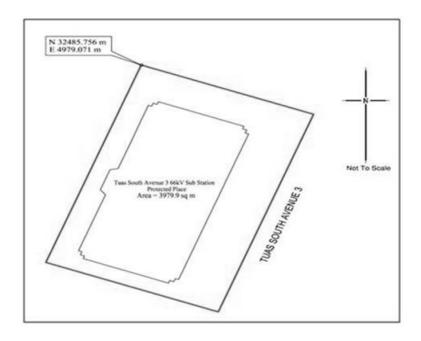
The boundaries of "Tuas South Avenue 3 66kV Sub Station" are more particularly delineated on the Survey Plan set out below.

First column

Second column

The Authority

Protected Place



First column

Second column

The Authority

Protected Place

Managing Director, SP Powergrid Ltd

(20) Tuas South Avenue 8 66kV Sub Station.

All that area comprised in part of Lot 3397K - MK07, along Tuas South Avenue 8 occupied by "Tuas South Avenue 8 66kV Sub Station" containing an area of about 3037.4 square metres and bounded approximately as follows:

Commencing at the corner of the aforesaid "Tuas South Avenue 8 66kV Sub Station" which point is 30895.354 metres North and 5704.793 metres East of the Singapore Land Authority SVY 21 Datum, the boundaries run along successive lines of co-ordinates approximately as follows:

Northing

Easting

THE SCHEDULE — continued

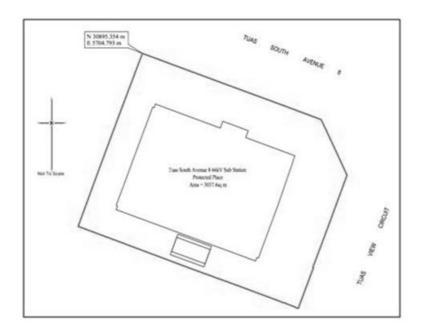
First column	Second column	
The Authority	Protected Place	
	30895.354	5704.793
	30890.442	5718.029
	30886.174	5729.560
	30881.925	5741.084
	30877.644	5752.603
	30869.452	5756.433
	30862.740	5759.510
	30849.605	5754.697
	30838.018	5750.368
	30837.970	5750.508
	30832.963	5748.664
	30827.367	5746.585
	30827.065	5746.467
	30827.447	5745.484
	30827.513	5745.510
	30833.048	5730.660
	30837.505	5718.376
	30843.780	5701.634
	30849.035	5687.612
	30863.318	5692.832
	30879.501	5698.815

to the point of commencement.

The boundaries of "Tuas South Avenue 8 66kV Sub Station" are more particularly delineated on the Survey Plan set out below.

First column Second column

The Authority Protected Place



Made this 26th day of April 2013.

TAN TEE HOW
Permanent Secretary,
Ministry of Home Affairs,
Singapore.

[MHA (PS) 12/2/02 TF 1; AG/LLRD/SL/256/2010/1 Vol. 4]