First published in the Government Gazette, Electronic Edition, on 20th May 2013 at 5:00 pm.

No. S 306

PROTECTED AREAS AND PROTECTED PLACES ACT (CHAPTER 256)

PROTECTED PLACES (NO. 5) ORDER 2013

ARRANGEMENT OF PARAGRAPHS

Paragraph

- 1. Citation and commencement
- 2. Premises declared to be protected places The Schedule

In exercise of the powers conferred by section 5(1) of the Protected Areas and Protected Places Act, the Minister for Home Affairs hereby makes the following Order:

Citation and commencement

1. This Order may be cited as the Protected Places (No. 5) Order 2013 and shall come into operation on 20th May 2013.

Premises declared to be protected places

2. The premises described in the second column of the Schedule are hereby declared to be protected places for the purposes of the Act, and no person shall be in those premises unless he is in possession of a pass-card or permit issued by the authority specified in the first column of the Schedule or has received the permission of an authorised officer on duty at the premises to enter the premises.

THE SCHEDULE

First column

Second column

The Authority

Protected Place

Managing Director, SP Powergrid Ltd (1) Banyan Drive 66kV Sub Station.

All that area comprised in part of Lot 1124P - MK34, along Banyan Drive occupied by "Banyan Drive 66kV Sub Station" containing an area of about 2603.4 square metres and bounded approximately as follows:

Commencing at the corner of the aforesaid "Banyan Drive 66kV Sub Station" which point is 27082.813 metres North and 10353.505 metres East of the Singapore Land Authority SVY 21 Datum, the boundaries run along successive lines of coordinates approximately as follows:

| Northing | Easting |
|-----------|-----------|
| 27082.813 | 10353.505 |
| 27116.706 | 10400.618 |
| 27080.357 | 10426.767 |
| 27046.338 | 10379.660 |

to the point of commencement.

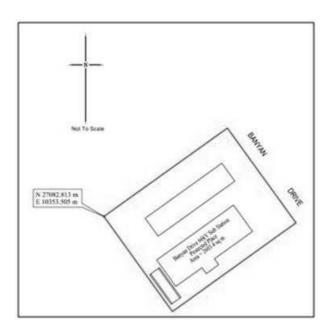
The boundaries of "Banyan Drive 66kV Sub Station" are more particularly delineated on the Survey Plan set out below.

First column

Second column

The Authority

Protected Place



First column
The Authority
Managing Director

Managing Director, SP Powergrid Ltd Second column

Protected Place

(2) Boon Lay Way 66kV Sub Station.

All that area comprised in part of Lot 6691A - MK05, along Boon Lay Way occupied by "Boon Lay Way 66kV Sub Station" containing an area of about 5289.6 square metres and bounded approximately as follows:

Commencing at the corner of the aforesaid "Boon Lay Way 66kV Sub Station" which point is 34767.191 metres North and 18620.918 metres East of the Singapore Land Authority SVY 21 Datum, the boundaries run along successive lines of coordinates approximately as follows:

Northing

Easting

34767.191

18620.918

THE SCHEDULE — continued

| First column | | Second column | ı |
|---------------|-----------|-----------------|-----------|
| The Authority | | Protected Place | : |
| | 34768.464 | | 18632.032 |
| | 34769.450 | | 18642.553 |
| | 34770.145 | | 18647.765 |
| | 34729.154 | | 18652.102 |
| | 34709.615 | | 18654.231 |
| | 34690.944 | | 18656.771 |
| | 34684.829 | | 18657.652 |
| | 34681.770 | | 18658.063 |
| | 34672.131 | | 18659.380 |
| | 34654.286 | | 18661.871 |
| | 34644.080 | | 18663.190 |
| | 34655.057 | | 18650.747 |
| | 34663.117 | | 18641.729 |
| | 34663.314 | | 18641.560 |
| | 34664.293 | | 18640.434 |
| | 34664.478 | | 18640.234 |
| | 34667.638 | | 18636.487 |
| | 34672.550 | | 18631.169 |
| | 34673.037 | | 18630.607 |
| | 34676.931 | | 18626.181 |
| | 34677.377 | | 18625.613 |
| | 34680.838 | | 18621.702 |
| | 34712.461 | | 18585.597 |
| | 34720.175 | | 18579.096 |
| | 34738.083 | | 18595.420 |
| | 34740.426 | | 18597.250 |
| | 34742.780 | | 18599.251 |

First column

Second column

The Authority

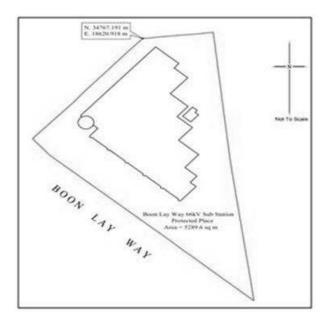
Protected Place

34760.438

18614.810

to the point of commencement.

The boundaries of "Boon Lay Way 66kV Sub Station" are more particularly delineated on the Survey Plan set out below.



First column

The Authority

Managing Director, SP Powergrid Ltd Second column

Protected Place

(3) Gul Channel 66kV Sub Station.

All that area comprised in part of Lot 778L - MK07, along Gul Road occupied by "Gul Channel 66kV Sub Station" containing an area of about 5001.3 square metres and bounded approximately as follows:

Commencing at the corner of the aforesaid "Gul Channel 66kV Sub Station" which point is 32154.761 metres North and 9326.705 metres East of the

First column

Second column

The Authority

Protected Place

Singapore Land Authority SVY 21 Datum, the boundaries run along successive lines of coordinates approximately as follows:

| Northing | Easting |
|-----------|----------|
| 32154.761 | 9326.705 |
| 32154.781 | 9326.912 |
| 32161.468 | 9380.918 |
| 32141.572 | 9383.463 |
| 32129.464 | 9385.070 |
| 32110.654 | 9387.503 |
| 32092.589 | 9389.900 |
| 32082.922 | 9391.124 |
| 32073.485 | 9392.311 |
| 32071.085 | 9392.371 |
| 32070.968 | 9392.372 |
| 32064.147 | 9337.980 |
| 32078.026 | 9336.330 |
| 32084.132 | 9335.573 |
| 32110.790 | 9332.227 |
| 32133.633 | 9329.402 |
| 32147.047 | 9327.739 |
| 32153.150 | 9326.964 |
| 32154.583 | 9326.734 |

to the point of commencement.

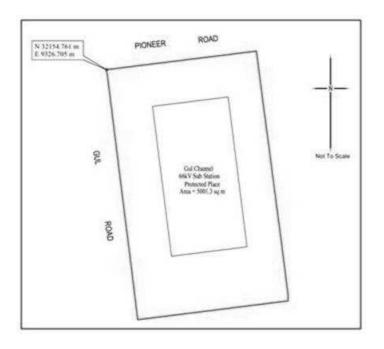
The boundaries of "Gul Channel 66kV Sub Station" are more particularly delineated on the Survey Plan set out below.

First column

Second column

The Authority

Protected Place



First column

The Authority

Managing Director, SP Powergrid Ltd Second column

Protected Place

(4) International Road 66kV Sub Station.

All that area comprised in part of Lot 824C - MK06, along Kian Teck Avenue occupied by "International Road 66kV Sub Station" containing an area of about 2875.2 square metres and bounded approximately as follows:

Commencing at the corner of the aforesaid "International Road 66kV Sub Station" which point is 34520.019 metres North and 12448.725 metres East of the Singapore Land Authority SVY 21 Datum, the boundaries run along successive lines of coordinates approximately as follows:

Northing

Easting

THE SCHEDULE — continued

8

| First column | Second column | |
|---------------|-----------------|-----------|
| The Authority | Protected Place | |
| | 34520.019 | 12448.725 |
| | 34507.812 | 12448.378 |
| | 34506.942 | 12448.080 |
| | 34501.980 | 12448.048 |
| | 34501.112 | 12449.282 |
| | 34481.987 | 12449.020 |
| | 34481.120 | 12447.861 |
| | 34476.196 | 12447.823 |
| | 34472.704 | 12448.070 |
| | 34472.842 | 12509.352 |
| | 34519.963 | 12509.473 |
| | 34520.170 | 12452.378 |

to the point of commencement.

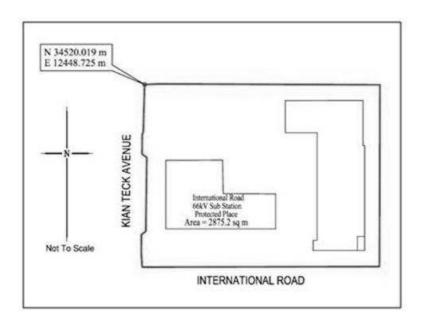
The boundaries of "International Road 66kV Sub Station" are more particularly delineated on the Survey Plan set out below.

First column

Second column

The Authority

Protected Place



First column

The Authority

Managing Director, SP Powergrid Ltd Second column

Protected Place

(5) Jurong Harbour 66kV Sub Station.

All that area comprised in part of Lot 482N - MK06, along Jalan Buroh occupied by "Jurong Harbour 66kV Sub Station" containing an area of about 3033.1 square metres and bounded approximately as follows:

Commencing at the corner of the aforesaid "Jurong Harbour 66kV Sub Station" which point is 32149.397 metres North and 9561.610 metres East of the Singapore Land Authority SVY 21 Datum, the boundaries run along successive lines of co-ordinates approximately as follows:

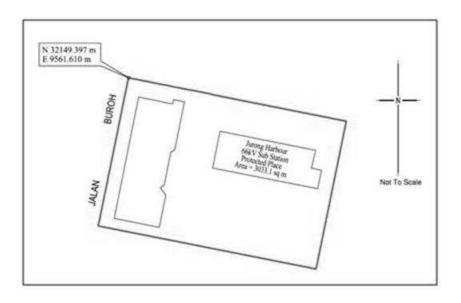
| Northing | Easting | |
|-----------|----------|--|
| 32149.397 | 9561.610 | |

THE SCHEDULE — continued

| First column | Second column | | |
|---------------|---------------|-----------------|--|
| The Authority | Protecte | Protected Place | |
| | 32147.313 | 9561.133 | |
| | 32132.063 | 9558.066 | |
| | 32104.825 | 9552.491 | |
| | 32091.847 | 9617.963 | |
| | 32136.321 | 9627.045 | |
| | 32144.370 | 9586.643 | |
| | 32144.528 | 9586.368 | |
| | 32145.739 | 9580.289 | |
| | 32145.692 | 9580.166 | |

to the point of commencement.

The boundaries of "Jurong Harbour 66kV Sub Station" are more particularly delineated on the Survey Plan set out below.



First column

Second column

The Authority

Protected Place

Managing Director, SP Powergrid Ltd (6) New Mobil 66kV Sub Station.

All that area comprised in part of Lot 1292N - MK6, along Pioneer Road occupied by "New Mobil 66kV Sub Station" containing an area of about 1774.3 square metres and bounded approximately as follows:

Commencing at the corner of the aforesaid "New Mobil 66kV Sub Station" which point is 32669.787 metres North and 11469.168 metres East of the Singapore Land Authority SVY 21 Datum, the boundaries run along successive lines of co-ordinates approximately as follows:

| Northing | Easting |
|-----------|-----------|
| 32669.787 | 11469.168 |
| 32670.143 | 11469.625 |
| 32670.171 | 11469.660 |
| 32673.391 | 11477.185 |
| 32673.346 | 11477.394 |
| 32678.646 | 11487.078 |
| 32678.341 | 11487.189 |
| 32674.206 | 11488.899 |
| 32673.194 | 11489.094 |
| 32672.360 | 11489.023 |
| 32671.373 | 11525.460 |
| 32643.395 | 11525.125 |
| 32640.804 | 11525.055 |
| 32640.816 | 11511.782 |
| 32640.794 | 11495.624 |
| 32640.869 | 11476.025 |
| 32640.840 | 11470.250 |

First column

Second column

The Authority

Protected Place

32654.045

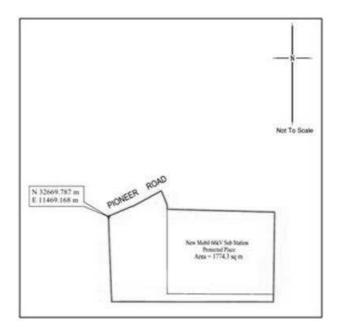
11469.709

32669.136

11469.190

to the point of commencement.

The boundaries of "New Mobil 66kV Sub Station" are more particularly delineated on the Survey Plan set out below.



- (7) [Deleted by S 97/2023 wef 24/02/2023]
- (8) [Deleted by S 98/2023 wef 24/02/2023]
- (9) [Deleted by S 98/2023 wef 24/02/2023]
- (10) [Deleted by S 97/2023 wef 24/02/2023]

First column

Second column

The Authority

Protected Place

Managing Director, SP Powergrid Ltd

(11) Pulau Sakra 66kV Sub Station.

All that area comprised in part of Lot 0856N - MK34, along Sakra Road occupied by "Pulau Sakra 66kV Sub Station" containing an area of about 3912.9 square metres and bounded approximately as follows:

Commencing at the corner of the aforesaid "Pulau Sakra 66kV Sub Station" which point is 27368.338 metres North and 13500.356 metres East of the Singapore Land Authority SVY 21 Datum, the boundaries run along successive lines of co-ordinates approximately as follows:

| Northing | Easting |
|-----------|-----------|
| 27368.338 | 13500.356 |
| 27341.119 | 13541.153 |
| 27340.331 | 13542.363 |
| 27337.293 | 13546.785 |
| 27316.675 | 13525.472 |
| 27283.145 | 13490.648 |
| 27303.134 | 13471.470 |
| 27320.555 | 13454.752 |
| 27322.321 | 13453.111 |
| 27324.720 | 13455.542 |
| 27324.153 | 13456.076 |
| 27328.477 | 13460.553 |
| 27332.218 | 13464.383 |
| 27332.792 | 13463.849 |

to the point of commencement.

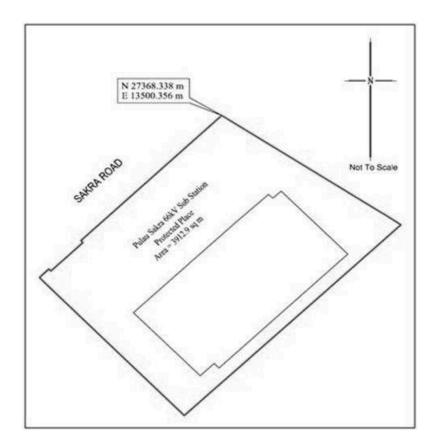
First column

Second column

The Authority

Protected Place

The boundaries of "Pulau Sakra 66kV Sub Station" are more particularly delineated on the Survey Plan set out below.



First column

Second column

The Authority

Protected Place

Managing Director, SP Powergrid Ltd (12) Pulau Seraya I 66kV Sub Station.

All that area comprised in part of Lot 00715P - MK34, within the Pulau Seraya Power Station premises occupied by "Pulau Seraya I 66kV Sub

First column

Second column

The Authority

Protected Place

Station" containing an area of about 4237.5 square metres and bounded approximately as follows:

Commencing at the corner of the aforesaid "Pulau Seraya I 66kV Sub Station" which point is 29418.667 metres North and 16191.749 metres East of the Singapore Land Authority SVY 21 Datum, the boundaries run along successive lines of coordinates approximately as follows:

| Northing | Easting |
|-----------|-----------|
| 29418.667 | 16191.749 |
| 29397.695 | 16213.404 |
| 29396.556 | 16212.306 |
| 29395.498 | 16213.403 |
| 29367.700 | 16242.175 |
| 29366.820 | 16243.064 |
| 29356.586 | 16253.682 |
| 29348.835 | 16246.180 |
| 29345.173 | 16249.977 |
| 29324.012 | 16229.562 |
| 29326.648 | 16226.735 |
| 29325.598 | 16225.748 |
| 29331.155 | 16220.002 |
| 29332.198 | 16221.037 |
| 29335.884 | 16217.263 |
| 29336.659 | 16216.461 |
| 29329.608 | 16209.648 |
| 29343.706 | 16195.061 |
| 29345.027 | 16196.316 |
| 29345.857 | 16195.443 |
| | |

THE SCHEDULE — continued

16

| First column | Second column | |
|---------------|-----------------|-----------|
| The Authority | Protected Place | |
| | 29347.725 | 16193.477 |
| | 29353.095 | 16198.718 |
| | 29355.874 | 16195.851 |
| | 29358.044 | 16197.949 |
| | 29359.746 | 16196.188 |
| | 29364.564 | 16191.201 |
| | 29363.648 | 16190.316 |
| | 29355.727 | 16182.664 |
| | 29368.273 | 16169.734 |
| | 29379.555 | 16158.139 |
| | 29387.358 | 16165.662 |
| | 29388.418 | 16166.518 |
| | 29390.797 | 16168.811 |
| | 29391.821 | 16167.730 |
| | 29401.838 | 16177.402 |
| | 29402.892 | 16176.294 |
| | 29407.943 | 16181.122 |
| | 29405.801 | 16183.257 |
| | 29407.820 | 16185.266 |
| | 29409.841 | 16183.200 |

to the point of commencement.

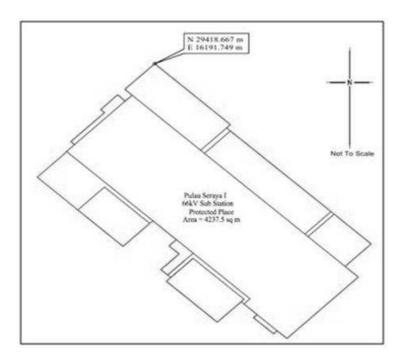
The boundaries of "Pulau Seraya I 66kV Sub Station" are more particularly delineated on the Survey Plan set out below.

First column

Second column

The Authority

Protected Place



First column

The Authority

Managing Director, SP Powergrid Ltd Second column

Protected Place

(13) Pulau Seraya II 66kV Sub Station.

All that area comprised in part of Lot 0365K - MK34, within the Pulau Seraya Power Station premises occupied by "Pulau Seraya II 66kV Sub Station" containing an area of about 6508.0 square metres and bounded approximately as follows:

Commencing at the corner of the aforesaid "Pulau Seraya II 66kV Sub Station" which point is 29006.277 metres North and 16052.636 metres East of the Singapore Land Authority SVY 21 Datum, the boundaries run along successive lines of co-ordinates approximately as follows:

THE SCHEDULE — continued

18

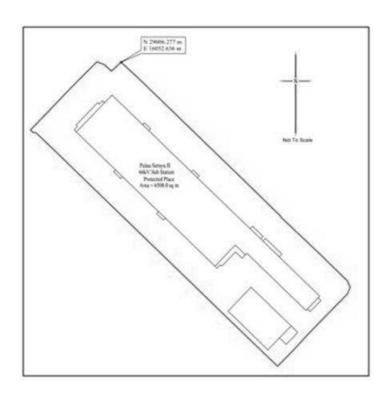
| | THE SCHEDULE | commuca |
|---------------|--------------|-----------------|
| First column | | Second column |
| The Authority | | Protected Place |
| | Northing | Easting |
| | 29006.277 | 16052.636 |
| | 29002.525 | 16048.583 |
| | 29005.247 | 16045.660 |
| | 29006.405 | 16042.500 |
| | 28995.771 | 16031.904 |
| | 28978.000 | 16014.808 |
| | 28976.895 | 16015.858 |
| | 28976.989 | 16016.934 |
| | 28973.140 | 16020.983 |
| | 28968.693 | 16025.617 |
| | 28952.913 | 16041.892 |
| | 28925.815 | 16069.969 |
| | 28913.317 | 16082.914 |
| | 28901.081 | 16095.525 |
| | 28892.176 | 16104.792 |
| | 28879.496 | 16117.970 |
| | 28886.395 | 16124.769 |
| | 28890.980 | 16128.922 |
| | 28896.477 | 16134.170 |
| | 28909.785 | 16147.265 |
| | 28912.477 | 16148.262 |
| | 28915.112 | 16147.149 |
| | 28925.553 | 16136.418 |
| | 28937.916 | 16123.340 |
| | 28941.586 | 16119.394 |
| | 28942.167 | 16119.146 |
| | | |

THE SCHEDULE — continued

| First column | Second column | | |
|---------------|---------------|-----------------|--|
| The Authority | Protecte | Protected Place | |
| | 28952.436 | 16108.654 | |
| | 28967.227 | 16093.346 | |
| | 28981.591 | 16078.469 | |
| | 28994.062 | 16065.579 | |
| | 29000.304 | 16059.116 | |
| | 29000.659 | 16058.636 | |

to the point of commencement.

The boundaries of "Pulau Seraya II 66kV Sub Station" are more particularly delineated on the Survey Plan set out below.



(14) [Deleted by S 98/2023 wef 24/02/2023]

First column

Second column

The Authority

Protected Place

Managing Director, SP Powergrid Ltd

(15) Pioneer Road 66kV Sub Station.

All that area comprised in part of Lot 01347X - MK07, along Pioneer Road occupied by "Pioneer Road 66kV Sub Station" containing an area of about 6260.2 square metres and bounded approximately as follows:

Commencing at the corner of the aforesaid "Pioneer Road 66kV Sub Station" which point is 33133.663 metres North and 8286.644 metres East of the Singapore Land Authority SVY 21 Datum, the boundaries run along successive lines of co-ordinates approximately as follows:

| Northing | Easting |
|-----------|----------|
| 33133.663 | 8286.644 |
| 33100.341 | 8321.852 |
| 33094.346 | 8328.068 |
| 33080.710 | 8315.323 |
| 33072.460 | 8307.412 |
| 33068.038 | 8303.126 |
| 33045.189 | 8281.639 |
| 33032.221 | 8269.385 |
| 33023.265 | 8260.794 |
| 33023.491 | 8241.477 |
| 33030.096 | 8234.710 |
| 33053.134 | 8210.203 |
| 33069.856 | 8226.062 |

to the point of commencement.

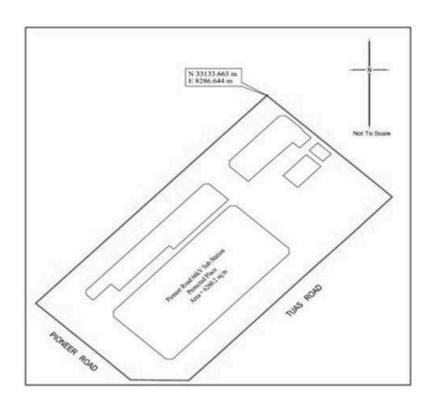
The boundaries of "Pioneer Road 66kV Sub Station" are more particularly delineated on the Survey Plan set out below.

First column

Second column

The Authority

Protected Place



(16) [Deleted by S 98/2023 wef 24/02/2023]

First column

The Authority

Managing Director, SP Powergrid Ltd Second column

Protected Place

(17) Soxal 66kV Sub Station.

All that area comprised in part of Lot 3939V - MK06, along Jalan Buroh occupied by "Soxal 66kV Sub Station" containing an area of about 302.0 square metres and bounded approximately as follows:

Commencing at the corner of the aforesaid "Soxal 66kV Sub Station" which point is 32836.450 metres North and 13787.010 metres East of the Singapore

THE SCHEDULE — continued

22

First column

Second column

The Authority

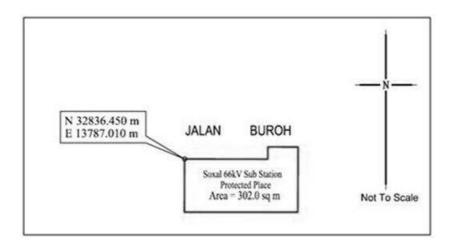
Protected Place

Land Authority SVY 21 Datum, the boundaries run along successive lines of co-ordinates approximately as follows:

| Northing | Easting |
|-----------|-----------|
| 32836.450 | 13787.010 |
| 32824.896 | 13786.991 |
| 32824.840 | 13811.554 |
| 32839.095 | 13811.609 |
| 32839.121 | 13805.071 |
| 32836.446 | 13805.037 |

to the point of commencement.

The boundaries of "Soxal 66kV Sub Station" are more particularly delineated on the Survey Plan set out below.



First column

Second column

The Authority

Protected Place

Managing Director, SP Powergrid Ltd (18) Tuas South Avenue 14 66kV Sub Station.

First column

Second column

The Authority

Protected Place

All that area comprised in part of Lot 4162K - MK07, along Tuas South Avenue 14 occupied by "Tuas South Avenue 14 66kV Sub Station" containing an area of about 4607.0 square metres and bounded approximately as follows:

Commencing at the corner of the aforesaid "Tuas South Avenue 14 66kV Sub Station" which point is 28613.264 metres North and 5388.493 metres East of the Singapore Land Authority SVY 21 Datum, the boundaries run along successive lines of co-ordinates approximately as follows:

| Easting |
|----------|
| 5388.493 |
| 5401.078 |
| 5401.087 |
| 5479.460 |
| 5479.449 |
| 5488.363 |
| 5483.275 |
| 5479.963 |
| 5480.069 |
| 5479.755 |
| 5471.861 |
| 5468.811 |
| 5468.697 |
| 5402.238 |
| 5386.313 |
| 5388.372 |
| |

to the point of commencement.

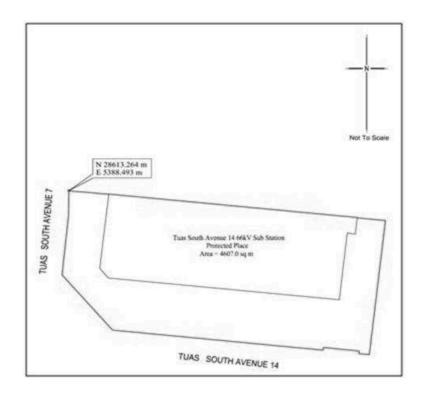
First column

Second column

The Authority

Protected Place

The boundaries of "Tuas South Avenue 14 66kV Sub Station" are more particularly delineated on the Survey Plan set out below.



First column

Second column

The Authority

Protected Place

Managing Director, SP Powergrid Ltd (19) Tuas South Avenue 3 66kV Sub Station.

All that area comprised in part of Lot 3108A - MK07, along Tuas South Avenue 3 occupied by "Tuas South Avenue 3 66kV Sub Station" containing an area of about 3979.9 square metres and bounded approximately as follows:

First column

Second column

The Authority

Protected Place

Commencing at the corner of the aforesaid "Tuas South Avenue 3 66kV Sub Station" which point is 32485.756 metres North and 4979.071 metres East of the Singapore Land Authority SVY 21 Datum, the boundaries run along successive lines of co-ordinates approximately as follows:

| Northing | Easting |
|-----------|----------|
| 32485.756 | 4979.071 |
| 32485.709 | 4979.197 |
| 32467.812 | 5027.599 |
| 32395.732 | 5000.759 |
| 32413.795 | 4952.194 |
| 32485.629 | 4979.023 |

to the point of commencement.

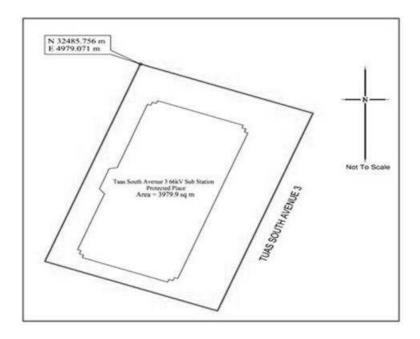
The boundaries of "Tuas South Avenue 3 66kV Sub Station" are more particularly delineated on the Survey Plan set out below.

First column

Second column

The Authority

Protected Place



First column

Second column

The Authority

Protected Place

Managing Director, SP Powergrid Ltd (20) Tuas South Avenue 8 66kV Sub Station.

All that area comprised in part of Lot 3397K - MK07, along Tuas South Avenue 8 occupied by "Tuas South Avenue 8 66kV Sub Station" containing an area of about 3037.4 square metres and bounded approximately as follows:

Commencing at the corner of the aforesaid "Tuas South Avenue 8 66kV Sub Station" which point is 30895.354 metres North and 5704.793 metres East of the Singapore Land Authority SVY 21 Datum, the boundaries run along successive lines of co-ordinates approximately as follows:

Northing

Easting

THE SCHEDULE — continued

| First column | Second column | |
|---------------|-----------------|----------|
| The Authority | Protected Place | |
| | 30895.354 | 5704.793 |
| | 30890.442 | 5718.029 |
| | 30886.174 | 5729.560 |
| | 30881.925 | 5741.084 |
| | 30877.644 | 5752.603 |
| | 30869.452 | 5756.433 |
| | 30862.740 | 5759.510 |
| | 30849.605 | 5754.697 |
| | 30838.018 | 5750.368 |
| | 30837.970 | 5750.508 |
| | 30832.963 | 5748.664 |
| | 30827.367 | 5746.585 |
| | 30827.065 | 5746.467 |
| | 30827.447 | 5745.484 |
| | 30827.513 | 5745.510 |
| | 30833.048 | 5730.660 |
| | 30837.505 | 5718.376 |
| | 30843.780 | 5701.634 |
| | 30849.035 | 5687.612 |
| | 30863.318 | 5692.832 |
| | 30879.501 | 5698.815 |

to the point of commencement.

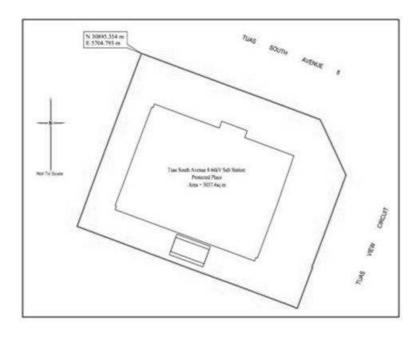
The boundaries of "Tuas South Avenue 8 66kV Sub Station" are more particularly delineated on the Survey Plan set out below.

First column

Second column

The Authority

Protected Place



Made this 26th day of April 2013.

TAN TEE HOW

Permanent Secretary,

Ministry of Home Affairs,

Singapore.

[MHA (PS) 12/2/02 TF 1; AG/LLRD/SL/256/2010/1 Vol. 4]