First published in the Government Gazette, Electronic Edition, on 20th May 2013 at 5:00 pm.

No. S 309

PROTECTED AREAS AND PROTECTED PLACES ACT (CHAPTER 256)

PROTECTED PLACES (NO. 8) ORDER 2013

ARRANGEMENT OF PARAGRAPHS

Paragraph

- 1. Citation and commencement
- 2. Premises declared to be protected places The Schedule

In exercise of the powers conferred by section 5(1) of the Protected Areas and Protected Places Act, the Minister for Home Affairs hereby makes the following Order:

Citation and commencement

1. This Order may be cited as the Protected Places (No. 8) Order 2013 and shall come into operation on 20th May 2013.

Premises declared to be protected places

2. The premises described in the second column of the Schedule are hereby declared to be protected places for the purposes of the Act, and no person shall be in those premises unless he is in possession of a pass-card or permit issued by the authority specified in the first column of the Schedule or has received the permission of an authorised officer on duty at the premises to enter the premises.

THE SCHEDULE

First column

The Authority

Protected Place

Managing Director, SP Powergrid Ltd

(1) Bt Batok 66kV Sub Station.

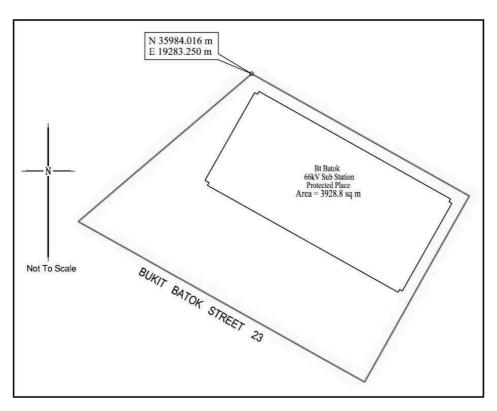
All that area comprised in part of Lot 6661K - MK5, along Bukit Batok Street 23 occupied by "Bt Batok 66kV Sub Station" containing an area of about 3928.8 square metres and bounded approximately as follows:

Commencing at the corner of the aforesaid "Bt Batok 66kV Sub Station" which point is 35984.016 metres North and 19283.250 metres East of the Singapore Land Authority SVY 21 Datum, the boundaries run along successive lines of co-ordinates approximately as follows:

Northing	Easting
35984.016	19283.250
35983.923	19283.416
35975.331	19298.700
35964.246	19318.373
35953.274	19337.916
35953.160	19338.120
35952.976	19338.016
35934.008	19327.300
35910.228	19314.012
35906.266	19311.784
35906.141	19311.713
35906.200	19311.608
35909.758	19305.314
35909.825	19305.200
35912.889	19299.680
35912.969	19299.542
35920.501	19286.144
35929.258	19270.578
35929.316	19270.460

THE SCHEDULE — continued	
35932.419	19264.922
35932.465	19264.818
35938.402	19254.319
35946.645	19239.609
35946.877	19239.789
35959.708	19254.766
35974.266	19271.844
35983.869	19283.078

The boundaries of "Bt Batok 66kV Sub Station" are more particularly delineated on the Survey Plan set out below.



First column

Second column

The Authority

Protected Place

Managing Director, SP Powergrid Ltd

(2) CCK New Town 66kV Sub Station.

All that area comprised in part of Lot 1936W - MK11, along Choa Chu Kang Street 51 occupied by "CCK New Town 66kV Sub Station" containing an area of about 4309.5 square metres and bounded approximately as follows:

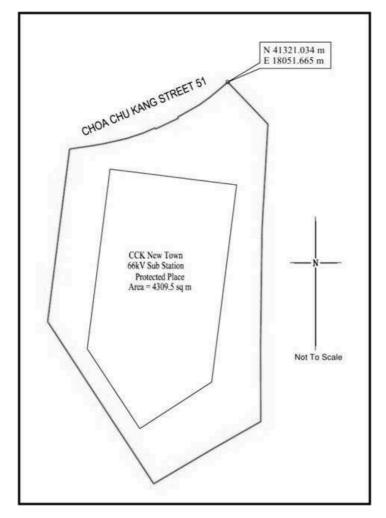
Commencing at the corner of the aforesaid "CCK New Town 66kV Sub Station" which point is 41321.034 metres North and 18051.665 metres East of the Singapore Land Authority SVY 21 Datum, the boundaries run along successive lines of co-ordinates approximately as follows:

	•
Northing	Easting
41321.034	18051.665
41316.339	18056.177
41310.068	18062.148
41282.869	18060.617
41251.954	18060.210
41232.421	18060.269
41225.404	18047.911
41216.195	18032.357
41223.008	18027.927
41231.852	18022.139
41258.533	18004.700
41279.659	18007.362
41303.567	18010.429
41304.468	18016.446
41305.002	18019.441
41306.303	18025.254
41307.716	18029.557
41309.073	18032.684

THE SCHEDULE — continued		
41308.793	18032.847	
41311.581	18038.751	
41311.928	18038.695	
41315.035	18044.172	
41317.098	18047.006	
41319.716	18050.163	

The boundaries of "CCK New Town 66kV Sub Station" are more particularly delineated on the Survey Plan set out below.

THE SCHEDULE — continued



First column

The Authority

Managing Director, SP Powergrid Ltd Second column

Protected Place

(3) Jurong East 66kV Sub Station.

All that area comprised in part of Lot 8306N - MK5, along Jurong East Street 24 occupied by "Jurong East 66kV Sub Station" containing an area of about 4008.8 square metres and bounded approximately as follows:

Commencing at the corner of the aforesaid "Jurong East 66kV Sub Station" which point is

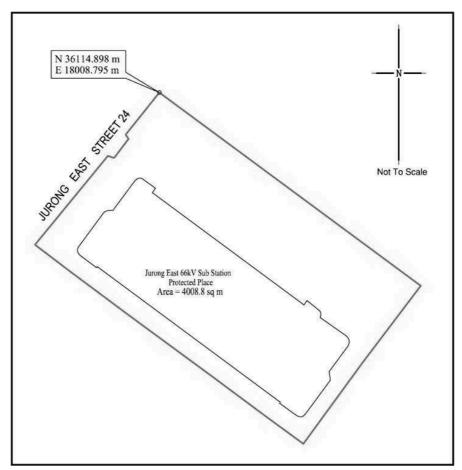
36114.898 metres North and 18008.795 metres East of the Singapore Land Authority SVY 21 Datum, the boundaries run along successive lines of co-ordinates approximately as follows:

Northing	Easting
36114.898	18008.795
36066.901	18073.620
36066.780	18073.834
36047.657	18059.393
36027.385	18044.617
36034.285	18035.148
36044.968	18020.845
36058.890	18001.895
36070.318	17986.601
36076.964	17977.841
36099.110	17995.974
36098.593	17997.523
36103.347	18001.109
36104.407	18000.384
36104.605	18000.542

to the point of commencement.

The boundaries of "Jurong East 66kV Sub Station" are more particularly delineated on the Survey Plan set out below.

THE SCHEDULE — continued



First column

The Authority

Managing Director, SP Powergrid Ltd Second column

Protected Place

(4) Mandai Main 66kV Sub Station.

All that area comprised in part of Lot 234M - MK11, along Woodlands Road occupied by "Mandai Main 66kV Sub Station" containing an area of about 4225.4 square metres and bounded approximately as follows:

Commencing at the corner of the aforesaid "Mandai Main 66kV Sub Station" which point is 42986.514 metres North and 19345.297 metres East of the Singapore Land Authority SVY 21 Datum, the boundaries run along

successive lines of co-ordinates approximately as follows:

Easting
19345.297
19369.576
19381.729
19381.884
19382.475
19382.491
19385.035
19386.528
19387.976
19389.260
19393.929
19394.586
19393.874
19381.666
19374.251
19348.692
19346.840
19352.237
19349.516
19347.627
19345.297

to the point of commencement.

The boundaries of "Mandai Main 66kV Sub Station" are more particularly delineated on the Survey Plan set out below.

N 42986.514 m
E 19345.297 m

WOODLANDS

Not To Scale

Mandai Main
66kV Sub Station
Protected Place
Area = 4225.4 sq m

(5) [Deleted by S 97/2023 wef 24/02/2023]

First column

The Authority

Managing Director, SP Powergrid Ltd Second column

Protected Place

(6) North Coast Crescent 66kV Sub Station.

All that area comprised in part of Lot 5899C - MK13, along North Coast Crescent occupied by "North Coast Crescent 66kV Sub Station" containing an area of about 5142.2 square metres and bounded approximately as follows:

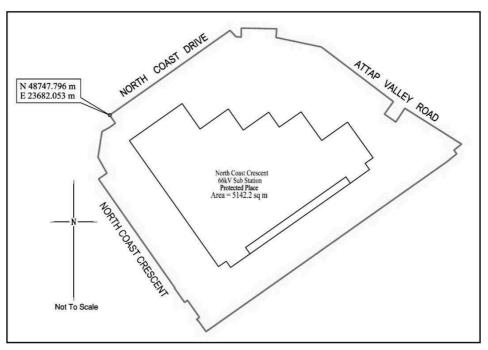
Commencing at the corner of the aforesaid "North Coast Crescent 66kV Sub Station" which point is 48747.796 metres North and 23682.053 metres

East of the Singapore Land Authority SVY 21 Datum, the boundaries run along successive lines of co-ordinates approximately as follows:

Northing	Easting
48747.796	23682.053
48759.469	23698.650
48772.279	23716.808
48770.474	23718.544
48770.349	23720.017
48772.967	23720.053
48772.751	23730.333
48770.248	23730.107
48767.491	23743.206
48751.715	23764.027
48748.081	23761.443
48745.775	23764.735
48749.774	23767.349
48739.420	23783.749
48737.666	23781.549
48736.603	23782.326
48734.276	23779.475
48719.815	23758.995
48701.465	23733.000
48685.169	23709.904
48688.535	23707.450
48688.568	23707.426
48688.485	23707.311
48688.695	23707.163
48689.282	23707.982

THE SCHEDULE — continued	
48694.188	23704.540
48693.600	23703.697
48697.690	23700.788
48697.767	23700.898
48697.942	23700.776
48715.362	23688.587
48729.309	23678.817
48730.978	23681.217
48735.585	23678.656
48743.031	23679.811
48744.215	23681.978
48745.457	23683.658

The boundaries of "North Coast Crescent 66kV Sub Station" are more particularly delineated on the Survey Plan set out below.



First column
The Authority
Managing Director,

SP Powergrid Ltd

Second column
Protected Place

(7) NTU 66kV Sub Station.

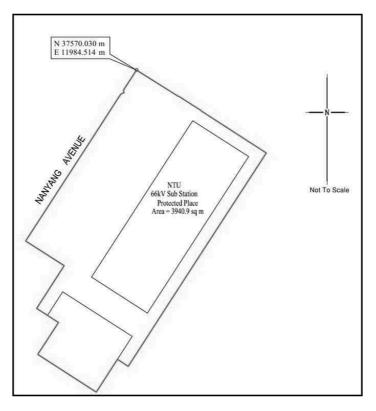
All that area comprised in part of Lot 1286N - MK09, along Nanyang Avenue occupied by "NTU 66kV Sub Station" containing an area of about 3940.9 square metres and bounded approximately as follows:

Commencing at the corner of the aforesaid "NTU 66kV Sub Station" which point is 37570.030 metres North and 11984.514 metres East of the Singapore Land Authority SVY 21 Datum, the boundaries run along successive lines of co-ordinates approximately as follows:

Northing	Easting
37570.030	11984.514
37563.655	11980.388
37562.905	11980.638

THE SCHEDULE — continued	
37562.473	11979.607
37561.732	11979.128
37552.480	11973.166
37529.828	11958.519
37516.023	11949.618
37508.245	11961.745
37494.726	11953.065
37492.563	11956.470
37492.557	11956.480
37492.547	11956.473
37490.278	11959.961
37480.210	11953.409
37468.288	11971.865
37478.652	11978.524
37478.636	11978.548
37476.423	11981.917
37493.974	11993.179
37508.945	12002.876
37526.817	12014.400
37543.840	12025.413
37557.144	12004.890
37557.215	12004.935
37557.317	12004.776
37561.756	11997.813
37561.686	11997.769
37561.729	11997.701

The boundaries of "NTU 66kV Sub Station" are more particularly delineated on the Survey Plan set out below.



(8) [Deleted by S 98/2023 wef 24/02/2023]

First column

The Authority

Managing Director, SP Powergrid Ltd Second column

Protected Place

(9) Woodlands Link 66kV Sub Station.

All that area comprised in part of Lot 4760N - MK13, along Woodlands Link occupied by "Woodlands Link 66kV Sub Station" containing an area of about 3244.8 square metres and bounded approximately as follows:

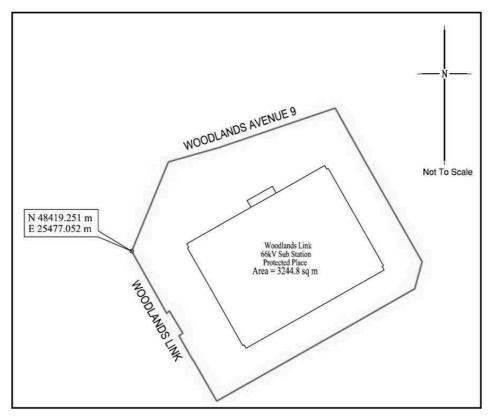
Commencing at the corner of the aforesaid "Woodlands Link 66kV Sub Station" which point is 48419.251 metres North and 25477.052 metres East of the Singapore Land Authority SVY 21 Datum, the boundaries run along successive lines of co-ordinates approximately as follows:

Northing	Easting
48419.251	25477.052
48403.637	25485.870
48404.296	25486.498
48404.034	25486.649
48398.609	25489.879
48398.048	25488.887
48391.857	25492.417
48391.910	25492.509
48391.863	25492.536
48381.661	25498.365
48391.923	25516.527
48400.822	25532.219
48409.824	25548.001
48416.568	25549.856
48429.008	25542.765
48441.995	25535.395
48455.106	25528.057
48450.007	25513.052
48445.240	25499.098
48441.606	25486.248

to the point of commencement.

The boundaries of "Woodlands Link 66kV Sub Station" are more particularly delineated on the Survey Plan set out below.

THE SCHEDULE — continued



First column

The Authority

Managing Director, SP Powergrid Ltd Second column

Protected Place

(10) Woodlands Wafer 66kV Sub Station.

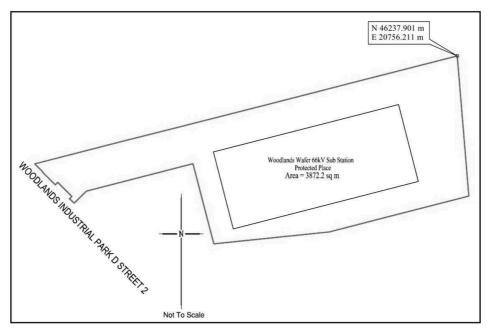
All that area comprised in part of Lot 3707N - MK13, along Woodlands Industrial Park D Street 2 occupied by "Woodlands Wafer 66kV Sub Station" containing an area of about 3872.2 square metres and bounded approximately as follows:

Commencing at the corner of the aforesaid "Woodlands Wafer 66kV Sub Station" which point is 46237.901 metres North and 20756.211 metres East of the Singapore Land Authority SVY 21 Datum, the boundaries run along successive lines of co-ordinates approximately as follows:

THE	SCHEDULE —	- continued
THE	SCHEDULE —	- continued

Northing	Easting
46237.901	20756.211
46229.666	20724.006
46223.432	20699.732
46216.972	20674.418
46216.930	20674.358
46211.751	20653.757
46205.194	20628.287
46202.678	20630.815
46202.598	20630.735
46198.828	20634.523
46199.566	20635.271
46195.304	20639.554
46194.599	20638.782
46194.404	20639.068
46193.282	20640.235
46196.916	20643.945
46205.243	20676.184
46180.917	20682.513
46184.568	20717.530
46189.052	20734.940
46195.408	20759.703
46213.255	20758.255

The boundaries of "Woodlands Wafer 66kV Sub Station" are more particularly delineated on the Survey Plan set out below.



First column

The Authority

Managing Director, SP Powergrid Ltd Second column

Protected Place

(11) Yishun 66kV Sub Station.

All that area comprised in part of Lot 2650V - MK19, along Yishun Avenue 7 occupied by "Yishun 66kV Sub Station" containing an area of about 4387.1 square metres and bounded approximately as follows:

Commencing at the corner of the aforesaid "Yishun 66kV Sub Station" which point is 46888.623 metres North and 28269.498 metres East of the Singapore Land Authority SVY 21 Datum, the boundaries run along successive lines of co-ordinates approximately as follows:

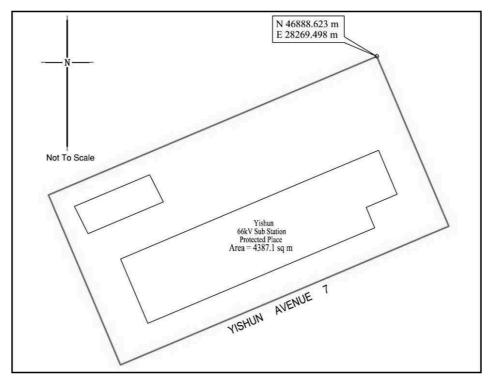
Northing	Easting
46888.623	28269.498
46888.546	28269.531
46875.618	28275.031

20

THE SCHEDULE — continued	
46860.253	28281.556
46844.765	28288.123
46844.079	28286.443
46841.746	28280.931
46841.697	28280.837
46834.175	28263.153
46826.705	28245.487
46818.317	28225.540
46808.978	28203.333
46824.507	28196.736
46837.769	28191.119
46852.843	28184.739
46860.305	28202.418
46867.776	28220.117
46876.169	28240.040
46886.067	28263.438
46888.595	28269.432

to the point of commencement.

The boundaries of "Yishun 66kV Sub Station" are more particularly delineated on the Survey Plan set out below.



Made this 26th day of April 2013.

TAN TEE HOW
Permanent Secretary,
Ministry of Home Affairs,
Singapore.

[MHA (PS) 12/2/02 TF 1; AG/LLRD/SL/256/2010/1 Vol. 4]