First published in the Government Gazette, Electronic Edition, on 9th October 2009 at 5:00 pm.

No. S 490

# PUBLIC ORDER ACT 2009 (ACT 15 OF 2009)

## PUBLIC ORDER (PROHIBITED AREAS) ORDER 2009

### ARRANGEMENT OF PARAGRAPHS

### Paragraph

- 1. Citation and commencement
- 2. Prohibited areas
- 3. Excluded public assemblies or processions The Schedule

In exercise of the powers conferred by section 12 of the Public Order Act 2009, the Minister for Home Affairs hereby makes the following Order:

### **Citation and commencement**

**1.** This Order may be cited as the Public Order (Prohibited Areas) Order 2009 and shall come into operation on 9th October 2009.

### **Prohibited** areas

2. No person shall hold any public assembly or public procession (other than a public assembly or public procession specified in paragraph 3) in —

- (*a*) any public road, public place or place of public resort within any area described in the Schedule; or
- (b) any public road forming the boundary of that area.

### **Excluded public assemblies or processions**

**3.** The following public assemblies and public processions are excluded from the prohibition in paragraph 2:

- (*a*) any public procession held in connection with a funeral in respect of which a permit is granted;
- (b) any public assembly held wholly inside a building or other enclosed premises
  - (i) the organisers of which are all citizens of Singapore;
  - (ii) the speakers and lecturers thereat are all citizens of Singapore;
  - (iii) during which any matters of race, religion or religious belief, or which may cause feelings of enmity, hatred, ill-will or hostility between different racial and religious groups in Singapore, are not dealt with, directly or indirectly; and
  - (iv) during which there shall be present throughout the public assembly either the person who organised the assembly or, if he is not present, a person nominated by him, in writing, to act in his place;
- (c) any public assembly or public procession that is part of the National Day Parade;
- (d) any public assembly or public procession that is part of the Chingay Parade and in respect of which a permit is granted; and
- (e) any other public assembly or public procession not exceeding 24 hours in duration and in respect of which a permit is granted.

### THE SCHEDULE

Paragraph 2

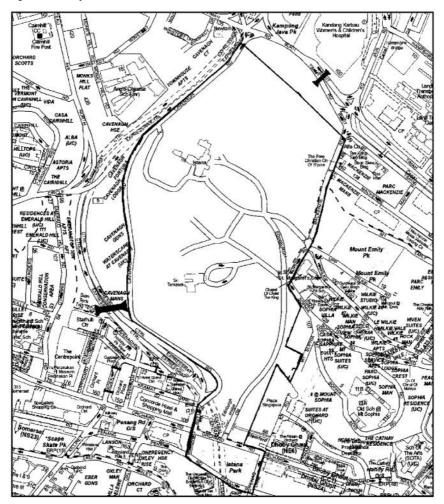
### PART I

### ISTANA

All that land within the boundaries commencing from the junction of Orchard Road and Buyong Road, in the direction leading to Cavenagh Road, thence along Buyong Road into the slip road to Cavenagh Road, along Cavenagh Road up to the perimeter fencing between Istana and the Bukit Timah Water Works, thence along the perimeter fencing up to Mackenzie Road leading into Sophia Road, thence

#### THE SCHEDULE — continued

along Sophia Road to the perimeter fencing between Istana and No. 107A, Sophia Road, thence along the entire stretch of Istana's perimeter fencing leading up to Plaza Singapura, thence along an imaginary line to Orchard Road, thence along the slip road leading into Penang Lane to the junction of Penang Road, thence along Penang Road to Buyong Road to the point of commencement, and which is more particularly delineated in the Plan below.



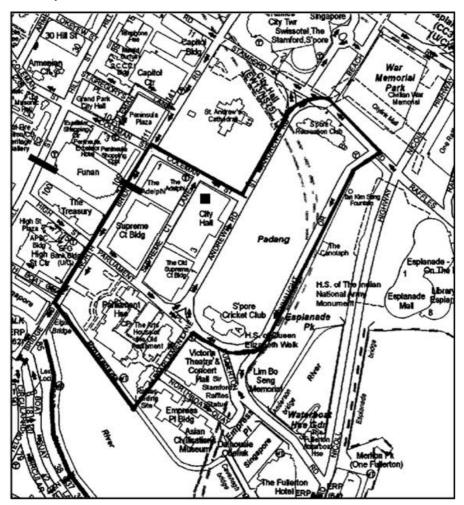
### PART II

PARLIAMENT AND SUPREME COURT

All the land and waters within the boundaries commencing from a point at the junction of North Bridge Road with Coleman Street, thence along Coleman Street to its junction with St. Andrew's Road, thence along St. Andrew's Road to its

#### THE SCHEDULE — continued

junction with Stamford Road, thence along Stamford Road to its junction with Connaught Drive, thence along Connaught Drive to its junction with Old Parliament Lane, thence along Old Parliament Lane to the east bank of the Singapore River, proceeding along the east bank to the junction of North Bridge Road, thence along North Bridge Road to the point of commencement at the junction of North Bridge Road with Coleman Street, and which is more particularly delineated in the Plan below.



### PART III

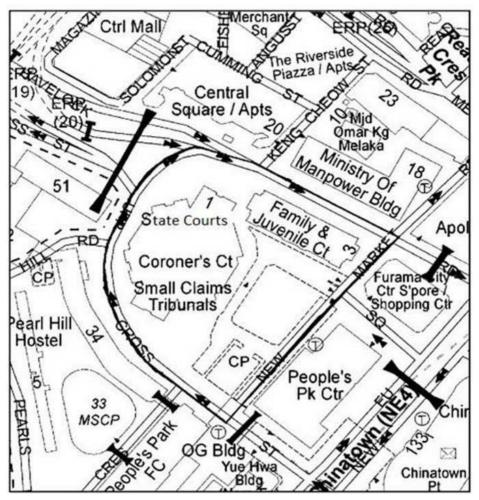
### STATE COURTS

All that land within the boundaries commencing from a point from Block 32 New Market Road along Upper Cross Street, thence along Upper Cross Street into

Informal Consolidation – version in force from 7/3/2014 to 19/3/2016

#### THE SCHEDULE — continued

the slip road to Havelock Road, along Havelock Road to the junction of New Market Road, turning right into New Market Road and thence along an imaginary line to the point of commencement across Havelock Square, and which is more particularly delineated in the Plan below.



[S 140/2014 wef 07/03/2014]

Made this 8th day of October 2009.

BENNY LIM Permanent Secretary, Ministry of Home Affairs, Singapore.

[MHA 112/2/0108; AG/LEG/SL/257A/2009/1 Vol. 1]

(To be presented to Parliament under section 12(4) of the Public Order Act 2009).