First published in the Government Gazette, Electronic Edition, on 20th May 2013 at 5:00 pm.

No. S 307

PROTECTED AREAS AND PROTECTED PLACES ACT (CHAPTER 256)

PROTECTED PLACES (NO. 6) ORDER 2013

ARRANGEMENT OF PARAGRAPHS

Paragraph

- 1. Citation and commencement
- 2. Premises declared to be protected places The Schedule

In exercise of the powers conferred by section 5(1) of the Protected Areas and Protected Places Act, the Minister for Home Affairs hereby makes the following Order:

Citation and commencement

1. This Order may be cited as the Protected Places (No. 6) Order 2013 and shall come into operation on 20th May 2013.

Premises declared to be protected places

2. The premises described in the second column of the Schedule are hereby declared to be protected places for the purposes of the Act, and no person shall be in those premises unless he is in possession of a pass-card or permit issued by the authority specified in the first column of the Schedule or has received the permission of an authorised officer on duty at the premises to enter the premises.

THE SCHEDULE

First column

Second column

The Authority

Protected Place

Managing Director, SP Powergrid Ltd (1) Aida Street 66kV Sub Station.

All that area comprised in part of Lot 4053L - MK27, along Bedok South Road occupied by "Aida Street 66kV Sub Station" containing an area of about 3535.3 square metres and bounded approximately as follows:

Commencing at the corner of the aforesaid "Aida Street 66kV Sub Station" which point is 33796.583 metres North and 38475.301 metres East of the Singapore Land Authority SVY 21 Datum, the boundaries run along successive lines of coordinates approximately as follows:

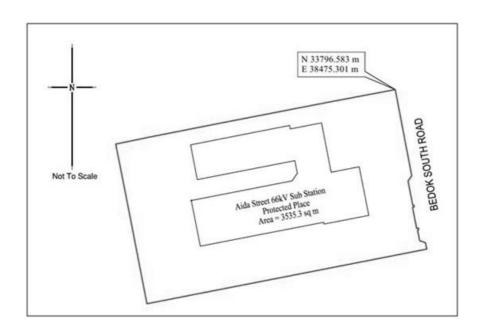
Northing	Easting
33796.583	38475.301
33772.642	38479.854
33771.260	38478.812
33764.499	38480.144
33764.569	38480.467
33764.079	38480.563
33763.974	38480.073
33758.073	38481.212
33758.188	38481.706
33757.683	38481.813
33757.603	38481.473
33754.710	38482.016
33754.138	38483.641
33752.350	38484.034
33737.217	38406.569
33763.704	38401.434

THE SCHEDULE — continued

First column	Secon	d column
The Authority	Protec	eted Place
	33781.485	38397.922
	33783.491	38407.648
	33787.217	38426.477
	33793.045	38456.615

to the point of commencement.

The boundaries of "Aida Street 66kV Sub Station" are more particularly delineated on the Survey Plan set out below.



First column

Second column

The Authority

Protected Place

Managing Director, SP Powergrid Ltd (2) Aljunied Road 66kV Sub Station.

All that area comprised in part of Lot 8130M - MK24 and Lot 6195N - MK24, along Aljunied Road occupied by "Aljunied Road 66kV Sub Station"

First column

Second column

The Authority

Protected Place

containing an area of about 2466.4 square metres and bounded approximately as follows:

Commencing at the corner of the aforesaid "Aljunied Road 66kV Sub Station" which point is 34712.675 metres North and 33097.491 metres East of the Singapore Land Authority SVY 21 Datum, the boundaries run along successive lines of co-ordinates approximately as follows:

Northing	Easting
34712.675	33097.491
34700.304	33100.946
34694.938	33102.476
34672.986	33108.657
34667.513	33110.283
34631.630	33122.888
34622.611	33116.874
34640.382	33092.119
34640.329	33092.081
34648.383	33081.259
34664.319	33060.167
34684.174	33075.453

to the point of commencement.

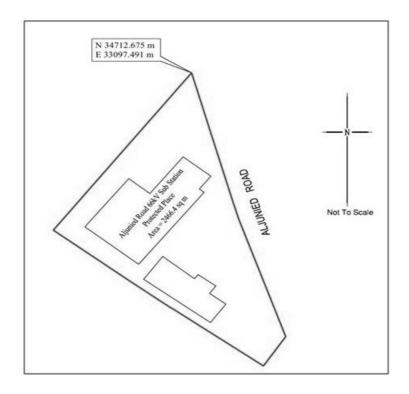
The boundaries of "Aljunied Road 66kV Sub Station" are more particularly delineated on the Survey Plan set out below.

First column

Second column

The Authority

Protected Place



First column

Second column

The Authority

Protected Place

Managing Director, SP Powergrid Ltd (3) Bedok 66kV Sub Station.

All that area comprised in part of Lot 6911T - MK28 and Lot 2524W - MK28, along Bedok North Avenue 3 occupied by "Bedok 66kV Sub Station" containing an area of about 5130.6 square metres and bounded approximately as follows:

Commencing at the corner of the aforesaid "Bedok 66kV Sub Station" which point is 35106.263 metres North and 39103.645 metres East of the Singapore Land Authority SVY 21 Datum, the boundaries run

First column

Second column

The Authority

Protected Place

along successive lines of co-ordinates approximately as follows:

Northing	Easting
35106.263	39103.645
35109.713	39120.510
35112.119	39132.782
35118.199	39164.790
35108.403	39166.625
35088.850	39169.978
35066.885	39173.630
35050.357	39176.278
35050.280	39176.290
35043.173	39177.527
35042.971	39177.562
35036.000	39178.775
35028.663	39141.642
35024.428	39119.570
35042.638	39115.987
35085.029	39107.711

to the point of commencement.

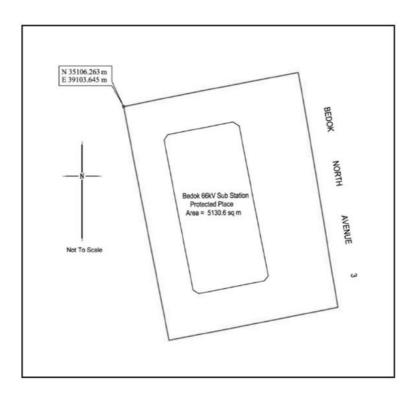
The boundaries of "Bedok 66kV Sub Station" are more particularly delineated on the Survey Plan set out below.

First column

Second column

The Authority

Protected Place



First column

Second column

The Authority

Protected Place

Powergrid Ltd

Managing Director, SP (4) Changi Airport 66kV Sub Station.

All that area comprised in part of Lot 4594L - MK 31, along Pan Island Expressway occupied by "Changi Airport 66kV Sub Station" containing an area of about 4587.3 square metres and bounded approximately as follows:

Commencing at the corner of the aforesaid "Changi Airport 66kV Sub Station" which point is 36063.538 metres North and 43411.099 metres East of the Singapore Land Authority SVY 21 Datum, the

First column

Second column

The Authority

Protected Place

boundaries run along successive lines of co-ordinates approximately as follows:

Northing	Easting
36063.538	43411.099
36037.510	43400.006
36013.541	43389.818
35994.502	43381.671
35988.137	43396.455
35981.176	43412.935
35970.653	43437.846
35974.876	43439.631
35974.882	43439.634
35974.773	43439.911
35975.181	43440.078
35975.295	43439.816
35975.307	43439.821
35982.605	43442.991
35982.496	43443.271
35984.108	43443.972
35984.164	43443.835
36000.774	43450.681
36020.109	43458.896
36039.765	43467.269
36049.583	43444.195
36056.609	43427.579
41 ' 4 C	4

to the point of commencement.


First column

Second column

The Authority

Protected Place

The boundaries of "Changi Airport 66kV Sub Station" are more particularly delineated on the Survey Plan set out below.



First column

Second column

The Authority

Protected Place

Managing Director, SP Powergrid Ltd (5) Changi Coast 66kV Sub Station.

All that area comprised in part of Lot 4174N - MK31, along Changi Coast Road occupied by "Changi Coast 66kV Sub Station" containing an area of about 3103.7 square metres and bounded approximately as follows:

First column

Second column

The Authority

Protected Place

Commencing at the corner of the aforesaid "Changi Coast 66kV Sub Station" which point is 39812.623 metres North and 46895.748 metres East of the Singapore Land Authority SVY 21 Datum, the boundaries run along successive lines of co-ordinates approximately as follows:

Northing	Easting
39812.623	46895.748
39819.165	46912.246
39825.692	46928.622
39831.066	46942.141
39828.668	46943.053
39828.588	46943.088
39828.369	46942.452
39828.047	46942.564
39822.480	46944.755
39822.780	46945.481
39818.061	46947.370
39817.654	46947.437
39803.924	46952.819
39787.770	46958.742
39767.497	46965.207
39763.086	46954.142
39757.602	46940.174
39770.120	46912.715
39792.535	46903.764

to the point of commencement.

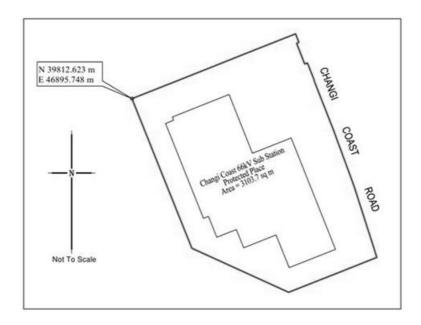
First column

Second column

The Authority

Protected Place

The boundaries of "Changi Coast 66kV Sub Station" are more particularly delineated on the Survey Plan set out below.



First column

Second column

The Authority

Protected Place

Managing Director, SP Powergrid Ltd (6) Changi South 66kV Sub Station.

All that area comprised in part of Lot 10111K - MK27, along Changi Business Park Central 2 occupied by "Changi South 66kV Sub Station" containing an area of about 5454.9 square metres and bounded approximately as follows:

Commencing at the corner of the aforesaid "Changi South 66kV Sub Station" which point is 36381.198 metres North and 42921.838 metres East of the Singapore Land Authority SVY 21 Datum, the

First column

Second column

The Authority

Protected Place

boundaries run along successive lines of co-ordinates approximately as follows:

Northing	Easting
36381.198	42921.838
36363.229	42921.255
36336.022	42920.335
36309.477	42919.448
36293.786	42918.901
36292.167	42920.715
36289.321	42924.427
36286.171	42927.971
36286.071	42928.084
36286.622	42928.878
36286.445	42929.097
36286.389	42929.018
36282.473	42933.555
36282.406	42933.631
36282.476	42933.692
36278.264	42938.501
36278.306	42938.567
36280.894	42942.660
36289.889	42956.263
36302.367	42974.493
36317.311	42996.649
36336.873	42983.490
36357.986	42969.313
36395.973	42943.712

First column

Second column

The Authority

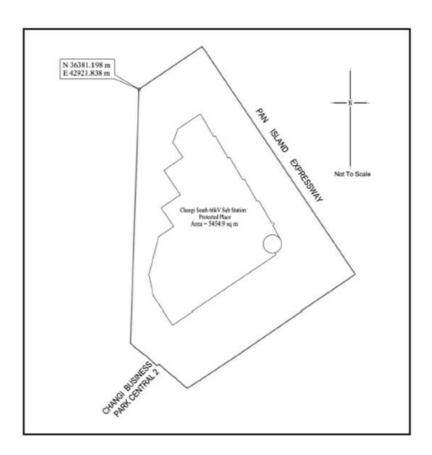
Protected Place

36389.065

42933.458

to the point of commencement.

The boundaries of "Changi South 66kV Sub Station" are more particularly delineated on the Survey Plan set out below.



First column

Second column

The Authority

Protected Place

Managing Director, SP Powergrid Ltd (7) Eunos 66kV Sub Station.

First column

Second column

The Authority

Protected Place

All that area comprised in part of Lot 6423W - MK23, along Eunos Road 2 occupied by "Eunos 66kV Sub Station" containing an area of about 8877.3 square metres and bounded approximately as follows:

Commencing at the corner of the aforesaid "Eunos 66kV Sub Station" which point is 33492.978 metres North and 35447.346 metres East of the Singapore Land Authority SVY 21 Datum, the boundaries run along successive lines of co-ordinates approximately as follows:

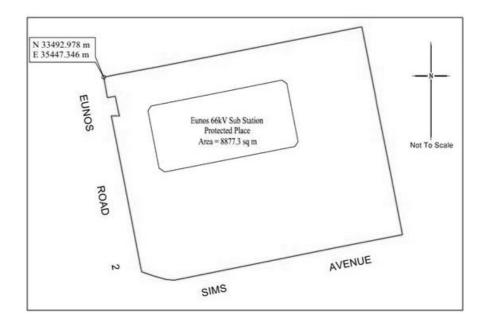
Northing	Easting
33492.978	35447.346
33494.013	35452.350
33497.401	35470.523
33512.942	35550.048
33513.006	35550.866
33508.557	35551.760
33486.004	35556.191
33482.524	35556.815
33455.388	35562.222
33430.079	35567.154
33424.974	35540.591
33423.898	35535.326
33418.455	35508.313
33411.934	35475.561
33412.231	35472.381
33413.618	35467.334
33415.311	35462.548
33451.332	35455.584

THE SCHEDULE — continued

First column The Authority		Second column Protected Place
,	33477.558	35450.389
	33477.524	35453.723
	33477.819	35453.656
	33478.380	35453.413
	33484.750	35452.102
	33485.226	35452.031
	33485.394	35451.904
	33484.762	35448.862

to the point of commencement.

The boundaries of "Eunos 66kV Sub Station" are more particularly delineated on the Survey Plan set out below.



First column

Second column

The Authority

Protected Place

Managing Director, SP Powergrid Ltd (8) Flora 66kV Sub Station.

All that area comprised in part of Lot 4641W - MK31, along Flora Drive occupied by "Flora 66kV Sub Station" containing an area of about 1740.4 square metres and bounded approximately as follows:

Commencing at the corner of the aforesaid "Flora 66kV Sub Station" which point is 37542.923 metres North and 42741.157 metres East of the Singapore Land Authority SVY 21 Datum, the boundaries run along successive lines of co-ordinates approximately as follows:

Northing	Easting
37542.923	42741.157
37540.098	42742.447
37534.666	42744.914
37528.397	42747.768
37528.451	42747.894
37528.340	42747.945
37519.632	42751.914
37508.371	42757.002
37498.191	42762.225
37501.522	42773.059
37504.446	42782.574
37507.404	42792.012
37520.885	42788.202
37535.249	42784.173
37549.560	42780.081
37550.368	42772.912
37551.702	42760.543

First column Second column

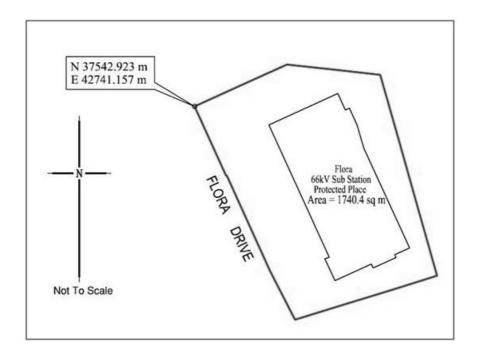
The Authority Protected Place

> 37547.187 42750.496

> 37543.017 42741.363

to the point of commencement.

The boundaries of "Flora 66kV Sub Station" are more particularly delineated on the Survey Plan set out below.



First column

Second column

The Authority

Protected Place

Powergrid Ltd

Managing Director, SP (9) Hougang 66kV Sub Station.

All that area comprised in part of Lot 9414C - MK22, along Lorong Low Koon occupied by "Hougang 66kV Sub Station" containing an area of about 4151.1 square metres and bounded approximately as follows:

First column

Second column

The Authority

Protected Place

Commencing at the corner of the aforesaid "Hougang 66kV Sub Station" which point is 38870.804 metres North and 34686.958 metres East of the Singapore Land Authority SVY 21 Datum, the boundaries run along successive lines of co-ordinates approximately as follows:

Northing	Easting
38870.804	34686.958
38864.866	34692.787
38850.206	34707.266
38834.980	34722.272
38834.887	34722.272
38816.931	34703.903
38803.389	34690.043
38787.425	34673.743
38777.137	34663.251
38790.906	34649.771
38802.576	34638.357
38813.037	34628.122
38814.149	34629.229
38814.192	34629.253
38818.491	34633.657
38818.538	34633.710
38833.914	34649.393
38845.917	34661.615
38857.952	34673.847

to the point of commencement.

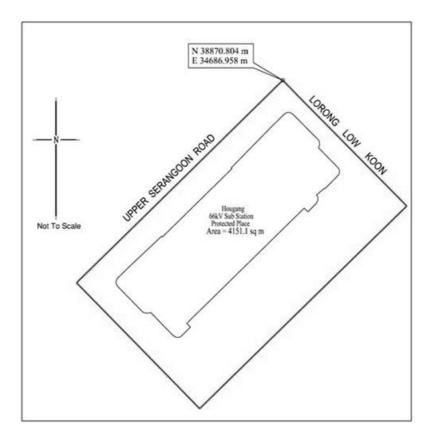
First column

Second column

The Authority

Protected Place

The boundaries of "Hougang 66kV Sub Station" are more particularly delineated on the Survey Plan set out below.



First column

Second column

The Authority

Protected Place

Powergrid Ltd

Managing Director, SP (10) Kaki Bukit Avenue 4 66kV Sub Station.

All that area comprised in part of Lot 6191V - MK23, along Kaki Bukit Avenue 4 occupied by "Kaki Bukit Avenue 4 66kV Sub Station" containing an area of

First column

Second column

The Authority

Protected Place

about 3915.4 square metres and bounded approximately as follows:

Commencing at the corner of the aforesaid "Kaki Bukit Avenue 4 66kV Sub Station" which point is 35684.895 metres North and 36297.127 metres East of the Singapore Land Authority SVY 21 Datum, the boundaries run along successive lines of co-ordinates approximately as follows:

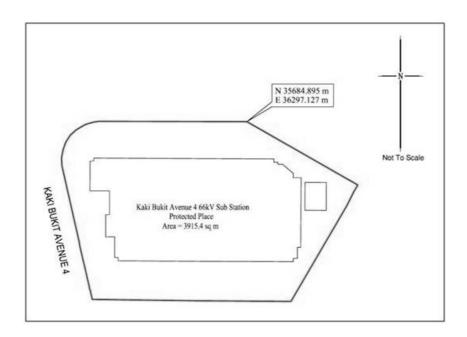
Northing	Easting
35684.895	36297.127
35665.818	36330.462
35663.912	36329.307
35659.508	36327.121
35630.757	36310.382
35630.932	36283.553
35631.380	36250.688
35634.252	36250.098
35634.221	36249.999
35634.744	36249.881
35634.756	36249.920
35642.332	36248.194
35642.323	36248.159
35648.028	36246.850
35648.055	36246.952
35671.569	36241.626
35674.022	36241.507
35676.433	36241.967
35678.755	36242.798
35680.825	36244.141

THE SCHEDULE — continued

First column	Secon	nd column
The Authority	Protec	cted Place
	35682.459	36245.936
	35684.052	36248.696
	35684.744	36251.033
	35684.991	36252.719

to the point of commencement.

The boundaries of "Kaki Bukit Avenue 4 66kV Sub Station" are more particularly delineated on the Survey Plan set out below.



First column

Second column

The Authority

Protected Place

Managing Director, SP (11) Kim Chuan Road 66kV Sub Station. Powergrid Ltd

All that area comprised in part of Lot 99629K(pt) - MK23, Lot 99655W(pt) - MK23, Lot 99670C(pt) - MK23 and Lot 6702C(pt) - MK23, along Kim Chuan

22

First column

Second column

The Authority

Protected Place

Road occupied by "Kim Chuan Road 66kV Sub Station" containing an area of about 2211.7 square metres and bounded approximately as follows:

Commencing at the corner of the aforesaid "Kim Chuan Road 66kV Sub Station" which point is 35786.808 metres North and 33912.809 metres East of the Singapore Land Authority SVY 21 Datum, the boundaries run along successive lines of co-ordinates approximately as follows:

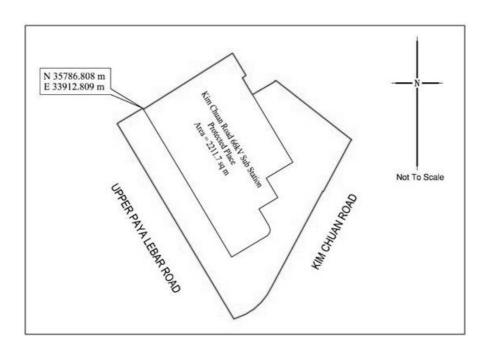
Northing	Easting
35786.808	33912.809
35786.499	33912.994
35801.192	33936.355
35795.323	33939.867
35794.753	33938.914
35790.344	33941.552
35793.798	33947.514
35793.884	33947.403
35794.044	33947.681
35778.547	33967.561
35778.296	33967.400
35778.354	33967.326
35771.973	33963.867
35765.052	33960.149
35765.133	33959.998
35740.354	33946.710
35738.120	33945.449
35736.120	33943.873
35734.395	33941.997

THE SCHEDULE — 6	continued
------------------	-----------

First column	Second	column
The Authority	Protecte	d Place
	35732.999	33939.843
	35731.733	33936.696
	35782.799	33906.098

to the point of commencement.

The boundaries of "Kim Chuan Road 66kV Sub Station" are more particularly delineated on the Survey Plan set out below.



First column

Second column

The Authority

Protected Place

Powergrid Ltd

Managing Director, SP (12) Loyang 66kV Sub Station.

All that area comprised in part of Lot 2563V - MK31, along Loyang Drive occupied by "Loyang 66kV Sub

First column

Second column

The Authority

Protected Place

Station" containing an area of about 3949.5 square metres and bounded approximately as follows:

Commencing at the corner of the aforesaid "Loyang 66kV Sub Station" which point is 39725.356 metres North and 43267.386 metres East of the Singapore Land Authority SVY 21 Datum, the boundaries run along successive lines of co-ordinates approximately as follows:

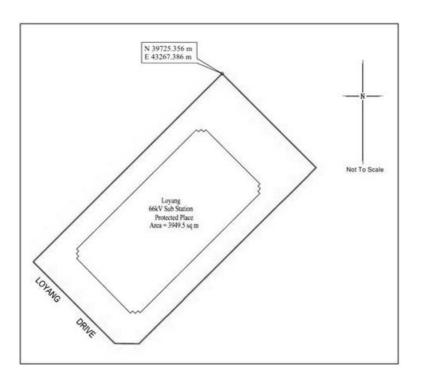
Northing	Easting
39725.356	43267.386
39714.849	43277.864
39704.365	43288.308
39693.887	43298.826
39691.665	43296.578
39691.138	43296.120
39685.282	43290.288
39681.091	43285.940
39670.897	43275.712
39659.022	43263.796
39650.101	43254.834
39649.456	43254.299
39644.302	43249.071
39643.809	43248.503
39634.938	43239.577
39635.028	43231.506
39643.544	43222.983
39652.086	43214.486
39662.352	43204.222
39674.612	43216.487

THE SCHEDULE —	continued
----------------	-----------

First column	Second	column	
The Authority	Protecte	Protected Place	
	39688.150	43230.059	
	39708.494	43250.449	
	39725 356	43267 386	

to the point of commencement.

The boundaries of "Loyang 66kV Sub Station" are more particularly delineated on the Survey Plan set out below.



First column

Second column

The Authority

Protected Place

Powergrid Ltd

Managing Director, SP (13) Marine Parade 66kV Sub Station.

All that area comprised in part of Lot 3199N - MK25, along Marine Parade Road occupied by "Marine Parade

First column

Second column

The Authority

Protected Place

66kV Sub Station" containing an area of about 5183.7 square metres and bounded approximately as follows:

Commencing at the corner of the aforesaid "Marine Parade 66kV Sub Station" which point is 31446.221 metres North and 35705.288 metres East of the Singapore Land Authority SVY 21 Datum, the boundaries run along successive lines of co-ordinates approximately as follows:

Northing	Easting
31446.221	35705.288
31448.091	35707.898
31451.379	35712.642
31459.414	35724.162
31475.566	35747.347
31485.100	35761.269
31487.489	35764.742
31492.404	35772.160
31469.432	35779.563
31459.744	35782.669
31446.084	35787.110
31431.951	35791.496
31420.215	35795.160
31401.495	35747.093
31392.039	35722.383
31404.427	35718.369
31419.688	35713.586
31437.302	35708.002

to the point of commencement.

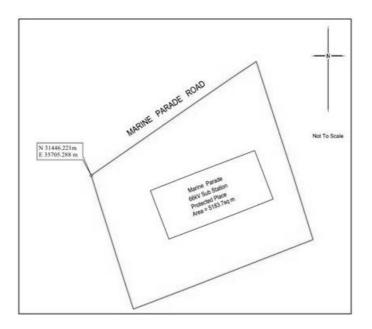
First column

Second column

The Authority

Protected Place

The boundaries of "Marine Parade 66kV Sub Station" are more particularly delineated on the Survey Plan set out below.



First column

Second column

The Authority

Protected Place

Powergrid Ltd

Managing Director, SP (14) Pasir Ris 66kV Sub Station.

All that area comprised in part of Lot 2781X - MK31, along Pasir Ris Street 51 occupied by "Pasir Ris 66kV Sub Station" containing an area of about 3044.2 square metres and bounded approximately as follows:

Commencing at the corner of the aforesaid "Pasir Ris 66kV Sub Station" which point is 38723.115 metres North and 41242.114 metres East of the Singapore Land Authority SVY 21 Datum, the boundaries run along successive lines of co-ordinates approximately as follows:

THE SCHEDULE — continued

28

First column		Second column	
The Authority		Protected Place	
	Northing		Easting
3	8723.115		41242.114
3	8722.063		41246.781
3	8722.117		41246.795
3	8720.748		41252.965
3	8719.874		41256.763
3	8719.773		41256.763
3	8719.773		41256.907
3	8717.874		41264.603
3	8712.192		41288.478
3	8708.077		41305.623
3	8685.009		41299.587
3	8680.439		41304.848
3	8664.770		41310.246
3	8661.882		41309.990
3	8665.769		41293.519
3	8667.821		41294.035
3	8668.631		41290.462
3	8666.613		41290.016
3	8680.443		41232.115

to the point of commencement.

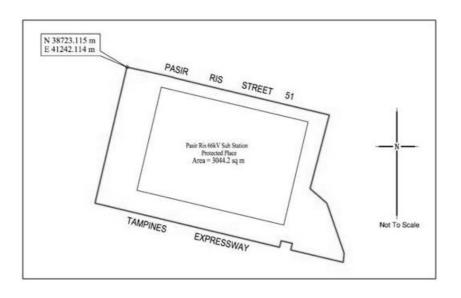
The boundaries of "Pasir Ris 66kV Sub Station" are more particularly delineated on the Survey Plan set out below.

First column

Second column

The Authority

Protected Place



First column

Second column

The Authority

Protected Place

Managing Director, SP (15) Pasir Ris Wafer 66kV Sub Station. Powergrid Ltd

All that area comprised in part of Lot 2284L - MK29, along Pasir Ris Industrial Drive 1 occupied by "Pasir Ris Wafer 66kV Sub Station" containing an area of about 4279.0 square metres and bounded approximately as follows:

Commencing at the corner of the aforesaid "Pasir Ris Wafer 66kV Sub Station" which point is 40239.697 metres North and 39172.448 metres East of the Singapore Land Authority SVY 21 Datum, the boundaries run along successive lines of co-ordinates approximately as follows:

Northing	Easting
40239.697	39172.448
40238.412	39174.217

THE SCHEDULE — continued

30

T' I	C 1 1
First column	Second column
The Authority	Protected Place
40237.66	39173.616
40230.68	39183.043
40231.44	39183.600
40224.67	39192.775
40223.63	9 39192.930
40192.49	39198.017
40191.20	39197.098
40190.32	39196.524
40160.58	39175.787
40159.76	39175.260
40134.51	6 39161.077
40151.83	0 39137.709
40166.48	39118.061

to the point of commencement.

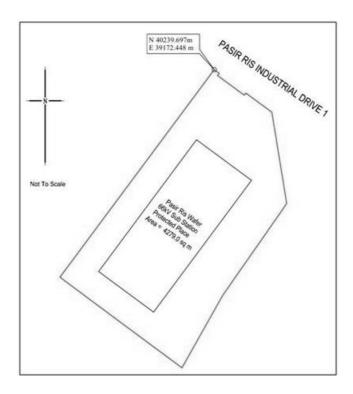
The boundaries of "Pasir Ris Wafer 66kV Sub Station" are more particularly delineated on the Survey Plan set out below.

First column

Second column

The Authority

Protected Place



First column

Second column

The Authority

Protected Place

Powergrid Ltd

Managing Director, SP (16) Tampines Avenue 10 66kV Sub Station.

All that area comprised in part of Lot 2367K - MK29, along Tampines Industrial Avenue 5 occupied by "Tampines Avenue 10 66kV Sub Station" containing an area of about 3795.5 square metres and bounded approximately as follows:

Commencing at the corner of the aforesaid "Tampines Avenue 10 66kV Sub Station" which point is 39431.545 metres North and 38756.038 metres East of the Singapore Land Authority SVY 21 Datum, the

First column

Second column

The Authority

Protected Place

boundaries run along successive lines of co-ordinates approximately as follows:

Northing	Easting
39431.545	38756.038
39415.734	38800.156
39407.248	38797.771
39402.481	38796.517
39395.313	38794.683
39388.080	38792.986
39378.344	38791.032
39366.153	38788.619
39361.368	38787.726
39354.100	38786.443
39350.289	38780.132
39345.255	38771.538
39351.658	38753.443
39351.853	38752.775
39353.999	38746.865
39354.027	38746.788
39353.960	38746.764
39356.027	38741.047
39356.124	38741.081
39356.137	38741.047
39359.912	38730.437
39368.390	38733.609
39405.999	38747.059
39431.545	38756.038

First column

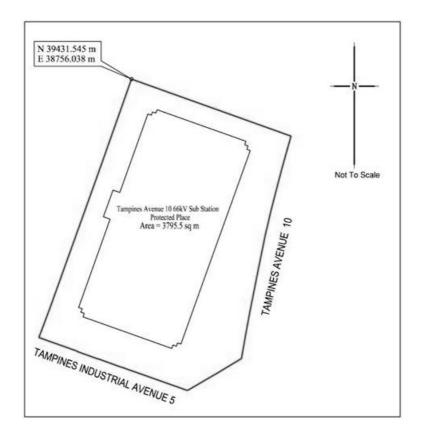
Second column

The Authority

Protected Place

to the point of commencement.

The boundaries of "Tampines Avenue 10 66kV Sub Station" are more particularly delineated on the Survey Plan set out below.



First column

Second column

The Authority

Protected Place

Managing Director, SP (17) Tampines N/T 66kV Sub Station. Powergrid Ltd

All that area comprised in part of Lot 7019T - MK28, along Tampines Street 21 occupied by "Tampines N/T

First column

Second column

The Authority

Protected Place

66kV Sub Station" containing an area of about 4707.1 square metres and bounded approximately as follows:

Commencing at the corner of the aforesaid "Tampines N/T 66kV Sub Station" which point is 37133.804 metres North and 40719.072 metres East of the Singapore Land Authority SVY 21 Datum, the boundaries run along successive lines of co-ordinates approximately as follows:

Northing	Easting
37133.804	40719.072
37121.850	40726.333
37121.653	40726.451
37116.250	40729.825
37115.970	40729.845
37101.139	40739.986
37092.459	40748.223
37080.357	40733.728
37065.901	40715.853
37048.815	40694.983
37033.906	40676.622
37034.109	40676.283
37052.564	40661.084
37072.480	40644.802
37072.747	40644.763
37082.184	40656.276
37093.478	40670.114
37128.066	40712.157
1 ' 4 C	

to the point of commencement.

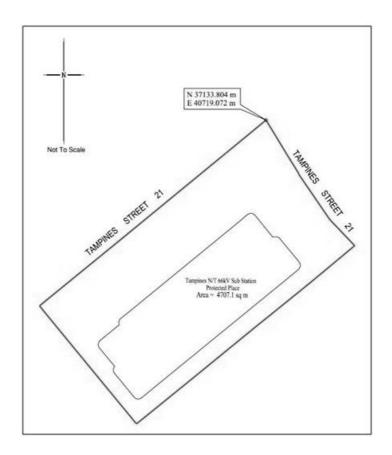
First column

Second column

The Authority

Protected Place

The boundaries of "Tampines N/T 66kV Sub Station" are more particularly delineated on the Survey Plan set out below.



First column

Second column

The Authority

Protected Place

Powergrid Ltd

Managing Director, SP (18) Tanjong Rhu 66kV Sub Station.

All that area comprised in part of Lot 5092C - MK25, along Tanjong Rhu Road occupied by "Tanjong Rhu 66kV Sub Station" containing an area of about 2672.9 square metres and bounded approximately as follows:

First column

Second column

The Authority

Protected Place

Commencing at the corner of the aforesaid "Tanjong Rhu 66kV Sub Station" which point is 31153.913 metres North and 32929.868 metres East of the Singapore Land Authority SVY 21 Datum, the boundaries run along successive lines of co-ordinates approximately as follows:

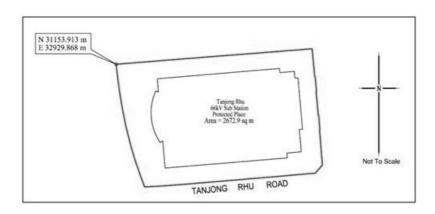
Northing	Easting
31153.913	32929.868
31149.611	32930.328
31144.895	32930.976
31140.179	32931.698
31133.160	32933.081
31126.219	32934.796
31121.647	32936.150
31117.127	32937.676
31112.561	32939.331
31113.001	32946.645
31113.557	32953.744
31114.967	32970.288
31115.989	32982.124
31117.222	32996.202
31119.943	32998.560
31131.882	32997.620
31131.887	32997.766
31136.813	32997.366
31136.831	32997.364
31136.816	32997.189
31144.799	32996.479

THE SCHEDULE — continued

First column	S	Second column
The Authority	P	Protected Place
	31144.813	32996.636
	31149.830	32996.167
	31149.816	32996.003
	31149.825	32996.003
	31159.136	32995.174
	31157.844	32978.739
	31156.537	32961.966
	31155.178	32945.275

to the point of commencement.

The boundaries of "Tanjong Rhu 66kV Sub Station" are more particularly delineated on the Survey Plan set out below.



First column

Second column

The Authority

Protected Place

Powergrid Ltd

Managing Director, SP (19) Ubi Avenue 3 66kV Sub Station.

All that area comprised in part of Lot 6258M - MK23, along Ubi Avenue 3 occupied by "Ubi Avenue 3 66kV

First column

Second column

The Authority

Protected Place

Sub Station" containing an area of about 3297.2 square metres and bounded approximately as follows:

Commencing at the corner of the aforesaid "Ubi Avenue 3 66kV Sub Station" which point is 34887.080 metres North and 34538.277 metres East of the Singapore Land Authority SVY 21 Datum, the boundaries run along successive lines of co-ordinates approximately as follows:

Northing	Easting
34887.080	34538.277
34827.324	34562.230
34825.615	34558.201
34825.487	34558.254
34825.383	34558.007
34825.476	34557.969
34823.286	34552.400
34823.193	34552.437
34821.219	34547.512
34821.349	34547.460
34810.620	34520.806
34817.152	34509.361
34838.711	34502.356
34867.996	34490.856
34873.667	34504.712

to the point of commencement.

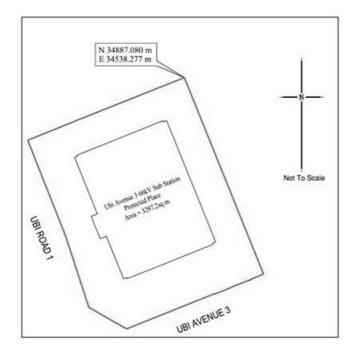
The boundaries of "Ubi Avenue 3 66kV Sub Station" are more particularly delineated on the Survey Plan set out below.

First column

The Authority

Second column

Protected Place



Made this 26th day of April 2013.

TAN TEE HOW
Permanent Secretary,
Ministry of Home Affairs,
Singapore.

[MHA (PS) 12 2/02 TF 1; AG/LLRD/SL/256/2010/1 Vol. 4]