First published in the Government Gazette, Electronic Edition, on 20th May 2013 at 5:00 pm.

No. S 309

PROTECTED AREAS AND PROTECTED PLACES ACT (CHAPTER 256)

PROTECTED PLACES (NO. 8) ORDER 2013

ARRANGEMENT OF PARAGRAPHS

Paragraph

- 1. Citation and commencement
- 2. Premises declared to be protected places The Schedule

In exercise of the powers conferred by section 5(1) of the Protected Areas and Protected Places Act, the Minister for Home Affairs hereby makes the following Order:

Citation and commencement

1. This Order may be cited as the Protected Places (No. 8) Order 2013 and shall come into operation on 20th May 2013.

Premises declared to be protected places

2. The premises described in the second column of the Schedule are hereby declared to be protected places for the purposes of the Act, and no person shall be in those premises unless he is in possession of a pass-card or permit issued by the authority specified in the first column of the Schedule or has received the permission of an authorised officer on duty at the premises to enter the premises.

THE SCHEDULE

- (1) [Deleted by S 50/2024 wef 31/01/2024]
- (2) [Deleted by S 52/2024 wef 31/01/2024]

First column

Second column

The Authority

Protected Place

Managing Director, SP Powergrid Ltd (3) Jurong East 66kV Sub Station.

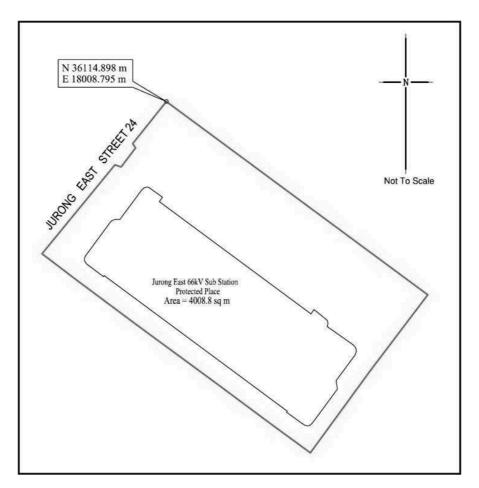
All that area comprised in part of Lot 8306N - MK5, along Jurong East Street 24 occupied by "Jurong East 66kV Sub Station" containing an area of about 4008.8 square metres and bounded approximately as follows:

Commencing at the corner of the aforesaid "Jurong East 66kV Sub Station" which point is 36114.898 metres North and 18008.795 metres East of the Singapore Land Authority SVY 21 Datum, the boundaries run along successive lines of co-ordinates approximately as follows:

Northing	Easting
36114.898	18008.795
36066.901	18073.620
36066.780	18073.834
36047.657	18059.393
36027.385	18044.617
36034.285	18035.148
36044.968	18020.845
36058.890	18001.895
36070.318	17986.601
36076.964	17977.841
36099.110	17995.974
36098.593	17997.523
36103.347	18001.109
36104.407	18000.384
36104.605	18000.542

to the point of commencement.

The boundaries of "Jurong East 66kV Sub Station" are more particularly delineated on the Survey Plan set out below.



First column

The Authority

Managing Director, SP Powergrid Ltd Second column

Protected Place

(4) Mandai Main 66kV Sub Station.

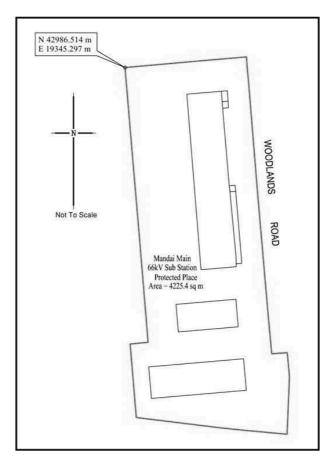
All that area comprised in part of Lot 234M - MK11, along Woodlands Road occupied by "Mandai Main 66kV Sub Station" containing an area of about 4225.4 square metres and bounded approximately as follows:

Commencing at the corner of the aforesaid "Mandai Main 66kV Sub Station" which point is 42986.514 metres North and 19345.297 metres East of the Singapore Land Authority SVY 21 Datum, the boundaries run along successive lines of co-ordinates approximately as follows:

Northing	Easting
42986.514	19345.297
42988.693	19369.576
42989.720	19381.729
42986.904	19381.884
42980.442	19382.475
42980.242	19382.491
42948.791	19385.035
42931.799	19386.528
42914.717	19387.976
42900.742	19389.260
42901.056	19393.929
42893.832	19394.586
42876.607	19393.874
42877.723	19381.666
42878.483	19374.251
42881.628	19348.692
42903.634	19346.840
42904.168	19352.237
42937.159	19349.516
42959.006	19347.627
42986.514	19345.297

to the point of commencement.

The boundaries of "Mandai Main 66kV Sub Station" are more particularly delineated on the Survey Plan set out below.



(5) [Deleted by S 97/2023 wef 24/02/2023]

First column

The Authority

Managing Director, SP Powergrid Ltd Second column

Protected Place

(6) North Coast Crescent 66kV Sub Station.

All that area comprised in part of Lot 5899C - MK13, along North Coast Crescent occupied by "North Coast Crescent 66kV Sub Station" containing an area of about 5142.2 square metres and bounded approximately as follows:

Commencing at the corner of the aforesaid "North Coast Crescent 66kV Sub Station" which point is 48747.796 metres North and 23682.053 metres East of the Singapore Land Authority SVY 21 Datum, the boundaries run along successive lines of co-ordinates approximately as follows:

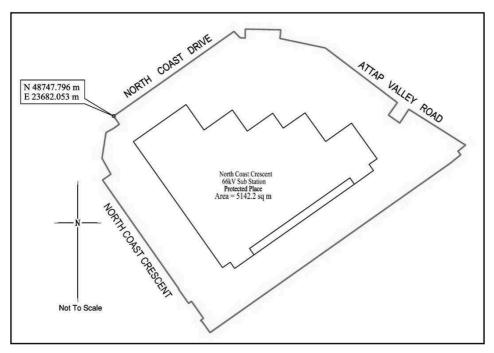
Northing	Easting
48747.796	23682.053
48759.469	23698.650
48772.279	23716.808
48770.474	23718.544
48770.349	23720.017
48772.967	23720.053
48772.751	23730.333
48770.248	23730.107
48767.491	23743.206
48751.715	23764.027
48748.081	23761.443
48745.775	23764.735
48749.774	23767.349
48739.420	23783.749
48737.666	23781.549
48736.603	23782.326
48734.276	23779.475
48719.815	23758.995
48701.465	23733.000
48685.169	23709.904
48688.535	23707.450
48688.568	23707.426
48688.485	23707.311

THE SCHEDULE — continued	
48688.695	23707.163
48689.282	23707.982
48694.188	23704.540
48693.600	23703.697
48697.690	23700.788
48697.767	23700.898
48697.942	23700.776
48715.362	23688.587
48729.309	23678.817
48730.978	23681.217
48735.585	23678.656
48743.031	23679.811
48744.215	23681.978
48745.457	23683.658

to the point of commencement.

The boundaries of "North Coast Crescent 66kV Sub Station" are more particularly delineated on the Survey Plan set out below.

THE SCHEDULE — continued



First column
The Authority
Managing Director,
SP Powergrid Ltd

Second column
Protected Place

(7) NTU 66kV Sub Station.

All that area comprised in part of Lot 1286N - MK09, along Nanyang Avenue occupied by "NTU 66kV Sub Station" containing an area of about 3940.9 square metres and bounded approximately as follows:

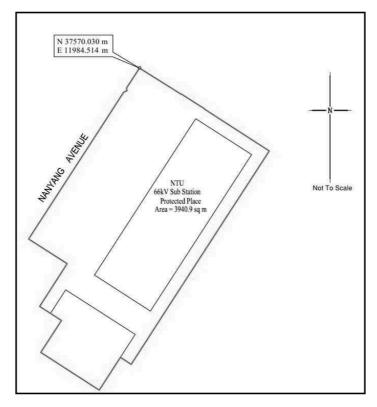
Commencing at the corner of the aforesaid "NTU 66kV Sub Station" which point is 37570.030 metres North and 11984.514 metres East of the Singapore Land Authority SVY 21 Datum, the boundaries run along successive lines of co-ordinates approximately as follows:

Northing	Easting
37570.030	11984.514
37563.655	11980.388
37562.905	11980.638

11979.607
11979.128
11973.166
11958.519
11949.618
11961.745
11953.065
11956.470
11956.480
11956.473
11959.961
11953.409
11971.865
11978.524
11978.548
11981.917
11993.179
12002.876
12014.400
12025.413
12004.890
12004.935
12004.776
11997.813
11997.769
11997.701

to the point of commencement.

The boundaries of "NTU 66kV Sub Station" are more particularly delineated on the Survey Plan set out below.



- (8) [Deleted by S 98/2023 wef 24/02/2023]
- (9) [Deleted by S 53/2024 wef 31/01/2024]
- (10) [Deleted by S 53/2024 wef 31/01/2024]
- (11) [Deleted by S 53/2024 wef 31/01/2024]

Made this 26th day of April 2013.

TAN TEE HOW
Permanent Secretary,
Ministry of Home Affairs,
Singapore.

[MHA (PS) 12/2/02 TF 1; AG/LLRD/SL/256/2010/1 Vol. 4]