First published in the Government Gazette, Electronic Edition, on 1st July 2015 at 5:00 pm.

No. S 419

PROTECTED AREAS AND PROTECTED PLACES ACT (CHAPTER 256)

PROTECTED PLACES (NO. 2) ORDER 2015

ARRANGEMENT OF PARAGRAPHS

Paragraph

- 1. Citation and commencement
- 2. Premises declared to be protected places The Schedule

In exercise of the powers conferred by section 5(1) of the Protected Areas and Protected Places Act, the Minister for Home Affairs makes the following Order:

Citation and commencement

1. This Order may be cited as the Protected Places (No. 2) Order 2015 and comes into operation on 6 July 2015.

Premises declared to be protected places

- **2.**—(1) The premises described in the second column of the Schedule are declared to be protected places for the purposes of the Act.
- (2) No person may enter or remain in those premises unless the person
 - (a) is in possession of a pass-card or permit issued by the authority specified in the first column of the Schedule; or
 - (b) has received the permission of an authorised officer on duty at those premises to enter those premises.

THE SCHEDULE

First column

Second column

The Authority

Protected Place

Chief Executive Officer, Changi Airport Group (Singapore) Pte. Ltd. (1) [Deleted by S 45/2022 wef 25/01/2022]

(2) Changi Airport Passenger Terminal Building 1 (Basement 2)

All that area comprised in part of Land Lot 4592N in Mukim No. 31 (Changi) occupied by "Changi Airport Passenger Terminal Building 1 (Basement 2)" containing:

(a) An area of about 55.057 square metres and bounded approximately as follows:

Commencing at Point B1 of the aforesaid "Changi Airport Passenger Terminal Building 1 (Basement 2)", which point is 38240.326 metres North and 45407.966 metres East of the Singapore Land Authority SVY 21 Datum, the boundaries run along successive lines of coordinates approximately as follows:

Northing	Easting
38240.326	45407.966
38239.532	45409.834
38239.049	45409.629
38238.359	45411.252
38231.937	45408.531
38225.034	45405.598
38225.821	45403.747
38226.332	45403.964
38227.031	45402.318
38233.423	45405.033

to the point of commencement (Point B1).

First column

Second column

The Authority

Protected Place

(b) An area of about 26.734 square metres and bounded approximately as follows:

Commencing at Point B2 of the aforesaid "Changi Airport Passenger Terminal Building 1 (Basement 2)", which point is 38214.722 metres North and 45468.161 metres East of the Singapore Land Authority SVY 21 Datum, the boundaries run along successive lines of coordinates approximately as follows:

Northing	Easting
38214.722	45468.161
38213.554	45470.909
38206.679	45467.988
38208.165	45464.491
38213.174	45466.619
38212.855	45467.369

to the point of commencement (Point B2).

(c) An area of about 26.218 square metres and bounded approximately as follows:

Commencing at Point B3 of the aforesaid "Changi Airport Passenger Terminal Building 1 (Basement 2)", which point is 38202.791 metres North and 45496.323 metres East of the Singapore Land Authority SVY 21 Datum, the boundaries run along successive lines of coordinates approximately as follows:

Northing	Easting
38202.791	45496.323
38202.048	45498.072
38201.535	45497.854

THE	SCHEDULE -	continued
111L	SCHEDULE -	— commuea

First column	Second column	ı
The Authority	Protected Place	e
	38201.110	45498.853
	38199.730	45498.266
	38199.411	45499.016
	38194.402	45496.888
	38195.888	45493.391

to the point of commencement (Point B3).

(*d*) An area of about 27.498 square metres and bounded approximately as follows:

Commencing at Point B4 of the aforesaid "Changi Airport Passenger Terminal Building 1 (Basement 2)", which point is 38177.022 metres North and 45555.564 metres East of the Singapore Land Authority SVY 21 Datum, the boundaries run along successive lines of coordinates approximately as follows:

Northing	Easting
38177.022	45555.564
38176.318	45557.221
38176.829	45557.438
38176.047	45559.278
38169.145	45556.346
38170.630	45552.849
38177.022	45555.564
38176.318	45557.221
38176.829	45557.438
38176.047	45559.278
38169.145	45556.346
38170.630	45552.849

First column

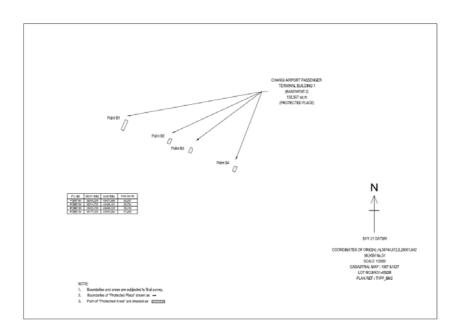
Second column

The Authority

Protected Place

to the point of commencement (Point B4).

The boundaries of "Changi Airport Passenger Terminal Building 1 (Basement 2)" referred to in sub-paragraphs (a) to (d) are more particularly delineated in the Survey Plan Ref. No. T1PP BM2 set out below.



First column

Second column

The Authority

Protected Place

Chief Executive Officer, Changi Airport Group (Singapore) Pte. Ltd. (3) Changi Airport Passenger Terminal Building 1 (Basement 1)

All that area comprised in part of Land Lot 4592N in Mukim No. 31 (Changi) occupied by "Changi Airport Passenger Terminal Building 1 (Basement 1)" containing:

First column

Second column

The Authority

Protected Place

(a) An area of about 56.886 square metres and bounded approximately as follows:

Commencing at Point C1 of the aforesaid "Changi Airport Passenger Terminal Building 1 (Basement 1)", which point is 38240.306 metres North and 45407.978 metres East of the Singapore Land Authority SVY 21 Datum, the boundaries run along successive lines of coordinates approximately as follows:

Northing	Easting
38240.306	45407.978
38238.820	45411.476
38231.932	45408.550
38225.042	45405.623
38226.528	45402.125
38233.418	45405.052

to the point of commencement (Point C1).

(b) An area of about 26.532 square metres and bounded approximately as follows:

Commencing at Point C2 of the aforesaid "Changi Airport Passenger Terminal Building 1 (Basement 1)", which point is 38214.904 metres North and 45467.483 metres East of the Singapore Land Authority SVY 21 Datum, the boundaries run along successive lines of coordinates approximately as follows:

Northing	Easting
38214.904	45467.483
38213.496	45470.796
38206.713	45467.915

First column

Second column

The Authority

Protected Place

38208.120

45464.601

to the point of commencement (Point C2).

(c) An area of about 26.532 square metres and bounded approximately as follows:

Commencing at Point C3 of the aforesaid "Changi Airport Passenger Terminal Building 1 (Basement 1)", which point is 38202.626 metres North and 45496.383 metres East of the Singapore Land Authority SVY 21 Datum, the boundaries run along successive lines of coordinates approximately as follows:

Northing	Easting
38202.626	45496.383
38201.219	45499.697
38194.435	45496.815
38195.843	45493.502

to the point of commencement (Point C3).

(*d*) An area of about 28.382 square metres and bounded approximately as follows:

Commencing at Point C4 of the aforesaid "Changi Airport Passenger Terminal Building 1 (Basement 1)", which point is 38177.498 metres North and 45555.787 metres East of the Singapore Land Authority SVY 21 Datum, the boundaries run along successive lines of coordinates approximately as follows:

Northing	Easting
38177.498	45555.787
38176.012	45559.285
38169.138	45556.364

First column

Second column

The Authority

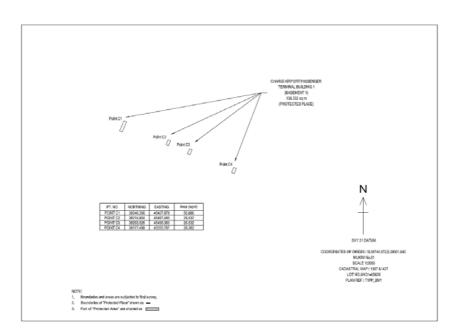
Protected Place

38170.624

45552.867

to the point of commencement (Point C4).

The boundaries of "Changi Airport Passenger Terminal Building 1 (Basement 1)" referred to in sub-paragraphs (a) to (d) are more particularly delineated in the Survey Plan Ref. No. T1PP_BM1 set out below.



First column

Second column

The Authority

Protected Place

Chief Executive Officer, Changi Airport Group (Singapore) Pte. (4) Changi Airport Passenger Terminal Building 1 (1st Storey)

Ltd.

First column

Second column

The Authority

Protected Place

All that area comprised in part of Land Lot 4592N in Mukim No. 31 (Changi) occupied by "Changi Airport Passenger Terminal Building 1 (1st Storey)" containing:

(a) An area of about 65418.431 square metres and bounded approximately as follows:

Commencing at Point D1 of the aforesaid "Changi Airport Passenger Terminal Building 1 (1st Storey)", which point is 38564.041 metres North and 45419.641 metres East of the Singapore Land Authority SVY 21 Datum, the boundaries run along successive lines of coordinates approximately as follows:

Northing	Easting
38564.041	45419.641
38493.062	45389.488
38492.280	45391.328
38482.365	45387.116
38483.147	45385.276
38394.005	45347.407
38393.542	45348.498
38388.388	45346.308
38388.650	45345.691
38333.044	45322.069
38336.256	45314.508
38339.485	45315.880
38340.195	45315.593
38342.040	45311.252
38341.753	45310.542
38338.516	45309.167

THE SCHEDULE — continued

First column		Second column
The Authority		Protected Place
	38337.806	45309.453
	38336.655	45312.162
	38228.071	45266.046
	38228.063	45266.064
	38221.338	45281.895
	38216.060	45279.653
	38214.189	45284.056
	38225.239	45288.750
	38229.319	45279.146
	38240.363	45283.838
	38241.521	45281.113
	38245.216	45282.683
	38243.892	45285.801
	38248.540	45287.776
	38247.916	45289.244
	38250.617	45290.391
	38247.328	45298.134
	38280.439	45312.200
	38279.952	45313.346
	38279.901	45313.324
	38278.408	45313.964
	38275.607	45320.558
	38276.183	45322.077
	38276.234	45322.099
	38275.753	45323.231
	38282.311	45326.017
	38280.506	45330.264

THE SCHEDULE — continued

First column		Second column
The Authority		Protected Place
	38278.229	45329.297
	38277.134	45331.874
	38274.787	45330.877
	38273.611	45333.645
	38274.425	45333.991
	38273.800	45335.463
	38270.293	45333.974
	38255.016	45369.936
	38255.797	45370.268
	38251.356	45380.721
	38209.748	45363.045
	38205.178	45373.802
	38201.858	45372.392
	38195.640	45387.031
	38194.360	45390.860
	38192.971	45395.181
	38188.176	45412.877
	38185.199	45424.673
	38183.379	45432.310
	38181.116	45441.670
	38178.251	45451.835
	38175.781	45459.609
	38175.083	45461.252
	38170.141	45459.152
	38169.711	45460.165
	38167.350	45459.162
	38165.808	45462.791

Informal Consolidation – version in force from 25/1/2022

THE	SCHED	III.E —	continued

First column	Seco	ond column
The Authority	Prot	ected Place
	38173.111	45465.893
	38171.499	45469.687
	38167.723	45468.083
	38167.287	45469.109
	38163.761	45467.611
	38162.242	45471.187
	38169.544	45474.289
	38168.397	45476.990
	38159.207	45493.244
	38153.355	45502.467
	38149.796	45508.009
	38143.374	45518.341
	38136.025	45530.487
	38133.304	45535.278
	38129.980	45541.668
	38124.548	45554.454
	38127.841	45555.853
	38122.526	45568.364
	38164.134	45586.040
	38159.651	45596.592
	38158.824	45596.241
	38143.571	45632.148
	38147.116	45633.654
	38146.491	45635.127
	38145.697	45634.789
	38144.521	45637.558
	38146.854	45638.549

THE SCHEDULE — continued

First column		Second column
The Authority		Protected Place
	38145.759	45641.126
	38148.014	45642.084
	38146.214	45646.322
	38139.703	45643.556
	38139.216	45644.702
	38139.143	45644.671
	38137.653	45645.309
	38134.854	45651.899
	38135.428	45653.415
	38135.501	45653.446
	38135.015	45654.592
	38094.692	45637.462
	38092.221	45643.279
	38088.396	45641.654
	38087.688	45643.322
	38084.526	45644.845
	38075.579	45641.044
	38075.091	45642.193
	38058.524	45635.155
	38060.878	45629.614
	38055.351	45627.266
	38057.700	45621.737
	38046.646	45617.041
	38045.354	45620.083
	38054.374	45623.914
	38051.516	45630.642
	38048.262	45629.260

THE SCHEDULE — continued

	20	
First column	Secon	d column
The Authority	Protec	eted Place
	38045.834	45634.976
	38041.886	45633.299
	38039.863	45638.060
	38173.994	45695.059
	38172.838	45697.782
	38173.124	45698.492
	38176.361	45699.868
	38177.071	45699.581
	38178.916	45695.239
	38178.629	45694.529
	38177.633	45694.106
	38180.643	45687.019
	38288.733	45732.937
	38289.515	45731.097
	38299.955	45735.532
	38299.173	45737.372
	38409.002	45784.029
	38433.474	45754.679
	38413.098	45746.023
	38412.870	45746.559
	38330.559	45711.592
	38330.084	45712.710
	38324.962	45710.534
	38325.437	45709.416
	38253.246	45678.748
	38252.771	45679.866
	38247.649	45677.690

THE SCHEDULE — continued

First column	Secon	nd column
The Authority	Protec	cted Place
	38248.124	45676.572
	38226.105	45667.218
	38264.804	45576.122
	38270.714	45578.633
	38319.768	45463.161
	38313.858	45460.650
	38352.788	45369.011
	38363.762	45373.673
	38364.173	45372.707
	38369.003	45374.758
	38368.592	45375.725
	38434.668	45403.795
	38435.132	45402.704
	38440.254	45404.881
	38439.791	45405.971
	38511.982	45436.639
	38512.445	45435.548
	38517.567	45437.724
	38517.104	45438.815
	38560.532	45457.264

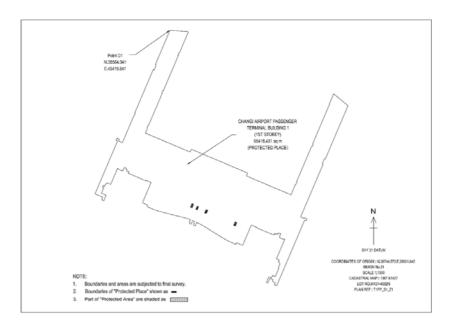
to the point of commencement (Point D1), which boundaries are more particularly delineated in the Survey Plan Ref. No. T1PP_S1_Z1 set out below.

First column

Second column

The Authority

Protected Place



(b) An area of about 111.866 square metres and bounded approximately as follows:

Commencing at Point D2 of the aforesaid "Changi Airport Passenger Terminal Building 1 (1st Storey)", which point is 38199.515 metres North and 45253.936 metres East of the Singapore Land Authority SVY 21 Datum, the boundaries run along successive lines of coordinates approximately as follows:

Northing	Easting
38199.515	45253.936
38199.526	45253.911
38193.585	45251.387
38192.798	45253.239
38190.536	45252.278
38190.556	45252.232

TITE	COTTED	TIT T	, • 1
IHH	SCHED) H	continued
	OCILLE	OLL	Communea

First column	Secon	d column
The Authority	Protec	eted Place
	38183.929	45249.417
	38183.910	45249.463
	38183.371	45249.234
	38181.064	45254.665
	38196.433	45261.193
	38199.515	45253.937

to the point of commencement (Point D2).

(c) An area of about 758.068 square metres and bounded approximately as follows:

Commencing at Point D3 of the aforesaid "Changi Airport Passenger Terminal Building 1 (1st Storey)", which point is 38156.514 metres North and 45235.652 metres East of the Singapore Land Authority SVY 21 Datum, the boundaries run along successive lines of coordinates approximately as follows:

Easting
45235.652
45212.198
45221.402
45226.094
45231.616
45236.308
45230.786
45241.108
45246.631
45248.507
45254.030
45255.901

First column

Second column

The Authority

Protected Place

to the point of commencement (Point D3).

(d) An area of about 166.848 square metres and bounded approximately as follows:

Commencing at Point D4 of the aforesaid "Changi Airport Passenger Terminal Building 1 (1st Storey)", which point is 38061.437 metres North and 45195.262 metres East of the Singapore Land Authority SVY 21 Datum, the boundaries run along successive lines of coordinates approximately as follows:

Northing	Easting
38061.437	45195.262
38046.080	45188.739
38042.170	45197.942
38057.527	45204.466

to the point of commencement (Point D4).

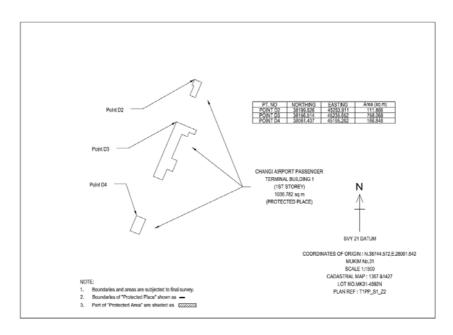
The boundaries of the areas in "Changi Airport Passenger Terminal Building 1 (1st Storey)" referred to in sub-paragraphs (b), (c) and (d) are more particularly delineated in the Survey Plan Ref. No. T1PP S1 Z2 set out below.

First column

Second column

The Authority

Protected Place



(e) An area of about 3024.505 square metres and bounded approximately as follows:

Commencing at Point D5 of the aforesaid "Changi Airport Passenger Terminal Building 1 (1st Storey)", which point is 38023.142 metres North and 45618.763 metres East of the Singapore Land Authority SVY 21 Datum, the boundaries run along successive lines of coordinates approximately as follows:

Northing	Easting
38023.142	45618.763
38018.747	45629.108
37861.231	45562.195
37867.955	45546.365
37873.584	45548.755
37875.460	45544.338

THE	SCHEDUL	E — continued

First column	Second	d column
The Authority	Protect	ted Place
3	37903.164	45556.107
3	37901.287	45560.524
3	37906.626	45562.792
3	37908.502	45558.374
3	37936.206	45570.143
3	37934.330	45574.561
3	37939.799	45576.885
3	37940.830	45574.457
3	37946.406	45576.826
3	37947.252	45574.833
3	37963.934	45581.920
3	37960.650	45589.651
3	37977.102	45596.640
3	37980.386	45588.909
3	37985.908	45591.255
3	37984.032	45595.673
3	37989.554	45598.019
3	37986.755	45604.609
3	38019.613	45618.567
3	38020.082	45617.463

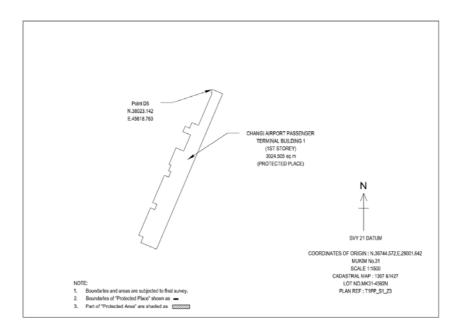
to the point of commencement (Point D5), which boundaries are more particularly delineated in the Survey Plan Ref. No. T1PP_S1_Z3 set out below.

First column

Second column

The Authority

Protected Place



First column

The Authority

Chief Executive Officer, Changi Airport Group (Singapore) Pte. Ltd. Second column

Protected Place

(5) Changi Airport Passenger Terminal Building 1 (2nd Storey)

All that area comprised in part of Land Lot 4592N in Mukim No. 31 (Changi) occupied by "Changi Airport Passenger Terminal Building 1 (2nd Storey)" containing:

(a) An area of about 74678.210 square metres and bounded approximately as follows:

Commencing at Point E1 of the aforesaid "Changi Airport Passenger Terminal Building 1 (2nd Storey)", which point is 38758.022 metres North and 45399.976 metres East of the Singapore Land Authority SVY 21 Datum, the

First column

Second column

The Authority

Protected Place

boundaries run along successive lines of coordinates approximately as follows:

Northing	Easting
38758.022	45399.976
38201.292	45499.817
38194.402	45496.890
38195.890	45493.388
38202.780	45496.314
38213.571	45470.912
38206.682	45467.985
38208.168	45464.487
38215.057	45467.414
38216.615	45463.746
38209.726	45460.820
38228.745	45444.900
38200.207	45463.615
38230.537	45447.970
38233.705	45440.511
38230.684	45439.228
38236.983	45424.400
38238.780	45425.164
38241.230	45419.396
38243.347	45420.296
38246.336	45413.261
38247.338	45412.467
38252.279	45414.566
38253.531	45411.618

THE SCHEDULE — continued

First column	Second column	
The Authority	Protected Place	
	38245.949	45408.397
	38242.542	45416.418
	38239.414	45415.089
	38239.095	45415.841
	38223.311	45409.136
	38224.849	45405.515
	38225.516	45405.798
	38227.001	45402.301
	38226.494	45402.085
	38227.293	45400.204
	38229.691	45401.223
	38228.892	45403.104
	38233.426	45405.030
	38240.363	45407.977
	38243.510	45400.568
	38238.828	45398.579
	38241.065	45393.314
	38244.167	45394.632
	38245.564	45391.344
	38247.209	45390.718
	38248.178	45388.439
	38247.486	45386.820
	38250.256	45380.299
	38251.901	45379.674
	38252.395	45378.511
	38251.483	45378.124
	38270.251	45333.945

THE SCHEDULE — continued

24

	THE SCHEDULE Communica	
First column	Second column	
The Authority	Protected Place	
	38271.080	45334.297
	38271.576	45333.128
	38271.512	45333.101
	38270.943	45331.601
	38271.669	45329.892
	38274.665	45331.165
	38276.006	45328.008
	38273.010	45326.735
	38273.736	45325.026
	38275.210	45324.394
	38275.275	45324.421
	38275.910	45322.927
	38253.744	45313.510
	38266.919	45282.497
	38268.100	45282.998
	38268.120	45282.952
	38268.887	45282.681
	38271.096	45283.619
	38271.433	45284.360
	38271.414	45284.406
	38273.622	45285.344
	38273.642	45285.298
	38274.409	45285.027
	38276.618	45285.965
	38276.955	45286.706
	38276.936	45286.752
	38279.145	45287.690

THE SCHEDULE — continued

First column	Second colum	n
The Authority	Protected Place	e
	38279.164	45287.644
	38279.932	45287.373
	38282.141	45288.311
	38282.478	45289.052
	38282.458	45289.098
	38284.667	45290.036
	38284.687	45289.990
	38285.454	45289.719
	38287.663	45290.657
	38288.000	45291.398
	38287.981	45291.444
	38290.190	45292.382
	38290.209	45292.336
	38290.976	45292.065
	38294.106	45293.394
	38294.443	45294.135
	38294.423	45294.181
	38296.632	45295.119
	38296.652	45295.073
	38297.419	45294.802
	38300.548	45296.131
	38300.886	45296.872
	38300.866	45296.918
	38303.075	45297.856
	38303.095	45297.810
	38303.862	45297.539
	38306.991	45298.868

THE SCHEDULE — continued

26

	THE SCHEDULE communica	
First column	Second column	
The Authority	Protected Place	
	38307.328	45299.609
	38307.309	45299.655
	38309.518	45300.593
	38309.537	45300.547
	38310.305	45300.276
	38313.434	45301.605
	38313.771	45302.346
	38313.752	45302.392
	38315.960	45303.330
	38315.980	45303.284
	38316.747	45303.013
	38319.877	45304.342
	38320.214	45305.083
	38320.194	45305.129
	38322.403	45306.067
	38322.423	45306.021
	38323.190	45305.749
	38326.319	45307.079
	38326.657	45307.820
	38326.637	45307.866
	38328.846	45308.804
	38328.866	45308.758
	38329.633	45308.486
	38331.842	45309.425
	38332.179	45310.166
	38332.159	45310.212
	38333.718	45310.874

THE SCHEDULE — continued

First column	Second column	
The Authority	Protected Place	
	38333.633	45311.075
	38336.492	45312.289
	38335.619	45314.343
	38339.485	45315.986
	38340.272	45315.668
	38340.559	45314.991
	38370.241	45327.600
	38369.515	45329.310
	38409.041	45346.102
	38406.549	45351.969
	38407.378	45352.321
	38407.038	45353.121
	38409.799	45354.294
	38410.139	45353.494
	38410.842	45353.793
	38412.054	45350.939
	38477.738	45378.843
	38476.526	45381.696
	38477.328	45382.037
	38476.991	45382.829
	38479.753	45384.002
	38480.089	45383.210
	38480.889	45383.549
	38482.990	45378.603
	38545.746	45405.263
	38544.544	45408.092
	38557.870	45413.754

THE SCHEDULE — continued

T		
First column	Second colu	mn
The Authority	Protected Pla	nce
	38556.854	45416.147
	38564.745	45419.499
	38565.132	45418.588
	38623.559	45411.425
	38623.211	45408.590
	38752.160	45392.796
	38752.594	45396.584
	38754.189	45396.396
	38754.697	45400.392

to the point of commencement (Point E1).

(b) An area of about 29.262 square metres and bounded approximately as follows:

Commencing at Point E2 of the aforesaid "Changi Airport Passenger Terminal Building 1 (2nd Storey)", which point is 38177.719 metres North and 45555.856 metres East of the Singapore Land Authority SVY 21 Datum, the boundaries run along successive lines of coordinates approximately as follows:

Northing	Easting
38177.719	45555.856
38170.632	45552.845
38169.146	45556.342
38176.233	45559.353

to the point of commencement (Point E2).

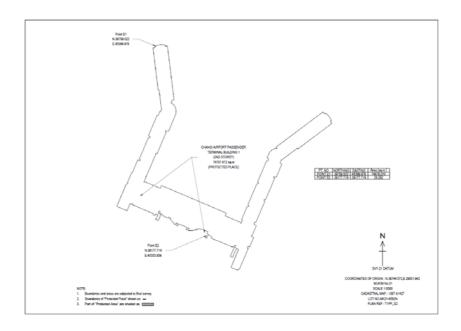
The boundaries of "Changi Airport Passenger Terminal Building 1 (2nd Storey)" referred to in sub-paragraphs (*a*) and (*b*) are more particularly delineated in the Survey Plan Ref. No. T1PP_S2 set out below.

First column

Second column

The Authority

Protected Place



First column

The Authority

Chief Executive Officer, Changi Airport Group (Singapore) Pte. Ltd. Second column

Protected Place

(6) Changi Airport Passenger Terminal Building 1 (3rd Storey)

All that area comprised in part of Land Lot 4592N in Mukim No. 31 (Changi) occupied by "Changi Airport Passenger Terminal Building 1 (3rd Storey)" containing:

(a) An area of about 24416.835 square metres and bounded approximately as follows:

Commencing at Point F1 of the aforesaid "Changi Airport Passenger Terminal Building 1 (3rd Storey)", which point is 38557.870 metres North and 45413.757 metres East of the Singapore Land Authority SVY 21 Datum, the boundaries run along successive lines of coordinates approximately as follows:

THE SCHEDULE — continued

First column	Second	d column
The Authority	Protec	ted Place
	Northing	Easting
	38557.870	45413.757
	38544.543	45408.095
	38545.745	45405.266
	38500.523	45386.055
	38501.105	45384.685
	38483.596	45377.247
	38481.411	45382.390
	38477.023	45380.526
	38478.319	45377.476
	38412.589	45349.553
	38411.293	45352.603
	38407.046	45350.799
	38409.621	45344.735
	38370.096	45327.944
	38370.501	45326.989
	38341.462	45314.653
	38342.840	45311.410
	38342.274	45310.008
	38338.552	45308.427
	38337.127	45309.002
	38335.932	45311.815
	38287.979	45291.444
	38287.999	45291.398
	38287.662	45290.657
	38285.453	45289.719
	38284.686	45289.991

TITE	COTTED	TIT T	, • 1
IHH	SCHED) H	continued
	OCILLE	OLL	Communea

First column	Second column	
The Authority	Protec	cted Place
	38284.666	45290.037
	38282.457	45289.098
	38282.477	45289.052
	38282.139	45288.312
	38279.931	45287.373
	38279.163	45287.645
	38279.144	45287.691
	38278.041	45287.222
	38275.661	45292.825
	38273.162	45291.763
	38271.640	45295.347
	38274.138	45296.409
	38270.350	45305.325
	38281.540	45310.079
	38283.968	45312.549
	38283.462	45313.740
	38282.316	45315.213
	38280.395	45317.968
	38278.724	45321.900
	38289.596	45326.519
	38288.658	45328.728
	38283.027	45326.336
	38281.265	45330.484
	38278.313	45329.230
	38275.383	45336.126
	38270.345	45333.986
	38256.425	45366.752

TITE	α	α	TIT T	,• 1
1 11 11	•	гныг		— continued
11112	.,	CHED	$\omega_{\rm LL}$	— сопинива

32

	THE SCHEDULE	Commuca	
First column	Sec	Second column	
The Authority	Pro	tected Place	
	38259.347	45367.993	
	38254.489	45379.429	
	38251.150	45378.011	
	38244.200	45394.371	
	38234.037	45390.053	
	38236.166	45385.042	
	38208.823	45373.426	
	38199.571	45395.208	
	38212.456	45400.681	
	38207.765	45411.726	
	38220.649	45417.198	
	38208.100	45446.742	
	38247.462	45463.463	
	38244.587	45470.230	
	38256.065	45475.106	
	38268.364	45446.154	
	38273.776	45444.748	
	38273.642	45444.248	
	38282.337	45441.922	
	38282.599	45442.902	
	38291.972	45440.501	
	38292.177	45441.299	
	38294.670	45440.660	
	38295.600	45441.056	
	38295.649	45440.941	
	38298.717	45442.244	
	38300.166	45438.831	

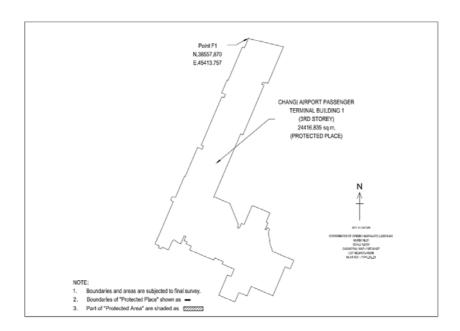
THE SCHEDULE — continued

First column	Second	d column
The Authority	Protect	ted Place
	38297.366	45437.642
	38297.969	45436.223
	38307.055	45440.083
	38308.131	45437.551
	38320.509	45442.809
	38330.725	45418.761
	38304.666	45407.691
	38306.228	45404.013
	38300.257	45401.476
	38300.322	45401.322
	38299.842	45399.966
	38299.750	45399.927
	38300.055	45399.211
	38300.653	45399.465
	38300.966	45398.729
	38301.700	45399.041
	38301.778	45398.857
	38304.207	45399.889
	38305.522	45399.358
	38305.634	45399.636
	38332.691	45388.713
	38332.579	45388.435
	38333.534	45388.050
	38342.076	45367.941
	38341.425	45366.327
	38428.186	45403.185
	38426.882	45406.255

THE SCHEDULE — continued

First column	Second column	
The Authority	Protec	ted Place
	38494.043	45434.786
	38495.347	45431.716
	38498.109	45432.889
	38496.804	45435.959
	38497.917	45436.432
	38496.436	45439.919
	38546.365	45461.130
	38556.842	45416.176

to the point of commencement (Point F1), which boundaries are more particularly delineated in the Survey Plan Ref. No. T1PP_S3_Z1 set out below.



(b) An area of about 24165.778 square metres and bounded approximately as follows:

First column

Second column

The Authority

Protected Place

Commencing at Point F2 of the aforesaid "Changi Airport Passenger Terminal Building 1 (3rd Storey)", which point is 38413.386 metres North and 45744.630 metres East of the Singapore Land Authority SVY 21 Datum, the boundaries run along successive lines of coordinates approximately as follows:

Northing	Easting
38413.386	45744.630
38400.738	45780.951
38400.122	45782.400
38398.843	45781.857
38396.860	45786.526
38356.477	45769.371
38357.900	45766.021
38356.787	45765.548
38357.394	45764.118
38354.601	45762.932
38353.249	45766.112
38286.687	45737.836
38288.000	45734.746
38284.644	45733.321
38283.332	45736.411
38217.039	45708.248
38218.343	45705.178
38211.141	45702.119
38208.410	45708.548
38179.556	45696.290

TIIL	COHEDINI	74:1
$_{\rm I}$ H $_{\rm L}$	SCHEDULE	t — continued

First column	Second column	
The Authority	Protect	ed Place
	38177.895	45700.199
	38176.340	45700.827
	38172.465	45699.181
	38171.828	45697.601
	38171.276	45697.367
	38170.431	45699.356
	38163.620	45696.463
	38165.692	45691.585
	38125.231	45674.396
	38125.222	45674.418
	38124.502	45674.673
	38122.336	45673.753
	38122.019	45673.057
	38122.052	45672.981
	38119.733	45671.995
	38119.700	45672.072
	38118.980	45672.327
	38116.814	45671.407
	38116.497	45670.712
	38116.530	45670.635
	38114.210	45669.649
	38114.178	45669.726
	38113.457	45669.981
	38111.291	45669.061
	38110.975	45668.366
	38111.007	45668.289
	38108.688	45667.303

TITE	COTTER	AT IT IT	, • 1
1 11 11	SCHED) H	continued
	SCHEL		Communea

	THE SCHEDULE	commuca
First column	S	econd column
The Authority	P	rotected Place
	38108.655	45667.380
	38107.935	45667.635
	38105.769	45666.715
	38105.452	45666.020
	38105.485	45665.943
	38103.166	45664.957
	38103.133	45665.034
	38102.412	45665.289
	38100.246	45664.369
	38099.930	45663.674
	38099.963	45663.597
	38097.643	45662.611
	38097.610	45662.688
	38096.890	45662.943
	38094.724	45662.023
	38094.408	45661.328
	38094.440	45661.251
	38092.121	45660.265
	38092.088	45660.342
	38091.368	45660.597
	38089.202	45659.677
	38088.885	45658.982
	38088.918	45658.905
	38086.598	45657.919
	38086.566	45657.996
	38085.845	45658.251
	38083.679	45657.331

THE SCHEDULE — continued

First column	Second	column
The Authority	Protecte	ed Place
	38083.363	45656.636
	38083.395	45656.559
	38081.076	45655.573
	38081.043	45655.650
	38080.323	45655.905
	38078.157	45654.985
	38077.840	45654.290
	38077.873	45654.213
	38075.554	45653.227
	38075.521	45653.304
	38074.801	45653.559
	38072.635	45652.639
	38072.318	45651.944
	38072.351	45651.867
	38071.191	45651.374
	38078.812	45633.436
	38135.992	45657.727
	38139.081	45650.456
	38143.681	45652.410
	38148.060	45642.102
	38145.761	45641.125
	38146.856	45638.548
	38144.677	45637.623
	38146.476	45633.389
	38143.607	45632.170
	38157.515	45599.432
	38160.505	45600.702

THE SCHEDULE — continued

	2	
First column	Second	d column
The Authority	Protec	ted Place
	38165.342	45589.317
	38188.913	45599.330
	38193.641	45588.196
	38170.579	45578.399
	38175.036	45567.906
	38179.744	45569.906
	38181.416	45565.969
	38186.933	45568.313
	38191.320	45557.987
	38193.160	45558.769
	38195.233	45553.891
	38193.389	45553.108
	38207.353	45520.260
	38219.963	45525.616
	38220.383	45524.625
	38221.987	45525.306
	38204.672	45566.064
	38216.350	45571.024
	38228.643	45564.074
	38225.300	45558.040
	38225.474	45557.943
	38222.742	45553.096
	38239.091	45514.609
	38261.070	45523.946
	38247.561	45555.748
	38248.911	45558.882
	38254.366	45561.200

TITE	$\alpha \alpha 1$	TIT T	1
	\ 1	 	continued
11112	17(7)	ULE	— continued

40

	1112 201122 022 00	
First column	Secon	d column
The Authority	Protec	eted Place
	38265.905	45534.036
	38278.071	45539.205
	38276.695	45542.444
	38279.485	45543.630
	38258.308	45593.480
	38256.760	45592.822
	38246.569	45616.811
	38237.915	45613.135
	38217.877	45660.303
	38216.185	45660.986
	38226.460	45665.351
	38227.803	45662.191
	38268.418	45679.444
	38267.122	45682.495
	38270.794	45684.055
	38272.090	45681.004
	38338.336	45709.146
	38337.040	45712.197
	38340.605	45713.711
	38341.901	45710.661
	38407.506	45738.531
	38406.210	45741.581

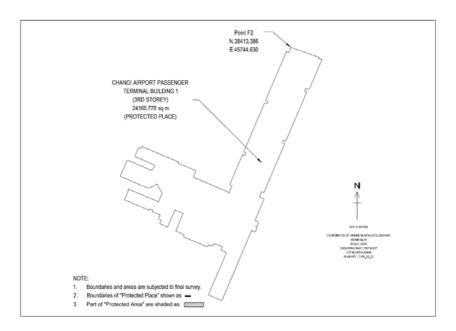
to the point of commencement (Point F2), which boundaries are more particularly delineated in the Survey Plan Ref. No. T1PP_S3_Z2 set out below.

First column

Second column

The Authority

Protected Place



(c) An area of about 28.386 square metres and bounded approximately as follows:

Commencing at Point F3 of the aforesaid "Changi Airport Passenger Terminal Building 1 (3rd Storey)", which point is 38215.042 metres North and 45467.415 metres East of the Singapore Land Authority SVY 21 Datum, the boundaries run along successive lines of coordinates approximately as follows:

Northing	Easting
38215.042	45467.415
38206.680	45467.991
38208.166	45464.494
38213.556	45470.912

to the point of commencement (Point F3).

First column

Second column

The Authority

Protected Place

(d) An area of about 28.386 square metres and bounded approximately as follows:

Commencing at Point F4 of the aforesaid "Changi Airport Passenger Terminal Building 1 (3rd Storey)", which point is 38202.764 metres North and 45496.315 metres East of the Singapore Land Authority SVY 21 Datum, the boundaries run along successive lines of coordinates approximately as follows:

Northing	Easting
38202.764	45496.315
38195.889	45493.394
38194.403	45496.892
38201.278	45499.813

to the point of commencement (Point F4).

(e) An area of about 28.386 square metres and bounded approximately as follows:

Commencing at Point F5 of the aforesaid "Changi Airport Passenger Terminal Building 1 (3rd Storey)", which point is 38177.506 metres North and 45555.773 metres East of the Singapore Land Authority SVY 21 Datum, the boundaries run along successive lines of coordinates approximately as follows:

Northing	Easting
38177.506	45555.773
38176.020	45559.270
38169.145	45556.349
38170.631	45552.852

to the point of commencement (Point F5).

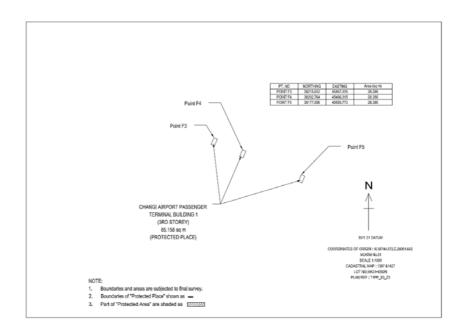
First column

Second column

The Authority

Protected Place

The boundaries of the areas in "Changi Airport Passenger Terminal Building 1 (3rd Storey)" referred to in sub-paragraphs (c), (d) and (e) are more particularly delineated in the Survey Plan Ref. No. T1PP S3 Z3 set out below.



First column

The Authority

Chief Executive Officer, Changi Airport Group (Singapore) Pte. Ltd. Second column

Protected Place

(7) Changi Airport Passenger Terminal Building 1 (4th Storey)

All that area comprised in part of Land Lot 4592N in Mukim No. 31 (Changi) occupied by "Changi Airport Passenger Terminal Building 1 (4th Storey)" containing:

(a) An area of about 21148.097 square metres and bounded approximately as follows:

First column

Second column

The Authority

Protected Place

Commencing at Point G1 of the aforesaid "Changi Airport Passenger Terminal Building 1 (4th Storey)", which point is 38318.948 metres North and 45356.824 metres East of the Singapore Land Authority SVY 21 Datum, the boundaries run along successive lines of coordinates approximately as follows:

Northing	Easting
38318.948	45356.824
38310.273	45377.245
38309.499	45376.916
38296.598	45407.285
38300.356	45408.881
38299.381	45411.174
38306.964	45414.403
38273.862	45492.326
38266.446	45489.175
38252.629	45521.702
38260.044	45524.852
38226.942	45602.774
38219.356	45599.552
38218.384	45601.839
38214.627	45600.243
38201.720	45630.625
38202.494	45630.954
38193.831	45651.346
38174.359	45697.181

THE SCHEDULE — continued

	THE SCHEDULE	Commuca	
First column		Second column	
The Authority		Protected Place	
		38055.753	45646.796
		38065.896	45622.919
		38070.759	45625.061
		38069.945	45626.977
		38073.074	45628.306
		38074.638	45624.624
		38077.077	45625.660
		38077.441	45624.804
		38078.089	45624.542
		38080.233	45625.452
		38080.485	45626.077
		38079.489	45628.423
		38128.580	45649.277
		38132.297	45650.856
		38137.693	45638.148
		38136.336	45637.572
		38136.018	45636.785
		38136.956	45634.576
		38137.612	45634.311
		38139.147	45634.963
		38163.982	45576.503
		38181.179	45583.808
		38261.567	45394.577
		38247.178	45388.464
		38244.810	45394.038
		38241.861	45392.786
		38269.028	45328.836

THE SCHEDULE —	continued	
----------------	-----------	--

First column	Second colum	n
The Authority	Protected Plac	e
	38272.824	45330.449
	38271.913	45332.593
	38278.153	45335.244
	38276.624	45338.844

to the point of commencement (Point G1).

(b) An area of about 55.307 square metres and bounded approximately as follows:

Commencing at Point G2 of the aforesaid "Changi Airport Passenger Terminal Building 1 (4th Storey)", which point is 38240.319 metres North and 45407.988 metres East of the Singapore Land Authority SVY 21 Datum, the boundaries run along successive lines of coordinates approximately as follows:

Northing	Easting
38240.319	45407.988
38238.827	45411.499
38231.924	45408.566
38225.481	45405.829
38226.972	45402.318
38233.416	45405.056

to the point of commencement (Point G2).

(c) An area of about 28.720 square metres and bounded approximately as follows:

Commencing at Point G3 of the aforesaid "Changi Airport Passenger Terminal Building 1 (4th Storey)", which point is 38215.112 metres North

First column

The Authority

Second column

Protected Place

and 45467.341 metres East of the Singapore Land Authority SVY 21 Datum, the boundaries run along successive lines of coordinates approximately as follows:

Northing	Easting
38215.112	45467.341
38208.209	45464.409
38206.712	45467.933
38213.615	45470.866

to the point of commencement (Point G3).

(d) An area of about 28.449 square metres and bounded approximately as follows:

Commencing at Point G4 of the aforesaid "Changi Airport Passenger Terminal Building 1 (4th Storey)", which point is 38202.787 metres North and 45496.362 metres East of the Singapore Land Authority SVY 21 Datum, the boundaries run along successive lines of coordinates approximately as follows:

Northing	Easting
38202.787	45496.362
38201.301	45499.860
38194.412	45496.933
38195 898	45493 435

to the point of commencement (Point G4).

(e) An area of about 28.007 square metres and bounded approximately as follows:

First column

The Authority

Second column

Protected Place

Commencing at Point G5 of the aforesaid "Changi Airport Passenger Terminal Building 1 (4th Storey)", which point is 38177.583 metres North and 45555.709 metres East of the Singapore Land Authority SVY 21 Datum, the boundaries run along successive lines of coordinates approximately as follows:

Northing	Easting
38177.583	45555.709
38176.094	45559.213
38169.325	45556.338
38170.814	45552.833

to the point of commencement (Point G5).

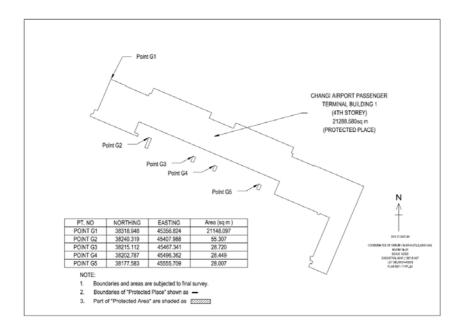
The boundaries of "Changi Airport Passenger Terminal Building 1 (4th Storey)" referred to in sub-paragraphs (a) to (e) are more particularly delineated in the Survey Plan Ref. No. T1PP S4 set out below.

First column

Second column

The Authority

Protected Place



First column

The Authority

Chief Executive Officer, Changi Airport Group (Singapore) Pte. Ltd. Second column

Protected Place

(8) Changi Airport Passenger Terminal Building 1 (5th Storey)

All that area comprised in part of Land Lot 4592N in Mukim No. 31 (Changi) occupied by "Changi Airport Passenger Terminal Building 1 (5th Storey)" containing an area of about 9737.837 square metres and bounded approximately as follows:

Commencing at Point H of the aforesaid "Changi Airport Passenger Terminal Building 1 (5th Storey)", which point is 38263.613 metres North and 45393.754 metres East of the Singapore Land Authority SVY 21 Datum, the

THE SCHEDULE — continued

50

First column Second column

The Authority Protected Place

boundaries run along successive lines of coordinates approximately as follows:

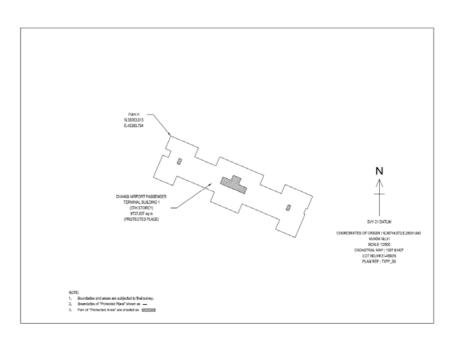
*
Easting
45393.754
45386.413
45393.984
45390.377
45382.806
45370.001
45396.462
45401.936
45452.787
45447.313
45484.819
45490.293
45541.145
45535.668
45562.132
45575.542
45573.755
45576.757
45578.544
45585.885
45548.499
45543.284
45514.522
45519.737

THE SCHEDULE — continued

First column	Second column		
The Authority	Protecte	Protected Place	
	38235.463	45460.017	
	38223.189	45454.803	
	38235.407	45426.041	
	38247.682	45431.255	

to the point of commencement (Point H).

The boundaries of "Changi Airport Passenger Terminal Building 1 (5th Storey)" are more particularly delineated in the Survey Plan Ref. No. T1PP S5 set out below.



First column

Second column

The Authority

Protected Place

Chief Executive Officer, Changi Airport Group (Singapore) Pte. Ltd. (9) Changi Airport Passenger Terminal Building 1 (6th Storey)

52

First column

Second column

The Authority

Protected Place

All that area comprised in part of Land Lot 4592N in Mukim No. 31 (Changi) occupied by "Changi Airport Passenger Terminal Building 1 (6th Storey)" containing an area of about 3893.470 square metres and bounded approximately as follows:

Commencing at Point J of the aforesaid "Changi Airport Passenger Terminal Building 1 (6th Storey)", which point is 38247.449 metres North and 45402.071 metres East of the Singapore Land Authority SVY 21 Datum, the boundaries run along successive lines of coordinates approximately as follows:

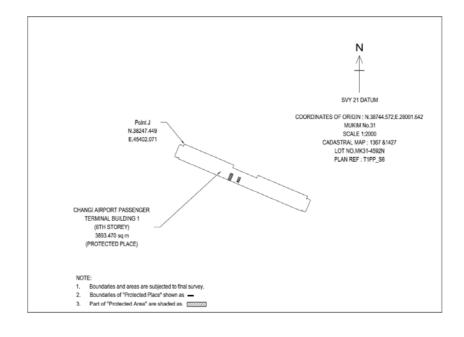
Northing	Easting
38247.449	45402.071
38243.906	45400.566
38245.479	45399.930
38246.789	45396.847
38246.154	45395.273
38231.612	45389.096
38230.038	45389.731
38228.728	45392.814
38229.363	45394.388
38227.661	45393.665
38199.204	45460.652
38197.706	45464.177
38156.969	45560.072
38158.671	45560.795
38157.098	45561.430
38155.788	45564.514

THE SCHEDULE — continued

First column	Second	column
The Authority	Protected Place	
	38156.423	45566.087
	38170.965	45572.265
	38172.539	45571.630
	38173.849	45568.546
	38173.214	45566.973
	38176.757	45568.478
	38205.214	45501.491
	38201.588	45499.951
	38215.367	45467.518
	38218.992	45469.058

to the point of commencement (Point J).

The boundaries of "Changi Airport Passenger Terminal Building 1 (6th Storey)" are more particularly delineated in the Survey Plan Ref. No. T1PP S6 set out below.



Made on 23 June 2015.

LEO YIP

Permanent Secretary, Ministry of Home Affairs, Singapore.

[MHA (PS) 12/2/06 TF 4; AG/LLRD/SL/256/2010/1 Vol. 10]