First published in the Government Gazette, Electronic Edition, on 8th August 2014 at 5:00 pm.

### No. S 532

# PROTECTED AREAS AND PROTECTED PLACES ACT (CHAPTER 256)

# PROTECTED PLACES (NO. 6) ORDER 2014

#### ARRANGEMENT OF PARAGRAPHS

## Paragraph

- 1. Citation and commencement
- 2. Premises declared to be protected places The Schedule

In exercise of the powers conferred by section 5(1) of the Protected Areas and Protected Places Act, the Minister for Home Affairs hereby makes the following Order:

#### Citation and commencement

1. This Order may be cited as the Protected Places (No. 6) Order 2014 and shall come into operation on 8 August 2014.

# Premises declared to be protected places

2. The premises described in the second column of the Schedule are hereby declared to be protected places for the purposes of the Act, and no person shall be in those premises unless he is in possession of a pass-card or permit issued by the authority specified in the first column of the Schedule or has received the permission of an authorised officer on duty at the premises to enter the premises.

#### THE SCHEDULE

First column Second column

The Authority Protected Place

Managing Director, (1) Eunos Flyover 66kV Sub Station. SP PowerGrid Ltd

First column

Second column

The Authority

Protected Place

All that area comprised in Lot 6720M in MK23 along Jalan Eunos, occupied by "Eunos Flyover 66kV Sub Station" containing an area of about 3363.2 square metres and bounded approximately as follows:

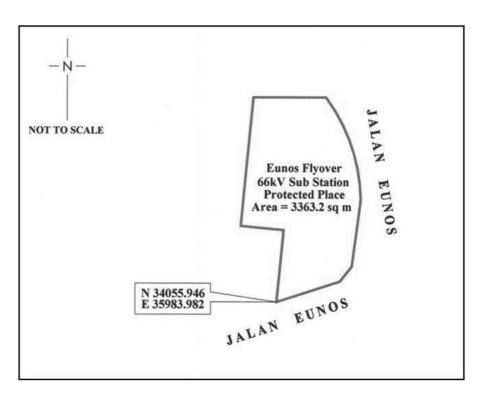
Commencing at the corner of the aforesaid "Eunos Flyover 66kV Sub Station" which point is 34055.946 metres North and 35983.982 metres East of the Singapore Land Authority SVY 21 Datum, the boundaries run along successive lines of co-ordinates approximately follows:

| Northing  | Easting   |
|-----------|-----------|
| 34055.946 | 35983.982 |
| 34064.776 | 36011.293 |
| 34071.181 | 36016.449 |
| 34098.236 | 36020.088 |
| 34100.366 | 36020.296 |
| 34106.673 | 36019.895 |
| 34113.313 | 36018.883 |
| 34119.838 | 36017.292 |
| 34126.199 | 36015.135 |
| 34132.346 | 36012.429 |
| 34138.232 | 36009.195 |
| 34143.813 | 36005.456 |
| 34144.213 | 36005.134 |
| 34144.191 | 35973.813 |
| 34126.241 | 35972.079 |

THE SCHEDULE — continued

| First column  | Second column |                 |  |
|---------------|---------------|-----------------|--|
| The Authority | Protecte      | Protected Place |  |
|               | 34108.293     | 35970.338       |  |
|               | 34088.763     | 35968.457       |  |
|               | 34086.984     | 35986.928       |  |
|               | 34083.800     | 35986.683       |  |
|               | 34070.043     | 35985.386       |  |

The boundaries of "Eunos Flyover 66kV Sub Station" are more particularly delineated on the Survey Plan set out below.



First column

Second column

The Authority

Protected Place

Managing Director, SP PowerGrid Ltd (2) Tampines Logistics 66kV Sub Station.

All that area comprised in Lot 782W in MK30 along Tampines Road, occupied by "Tampines Logistics 66kV Sub Station" containing an area of about 2777.1 square metres and bounded approximately as follows:

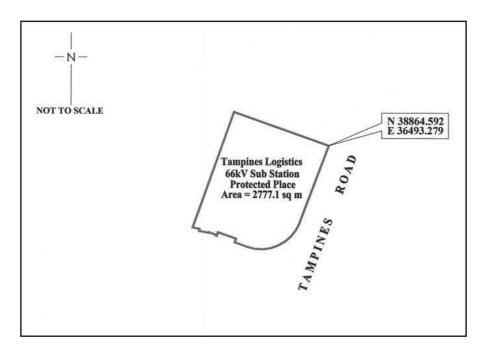
Commencing at the corner of the aforesaid "Tampines Logistics 66kV Sub Station" which point is 38864.592 metres North and 36493.279 metres East of the Singapore Land Authority SVY 21 Datum, the boundaries run along successive lines of co-ordinates approximately as follows:

| Northing  | Easting   |
|-----------|-----------|
| 38864.592 | 36493.279 |
| 38848.194 | 36487.121 |
| 38837.242 | 36482.983 |
| 38829.404 | 36480.074 |
| 38827.049 | 36479.184 |
| 38823.577 | 36477.472 |
| 38820.501 | 36475.124 |
| 38817.934 | 36472.226 |
| 38815.973 | 36468.889 |
| 38814.692 | 36465.236 |
| 38814.139 | 36461.405 |
| 38814.334 | 36457.539 |
| 38815.270 | 36453.783 |
| 38817.444 | 36447.762 |
| 38819.210 | 36448.364 |

THE SCHEDULE — continued

| First column  | Second column |                 |  |
|---------------|---------------|-----------------|--|
| The Authority | Protect       | Protected Place |  |
|               | 38822.334     | 36439.608       |  |
|               | 38820.571     | 36439.003       |  |
|               | 38820.643     | 36438.783       |  |
|               | 38821.008     | 36438.900       |  |
|               | 38822.370     | 36435.125       |  |
|               | 38822.045     | 36435.019       |  |
|               | 38822.946     | 36430.419       |  |
|               | 38823.979     | 36430.643       |  |
|               | 38824.631     | 36427.349       |  |
|               | 38880.942     | 36447.280       |  |

The boundaries of "Tampines Logistics 66kV Sub Station" are more particularly delineated on the Survey Plan set out below.



First column

Second column

The Authority

Protected Place

Managing Director, SP PowerGrid Ltd (3) Toh Guan 66kV Sub Station.

All that area comprised in Lots 8644V, 8645P(PT) and 8278K(PT) in MK05 along Toh Guan Road, occupied by "Toh Guan 66kV Sub Station" containing an area of about 3624.3 square metres and bounded approximately as follows:

Commencing at the corner of the aforesaid "Toh Guan 66kV Sub Station" which point is 35851.153 metres North and 18555.042 metres East of the Singapore Land Authority SVY 21 Datum, the boundaries run along successive lines of co-ordinates approximately as follows:

| Northing  | Easting   |
|-----------|-----------|
| 35851.153 | 18555.042 |
| 35848.214 | 18554.871 |
| 35843.249 | 18554.527 |
| 35834.998 | 18554.009 |
| 35826.808 | 18552.920 |
| 35820.542 | 18552.056 |
| 35815.337 | 18551.351 |
| 35809.704 | 18550.665 |
| 35802.445 | 18549.796 |
| 35797.552 | 18549.217 |
| 35794.670 | 18548.953 |
| 35790.849 | 18548.683 |
| 35787.764 | 18548.426 |
| 35783.765 | 18548.125 |
| 35780.816 | 18547.873 |

THE SCHEDULE — continued

| First column  | Second column   |           |
|---------------|-----------------|-----------|
| The Authority | Protected Place |           |
|               | 35778.403       | 18547.710 |
|               | 35774.830       | 18547.480 |
|               | 35771.189       | 18547.308 |
|               | 35767.151       | 18547.132 |
|               | 35764.033       | 18547.010 |
|               | 35760.470       | 18546.861 |
|               | 35756.845       | 18546.731 |
|               | 35754.382       | 18546.746 |
|               | 35750.002       | 18546.840 |
|               | 35744.737       | 18546.987 |
|               | 35738.692       | 18547.145 |
|               | 35733.490       | 18547.257 |
|               | 35727.662       | 18547.372 |
|               | 35724.170       | 18547.542 |
|               | 35724.860       | 18531.887 |
|               | 35725.393       | 18520.327 |
|               | 35726.000       | 18507.188 |
|               | 35726.654       | 18493.724 |
|               | 35728.874       | 18494.421 |
|               | 35729.967       | 18494.758 |
|               | 35736.056       | 18496.771 |
|               | 35737.695       | 18497.354 |
|               | 35742.328       | 18498.990 |
|               | 35747.426       | 18500.827 |
|               | 35752.989       | 18502.863 |
|               | 35755.780       | 18503.972 |
|               | 35759.815       | 18505.654 |

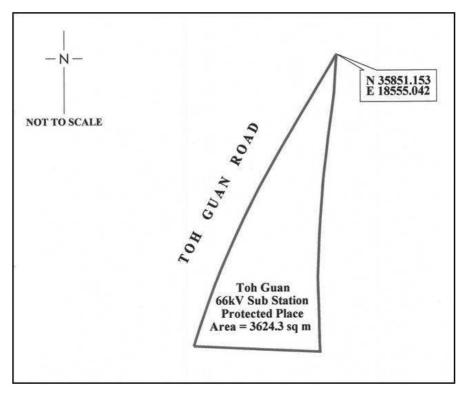
8

| First column  | Second column   |           |
|---------------|-----------------|-----------|
| The Authority | Protected Place |           |
|               | 35764.223       | 18507.560 |
|               | 35768.409       | 18509.354 |
|               | 35773.115       | 18511.477 |
|               | 35777.504       | 18513.529 |
|               | 35782.128       | 18515.697 |
|               | 35784.156       | 18516.728 |
|               | 35790.047       | 18519.693 |
|               | 35794.002       | 18521.727 |
|               | 35798.299       | 18524.106 |
|               | 35802.448       | 18526.400 |
|               | 35806.606       | 18528.722 |
|               | 35811.198       | 18531.358 |
|               | 35815.065       | 18533.594 |
|               | 35818.686       | 18535.698 |
|               | 35822.882       | 18538.193 |
|               | 35827.308       | 18540.829 |
|               | 35832.723       | 18544.101 |
|               | 35837.120       | 18546.745 |
|               | 35841.085       | 18549.135 |
|               | 35845.571       | 18551.827 |

to the point of commencement.

The boundaries of "Toh Guan 66kV Sub Station" are more particularly delineated on the Survey Plan set out below.

THE SCHEDULE — continued



First column

The Authority

Managing Director, SP PowerGrid Ltd Second column

Protected Place

(4) Woodlands Height 66kV Sub Station.

All that area comprised in Lot 6076T in MK13 along Woodlands Height, occupied by "Woodlands Height 66kV Sub Station" containing an area of about 2869.1 square metres and bounded approximately as follows:

Commencing at the corner of the aforesaid "Woodlands Height 66kV Sub Station" which point is 45767.464 metres North and 24324.795 metres East of the Singapore Land Authority SVY 21 Datum, the boundaries run along successive lines of co-ordinates approximately as follows:

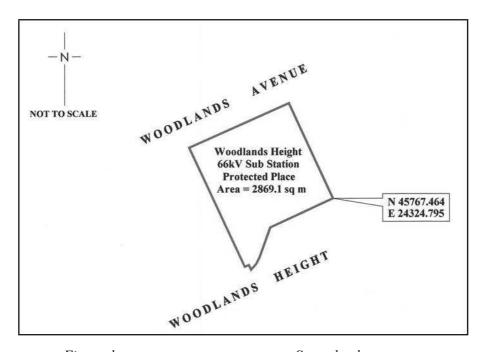
Northing

Easting

THE SCHEDULE — continued

| First column  | Second column |                 |  |
|---------------|---------------|-----------------|--|
| The Authority | Protect       | Protected Place |  |
|               | 45767.464     | 24324.795       |  |
|               | 45753.390     | 24294.383       |  |
|               | 45738.803     | 24289.135       |  |
|               | 45735.530     | 24287.442       |  |
|               | 45732.887     | 24285.056       |  |
|               | 45735.114     | 24283.978       |  |
|               | 45734.332     | 24282.021       |  |
|               | 45792.032     | 24255.281       |  |
|               | 45813.632     | 24303.561       |  |

The boundaries of "Woodlands Height 66kV Sub Station" are more particularly delineated on the Survey Plan set out below.



First column

Second column

The Authority

#### Protected Place

Managing Director, SP PowerGrid Ltd (5) Bukit Batok Crescent 66kV Sub Station.

All that area comprised in Lot 7741L in MK05 along Bukit Batok Crescent, occupied by "Bukit Batok Crescent 66kV Sub Station" containing an area of about 1428.2 square metres and bounded approximately as follows:

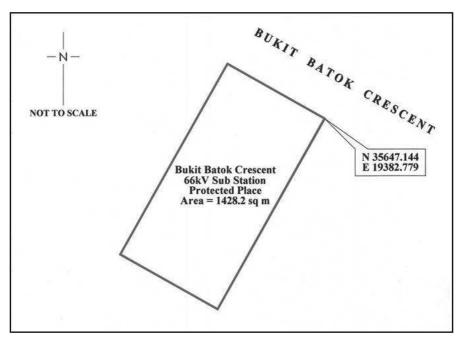
Commencing at the corner of the aforesaid "Bukit Batok Crescent 66kV Sub Station" which point is 35647.144 metres North and 19382.779 metres East of the Singapore Land Authority SVY 21 Datum, the boundaries run along successive lines of co-ordinates approximately as follows:

| Northing  | Easting   |
|-----------|-----------|
| 35647.144 | 19382.779 |
| 35601.039 | 19356.853 |
| 35614.281 | 19333.322 |
| 35660.377 | 19359.246 |

to the point of commencement.

The boundaries of "Bukit Batok Crescent 66kV Sub Station" are more particularly delineated on the Survey Plan set out below.

THE SCHEDULE — continued



First column

The Authority

Managing Director, SP PowerGrid Ltd Second column

Protected Place

(6) Tembusu Crescent 66kV Sub Station.

All that area comprised in Lot 1114N in MK34 along Tembusu Crescent, occupied by "Tembusu Crescent 66kV Sub Station" containing an area of about 3081.2 square metres and bounded approximately as follows:

Commencing at the corner of the aforesaid "Tembusu Crescent 66kV Sub Station" which point is 28811.185 metres North and 10603.320 metres East of the Singapore Land Authority SVY 21 Datum, the boundaries run along successive lines of co-ordinates approximately as follows:

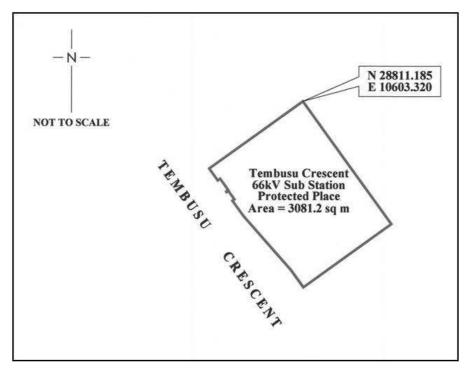
| Northing  | Easting   |
|-----------|-----------|
| 28811.185 | 10603.320 |
| 28758.848 | 10641.015 |

THE SCHEDULE — continued

| First column  | Second column |                 |  |
|---------------|---------------|-----------------|--|
| The Authority | Protecte      | Protected Place |  |
|               | 28744.496     | 10621.087       |  |
|               | 28731.899     | 10603.641       |  |
|               | 28739.412     | 10598.204       |  |
|               | 28762.196     | 10578.147       |  |
|               | 28768.738     | 10573.391       |  |
|               | 28769.336     | 10574.239       |  |
|               | 28772.953     | 10571.644       |  |
|               | 28772.431     | 10570.911       |  |
|               | 28772.667     | 10570.752       |  |
|               | 28773.270     | 10571.600       |  |
|               | 28778.129     | 10568.086       |  |
|               | 28777.419     | 10567.145       |  |
|               | 28782.484     | 10563.472       |  |

The boundaries of "Tembusu Crescent 66kV Sub Station" are more particularly delineated on the Survey Plan set out below.

THE SCHEDULE — continued



Made on 5 August 2014.

TAN TEE HOW
Permanent Secretary,
Ministry of Home Affairs,
Singapore.

[MHA (PS) 12/2/02 TF 5; CP/C/198/39 V29; AG/LLRD/SL/256/2010/1 Vol. 8]