First published in the Government Gazette, Electronic Edition, on 12th February 2016 at 5:00 pm.

No. S 65

PROTECTED AREAS AND PROTECTED PLACES ACT (CHAPTER 256)

PROTECTED PLACES ORDER 2016

ARRANGEMENT OF PARAGRAPHS

Paragraph

- 1. Citation and commencement
- 2. Premises declared to be protected places The Schedule

In exercise of the powers conferred by section 5(1) of the Protected Areas and Protected Places Act, the Minister for Home Affairs makes the following Order:

Citation and commencement

1. This Order is the Protected Places Order 2016 and comes into operation on 12 February 2016.

Premises declared to be protected places

- **2.**—(1) The premises described in the second column of the Schedule are declared to be protected places for the purposes of the Act.
- (2) No person may enter or remain in those premises unless the person
 - (a) is in possession of a pass-card or permit issued by the authority specified in the first column of the Schedule; or
 - (b) has received the permission of an authorised officer on duty at those premises to enter those premises.

THE SCHEDULE

First column

The Authority

Director,
Water Supply (Network)
Department,
Public Utilities Board

Second column

Protected Place

(1) Sentosa Service Reservoir

All that area comprised in part of State Land Lot 02869V Pt in Mukim No. 34 occupied by "Sentosa Service Reservoir" containing an area of about 2,512 square metres and bounded approximately as follows:

Commencing at a point 26048.013 metres North and 27989.986 metres East of the Singapore Land Authority SVY 21 Datum, the boundaries run along successive lines of coordinates approximately as follows:

Northing	Easting
26048.013	27989.986
26018.781	27961.902
25992.828	27989.675
25990.615	27995.988
25976.349	28011.502
25982.038	28016.967
28981.985	28021.036
25995.735	28034.859
26009.498	28020.648
26014.284	28025.254

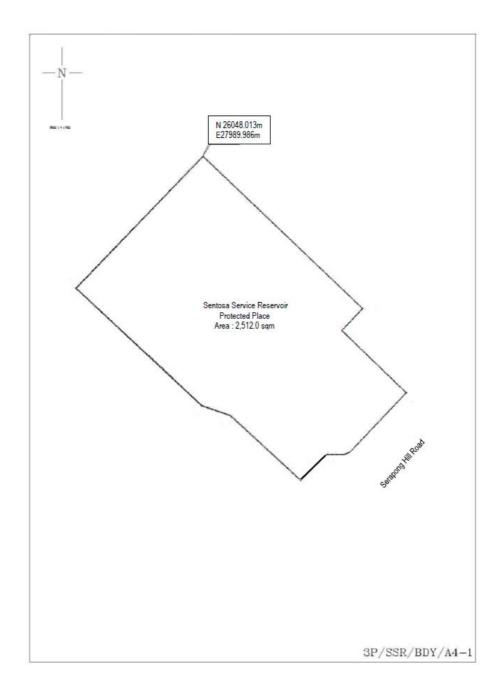
to the point of commencement.

The boundaries of "Sentosa Service Reservoir" are more particularly delineated in the Survey Plan Ref. No. 3P/SSR/BDY/A4-1 set out below.

First column

Second column

The Authority



First column

Second column

The Authority

Protected Place

Director, Water Supply (Network) Department, Public Utilities Board

(2) Sentosa Booster Station

All that area comprised in part of State Land Lot 02846N Pt in Mukim No. 34 occupied by "Sentosa Booster Station" containing an area of about 3,035.8 square metres and bounded approximately as follows:

Commencing at a point 25502.145 metres North and 28140.580 metres East of the Singapore Land Authority SVY 21 Datum, the boundaries run along successive lines of coordinates approximately as follows:

Northing	Easting
25502.145	28140.580
25468.282	28131.441
25463.948	28135.298
25462.830	28136.438
25462.207	28137.908
25453.978	28168.253
25452.408	28168.087
25447.401	28185.340
25453.628	28187.093
25449.997	28202.952
25458.810	28210.598
25461.613	28210.827
25465.911	28211.912
25470.277	28209.773
25475.153	28207.857
25481.787	25205.636
25487.383	28203.957

First column	Second	column	
The Authority	Protecto	Protected Place	
	25490.411	28203.498	
	25482.735	28196.824	
	25496.519	28191.741	
	25497.325	28184.182	
	25492.418	28178.149	
	25501 785	28143 570	

to the point of commencement.

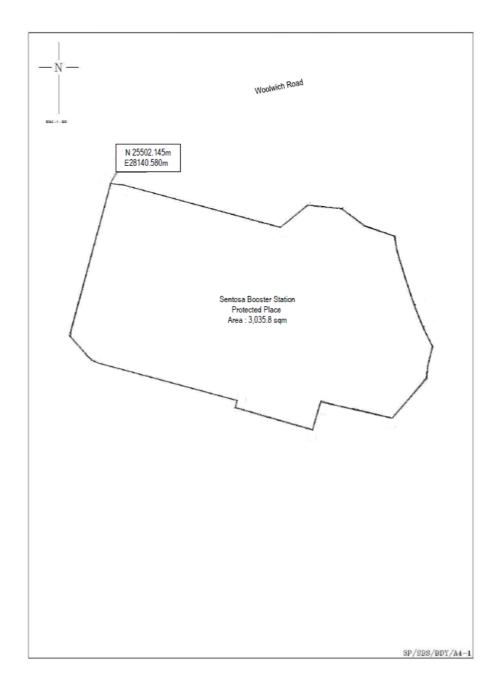
The boundaries of "Sentosa Booster Station" are more particularly delineated in the Survey Plan Ref. No. 3P/SBS/BDY/A4-1 set out below.

THE SCHEDULE — continued

First column

Second column

The Authority



First column

The Authority

Director, Water Supply (Network) Department, Public Utilities Board Second column

Protected Place

(3) Tampines NEWater Service Reservoir

All that area comprised in part of State Land Lot 02371N in Mukim No. 29 occupied by "Tampines NEWater Service Reservoir" containing an area of about 17,331.3 square metres and bounded approximately as follows:

Commencing at a point 39081.739 metres North and 38312.257 metres East of the Singapore Land Authority SVY 21 Datum, the boundaries run along successive lines of coordinates approximately as follows:

Northing	Easting
39081.739	38312.257
38978.900	38268.015
38944.509	38263.237
38928.401	38246.378
38908.362	38237.380
38904.477	38242.044
38896.871	38252.641
38893.308	38257.829
38870.908	38285.741
38869.000	38289.930
38866.156	38296.900
38863.337	38304.876
38861.020	38316.689
38860.119	38323.317
38862.720	38322.245
38866.014	38321.333
38870.124	38321.283

First column	Second	column
The Authority	Protected Place	
	38872.002	38321.564
	38884.901	38325.536
	38911.642	38335.145
	39058.769	38387.799

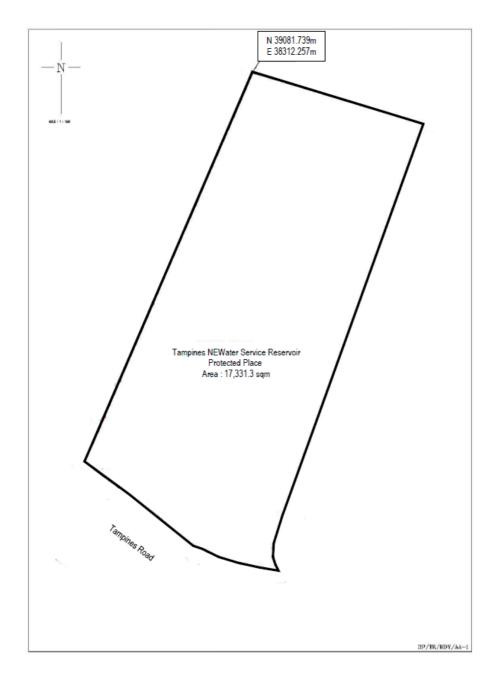
to the point of commencement.

The boundaries of "Tampines NEWater Service Reservoir" are more particularly delineated in the Survey Plan Ref. No. 3P/TR/BDY/A4-1 set out below.

First column

Second column

The Authority



First column

The Authority

Director, Water Supply (Network) Department, Public Utilities Board Second column

Protected Place

(4) Mandai Hill NEWater Service Reservoir

All that area comprised in part of State Land Lots 06127M Pt and 05754V Pt in Mukim No. 13 occupied by "Mandai Hill NEWater Service Reservoir" containing an area of about 16,956.5 square metres and bounded approximately as follows:

Commencing at a point 43968.995 metres North and 22557.980 metres East of the Singapore Land Authority SVY 21 Datum, the boundaries run along successive lines of coordinates approximately as follows:

Northing	Easting
43968.995	22557.980
43976.493	22559.225
43987.755	22561.040
44045.592	22570.428
44047.015	22570.682
44049.425	22571.323
44053.379	22572.657
44056.740	22574.163
44060.213	22576.022
44063.582	22578.168
44066.763	22580.581
44068.480	22582.046
44070.236	22583.709
44072.430	22586.080
44075.095	22589.239
44116.177	22638.705
44110.985	22643.035

THE SCHEDULE — continued

First column	Second	column	
The Authority	Protecto	Protected Place	
	44121.130	22655.413	
	44126.425	22651.002	
	44134.373	22660.592	
	44025.164	22751.316	
	44030.413	22741.610	
	43992.819	22671.916	
	43981.150	22669.446	
	43994.542	22605.083	
	43973.344	22601.610	
	43975.184	22590.441	
	43971.403	22589.907	
	43973.449	22576.303	
	43966.489	22575.175	

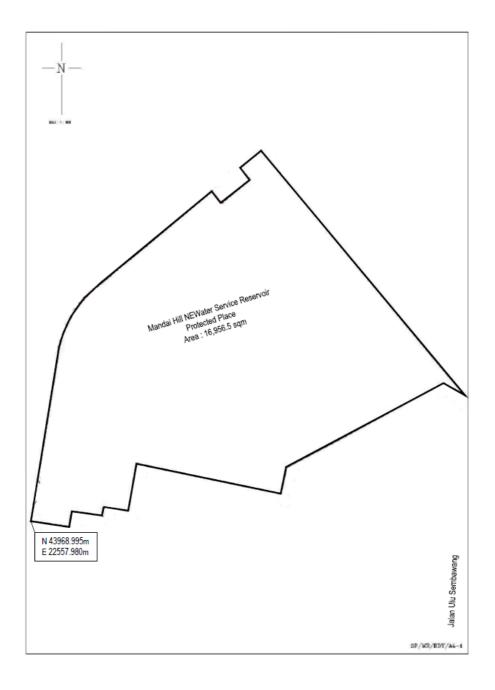
to the point of commencement.

The boundaries of "Mandai Hill NEWater Service Reservoir" are more particularly delineated in the Survey Plan Ref. No. 3P/MR/BDY/A4-1 set out below.

First column

Second column

The Authority



First column

The Authority

Director, Water Supply (Network) Department, Public Utilities Board Second column

Protected Place

(5) Woodlands NEWater Service Reservoir

All that area comprised in part of State Land Lot 1952V Pt in Mukim No. 13 occupied by "Woodlands NEWater Service Reservoir" containing an area of about 14,455.3 square metres and bounded approximately as follows:

Commencing at a point 45910.917 metres North and 20985.540 metres East of the Singapore Land Authority SVY 21 Datum, the boundaries run along successive lines of coordinates approximately as follows:

Northing	Easting
45910.917	20985.540
45933.276	21069.743
45935.064	21079.407
45916.544	21083.386
45917.915	21090.168
45924.685	21089.232
45928.312	21117.422
45855.575	21119.068
45857.132	21148.874
45808.878	21149.941
45706.994	21151.915
45705.056	21060.032
45785.241	20996.775
45814.438	20995.571
45799.980	20957.332
45869.276	20955.972
48570.646	20963.113

First column	Second	column
The Authority	Protected Place	
	45881.817	20966.208
	45906.209	20959.497
	45855.797	21119.063
	45854.777	21101.872
	45840.063	21062.816

to the point of commencement.

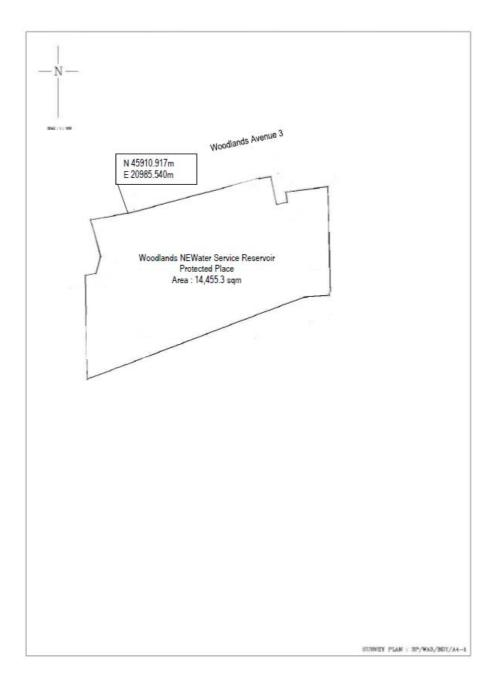
The boundaries of "Woodlands NEWater Service Reservoir" are more particularly delineated in the Survey Plan Ref. No. 3P/WAS/BDY/A4-1 set out below.

15

First column

Second column

The Authority



First column

The Authority

Director, Water Supply (Network) Department, Public Utilities Board Second column

Protected Place

(6) Kent Ridge NEWater Service Reservoir

All that area comprised in part of State Land Lot 01097T Pt in Mukim No. 3 occupied by "Kent Ridge NEWater Service Reservoir" containing an area of about 11,965.3 square metres and bounded approximately as follows:

Commencing at a point 30259.265 metres North and 22440.275 metres East of the Singapore Land Authority SVY 21 Datum, the boundaries run along successive lines of coordinates approximately as follows:

Northing	Easting
30259.265	22440.275
30252.243	22434.475
30246.000	22429.198
30219.829	22407.038
30223.243	22403.136
30220.648	22400.806
30223.686	22397.396
30227.213	22383.990
30243.074	22366.506
30248.923	22362.405
30258.424	22352.440
30273.139	22335.776
30289.353	22315.318
30300.458	22300.499
30312.970	22283.447
30320.479	22272.000
30323.753	22271.418

THE SCHEDULE — continued

17

First column	Second	column	
The Authority	Protecte	Protected Place	
	30341.408	22271.719	
	30344.459	22268.140	
	30367.817	22258.771	
	30391.559	22288.104	
	30366.883	22338.875	
	30352.412	22328.626	
	30322.006	22364.577	
	30287.586	22405.970	

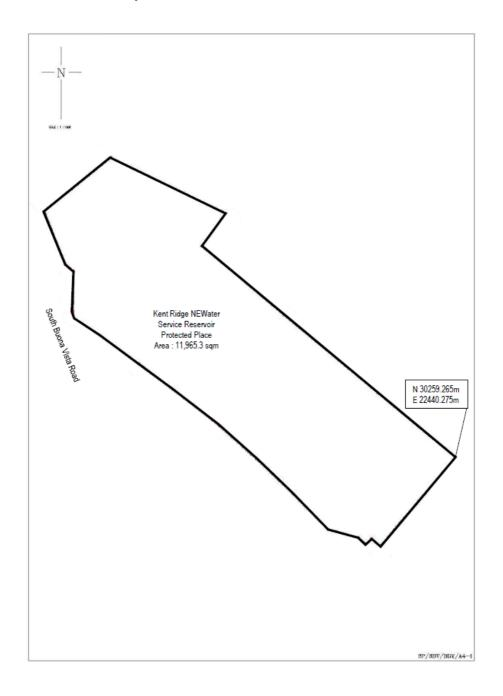
to the point of commencement.

The boundaries of "Kent Ridge NEWater Service Reservoir" are more particularly delineated in the Survey Plan Ref. No. 3P/SBV/BDY/A4-1 set out below.

First column

Second column

The Authority



First column

Second column

The Authority

Protected Place

Director,
Water Supply (Network)
Department,
Public Utilities Board

(7) Jurong Island Industrial Water Service Reservoir

All that area comprised in part of State Land Lot 2389P Pt in Mukim No. 34 occupied by "Jurong Island Industrial Water Service Reservoir" containing an area of about 7,817.7 square metres and bounded approximately as follows:

Commencing at a point 29058.249 metres North and 15283.650 metres East of the Singapore Land Authority SVY 21 Datum, the boundaries run along successive lines of coordinates approximately as follows:

Northing	Easting
29058.249	15283.650
29051.000	15291.163
29028.015	15314.948
29024.786	15313.163
29006.996	15303.333
28993.664	15297.026
28976.676	15288.282
28965.614	15282.675
28941.124	15265.291
28916.101	15248.771
28892.584	15232.012
28889.555	15228.671
28882.158	15220.511
28880.025	15217.733
28911.968	15184.650
28918.542	15192.111

THE SCHEDULE — continued

First column	Second column	
The Authority	Protected Place	
	28916.807	15194.466
	28921.215	15199.514
	28931.803	15207.194
	28935.266	15209.462
	28944.825	15215.777
	28957.532	15224.254
	28969.061	15232.006
	28980.486	15240.089
	28988.152	15245.534
	28991.026	15247.048
	28990.600	15348.206
	28995.591	15250.729
	28996.155	15249.742
	29006.888	15255.170
	29010.416	15257.164
	29017.936	15260.906
	29030.211	15267.116
	29033.193	15263.905
	29038.838	15269.337
	29042.817	15265.369
	29049.395	15271.752
	29047.792	15273.548
	29051.834	15278.578

to the point of commencement.

The boundaries of "Jurong Island Industrial Water Service Reservoir" are more particularly delineated in the Survey Plan

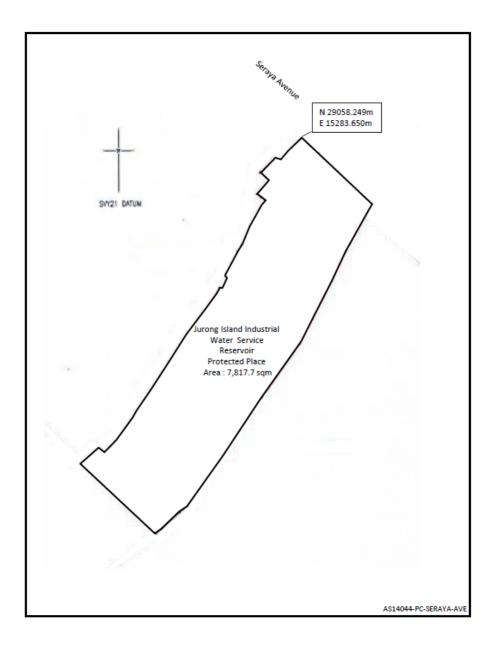
First column

Second column

The Authority

Protected Place

Ref. No. AS14044-PC-SERAYA-AVE set out below.



Made on 2 February 2016.

LEO YIP

Permanent Secretary, Ministry of Home Affairs, Singapore.

[MHA (PS) 12/2/02 TF 4; CP/C/198/39/1 V29; AG/LEGIS/SL/256/2015/1 Vol. 2]